### 7.0 References

### 7.1 Executive Summary

USACE. See U.S. Army Corps of Engineers.

U.S. Army Corps of Engineers (USACE). Sacramento and San Joaquin River Basins, California Post-Flood Assessment. 1997.

### 7.2 Chapter 1.0, "Introduction"

CALFED. See CALFED Bay-Delta Program.

- CALFED Bay-Delta Program. 2000. Final Environmental Impact Statement/Environmental Impact Report. Sacramento, California. July.
- ——. 2008. Levee System Integrity Program Plan Year 9. Sacramento, California. May.

USACE. See U.S. Army Corps of Engineers.

- USACE and DWR. *See* U.S. Army Corps of Engineers and California Department of Water Resources.
- U.S. Army Corps of Engineers (USACE). 2008. Final Economic Reevaluation Report American River Watershed Project, Folsom Dam Modification and Folsom Dam Raise Projects.
- 2010. Engineering Technical Letter 1110-2-571, Guidelines for Landscape Planting and Vegetation Management at Levees, Floodwalls, Embankment Dams, and Appurtenant Structures. Washington, D.C. April.
- U.S. Army Corps of Engineers and California Department of Water Resources (USACE and DWR). 2002. Sacramento and San Joaquin River Basins Comprehensive Study. Technical Studies Documentation.

### 7.3 Chapter 2.0, "Program Description"

California Department of Water Resources (DWR). 2009. California Water Plan Update 2009.

 2010. Implementing California Flood Legislation into Local Land Use Planning: A Handbook for Local Communities. Floodplain Management Branch. Sacramento, California. October.

——. 2011. Draft Flood Control System Status Report.

California Levees Roundtable. 2009. California's Central Valley Flood System Improvement Framework. Sacramento, California. February.

DWR. See California Department of Water Resources.

Federal Emergency Management Agency (FEMA). 2011. Floodproofing definition. Available at <a href="http://www.fema.gov/plan/prevent/floodplain/nfipkeywords/floodproofing.shtm">http://www.fema.gov/plan/prevent/floodplain/nfipkeywords/floodproofing.shtm</a>. Accessed December 12, 2011.

FEMA. See Federal Emergency Management Agency.

USACE. See U.S. Army Corps of Engineers.

U.S. Army Corps of Engineers (USACE). 2010. Literature Review – Vegetation on Levees. ERDC SR-10-2. Washington, D.C. December.

Williams, P. B., E. Andrews, J. J. Opperman, S. Bozkurt, and P. B. Moyle. 2009. Quantifying Activated Floodplains on a Lowland Regulated River: Its Application to Floodplain Restoration in the Sacramento Valley. San Francisco Estuary & Watershed Science, September 2009.

# 7.4 Chapter 3.0, "Environmental Setting, Impacts, and Mitigation Measures"

# 7.4.1 Section 3.1, "Approach to the Environmental Analysis"

No references cited in this section.

7-2 July 2012

#### 7.4.2 Section 3.2, "Aesthetics"

- California Coastal Commission. 2010. California Coastal Resource Guide: California's Coastal Mountains. Available at <a href="http://ceres.ca.gov/ceres/calweb/coastal/mountains.html">http://ceres.ca.gov/ceres/calweb/coastal/mountains.html</a>. Accessed September 2, 2010.
- California Department of Transportation (Caltrans). 2009. Transportation data for the State of California. Delivered to AECOM on data CD by Marill Jacobson of the California Department of Water Resources on August 10, 2010.
- ———. 2010. Officially Designated Scenic Highways: Caltrans Landscape Architecture Program. May. Available at <a href="http://www.dot.ca.gov/hq/LandArch/scenic/schwy.htm">http://www.dot.ca.gov/hq/LandArch/scenic/schwy.htm</a>. Accessed August 19, 2010.
- ——. 2012. Scenic Highway Guidelines.
- California Department of Water Resources (DWR). 2010a. Suisun Marsh Photos. Available at <a href="http://www.iep.ca.gov/suisun/photos/marshviews.html">http://www.iep.ca.gov/suisun/photos/marshviews.html</a>. Accessed September 9, 2010.
- ———. 2010b. Suisun Marsh Facts. Available at <a href="http://www.iep.ca.gov/suisun/facts/index.html">http://www.iep.ca.gov/suisun/facts/index.html</a>. Accessed September 2, 2010.
- Caltrans. See California Department of Transportation.
- Delta Stewardship Council. 2010 (November). Delta as a Place: Land Use White Paper. Prepared for consideration by the Delta Stewardship Council.
- DWR. See California Department of Water Resources.
- Federal Highway Administration (FHWA). 1988. Visual Impact Assessment for Highway Projects. FHWA-HI-88-504. Washington, D.C.
- ———. 2010. The National Scenic Byways Program. Available at <a href="http://www.byways.org/learn/program.html">http://www.byways.org/learn/program.html</a>. Accessed September 1, 2010.

FHWA. See Federal Highway Administration.

### 2012 Central Valley Flood Protection Plan Consolidated Final Program Environmental Impact Report

- U.S. Army Corps of Engineers (USACE). 2009. Engineering Technical Letter No. 1110-2-571. Guidelines for Landscape Planting and Vegetation Management at Levees, Floodwalls, Embankment Dams, and Appurtenant Structures. Available at <a href="mailto:</a><a href="mailto:</a> <a href="ma
- USACE and The Reclamation Board. *See* U.S. Army Corps of Engineers and The Reclamation Board.
- U.S. Army Corps of Engineers and The Reclamation Board (USACE and The Reclamation Board). 2002. Sacramento and San Joaquin River Basins California Comprehensive Study, Interim Report. Sacramento, California. December 20.
- USDA. See U.S. Department of Agriculture.
- U.S. Department of Agriculture (USDA). 1997. Ecological Subregions of California: Section and Subsection Descriptions. Book number R5-EM-TP-005. Section M261F Sierra Nevada Foothills; Section M262A Central California Coast Ranges, M261Cb and M261c of the Northern Interior Coast Ranges. Pacific Southwest Region. San Francisco, California. September. Available at <a href="http://www.fs.fed.us/r5/projects/ecoregions/title\_page.htm">http://www.fs.fed.us/r5/projects/ecoregions/toc.htm</a>. Accessed September 2, 2010.
- ———. 2009. GIS data of the National Wild and Scenic Rivers System for the continental United States. Available at <a href="http://www.rivers.gov/maps.html">http://www.rivers.gov/maps.html</a>. Accessed October 14, 2010.
- USGS. See U.S. Geological Survey.
- U.S. Geological Survey. 2011. GIS data from the National Hydrography Dataset (NHD) used to create the State Wild and Scenic River dataset. Available at <ftp://nhdftp.usgs.gov/StateExtracts/High/FileGDB/>. Accessed on February 14, 2011.

7-4 July 2012

#### 7.4.3 Section 3.3, "Agriculture and Forestry Resources"

- Begg, E. L., G. L. Huntington, and W. E. Wildman. 1998 Evaluation and Modification of Soils. Pages 39–53 in D. E. Ramos (ed.), Walnut Production Manual. Publication 3373. Division of Agricultural and Natural Resources, University of California, Oakland, California.
- CAL FIRE. See California Department of Forestry and Fire Protection.
- California Department of Conservation (DOC). 2007. Overview of California Farmland Conservancy Program and Agricultural Conservation Easements. Sacramento, California. Available at <a href="http://www.conservation.ca.gov/dlrp/cfcp/overview/Pages/Index.aspx">http://www.conservation.ca.gov/dlrp/cfcp/overview/Pages/Index.aspx</a>>. Accessed February 5, 2009.
- 2008. Important Farmland by County as Mapped by the California Department of Conservation, Farmland Mapping and Monitoring Program (FMMP). Sacramento, California.
- ———. 2009. Williamson Act Program Lands by County as Mapped by the California Department of Conservation, Farmland Mapping and Monitoring Program (FMMP). Sacramento, California.
- ———. 2010. The California Conservation (Williamson) Act 2010 Status Report. November.
- ———. 2011. California Farmland Conversion Report 2006–2008. December.
- California Department of Fish and Game (DFG). 2010. California Wildlife Habitat Relationships System. Operated and maintained by the Biogeographic Data Branch in cooperation with the California Interagency Wildlife Task Group.
- California Department of Food and Agriculture (DFA). 2010. California Agricultural Resource Directory 2010–2011. Sacramento, California.
- California Department of Forestry and Fire Protection (CAL FIRE). 2003. Multisource Land Cover Data (v02\_1 and v02\_2). Fire and Resource Assessment Program (FRAP). Available at <a href="http://frap.cdf.ca.gov/data/frapgisdata/select.asp">http://frap.cdf.ca.gov/data/frapgisdata/select.asp</a>. Accessed August 11, 2010.

## 2012 Central Valley Flood Protection Plan Consolidated Final Program Environmental Impact Report

- ———. 2008. Timberland Conversion—Issue Paper. August 29. Available at <a href="http://www.bof.fire.ca.gov/board\_committees/">http://www.bof.fire.ca.gov/board\_committees/</a> policy\_committee/current\_projects/current\_projects/p1.0conversion .pdf>. Accessed October 3, 2010.
- ———. 2010. California's Forests and Rangelands: 2010 Assessment. June. Available at <a href="http://frap.fire.ca.gov/assessment2010.html">http://frap.fire.ca.gov/assessment2010.html</a>. Accessed October 18, 2010.
- California Department of Water Resources (DWR). 2009. California Water Plan Update 2009. Sacramento, California. CDFA. *See* California Department of Food and Agriculture.
- DFA. See California Department of Food and Agriculture.
- DFG. See California Department of Fish and Game.
- DOC. See California Department of Conservation.
- DWR. See California Department of Water Resources.
- EDAW. 2006. Colusa Subreach Planning Pest and Regulatory Effect Study. Final Design Study. Sacramento, California.
- Sokolow, A. D., S. V. Hammond, M. Norton, and E. E. Schmidt. 2010. California Communities Deal with Conflict and Adjustment at the Urban-Agricultural Edge. University of California Agriculture. Richmond, California.
- USDA. See U.S. Department of Agriculture.
- U.S. Department of Agriculture (USDA). 2009. 2008 California County Agricultural Commissioner's Data. National Agricultural Statistics Service, California Field Office, cooperating with the California Department of Food and Agriculture. Sacramento, California. October.
- ———. 2010. Summary of California County Agricultural Commissioner's Reports 2008–2009. National Agricultural Statistics Service, California Field Office, cooperating with the California Department of Food and Agriculture. Sacramento, California. December.

7-6 July 2012

#### 7.4.4 Section 3.4, "Air Quality"

- Amador County. 2009. Pine Acres North Draft Environmental Impact Report. Jackson, California. Prepared by Raney Planning & Management. November.
- BAAQMD. See Bay Area Air Quality Management District.
- Bay Area Air Quality Management District (BAAQMD). 2010. California Environmental Quality Act Air Quality Guidelines. San Francisco, California. June.
- California Air Resources Board (CARB). 2004. Air Basin data adapted by AECOM. Available at <a href="http://www.arb.ca.gov/qaweb/mapdemo/map\_module.php">http://www.arb.ca.gov/qaweb/mapdemo/map\_module.php</a>. Accessed August 2011. -. 2005. Air Quality and Land Use Handbook: A Community Health Perspective. Sacramento, California. -. 2006. GIS data for California State and Federal Air Quality Standards Attainment. Available at <a href="http://www.dot.ca.gov/hq/tsip/gis/datalibrary/gisdatalibrary.html">http://www.dot.ca.gov/hq/tsip/gis/datalibrary/gisdatalibrary.html</a>>. Accessed August 10, 2010. -. 2008. 2009 Almanac Emission Projection Data. Available at <a href="http://www.arb.ca.gov/app/emsinv/emssumcat.php">http://www.arb.ca.gov/app/emsinv/emssumcat.php</a>. Accessed
- August 12, 2010.
- -. 2009a. iADAM Air Quality Data Statistics. Available at <www.arb.ca.gov/adam/welcome.html>. Accessed August and September 2010.
- ——. 2009b. The 2009 California Almanac of Emissions and Air Ouality. Sacramento, California.
- —. 2010. Ambient Air Quality Standards. Sacramento, California. August.
- -. 2011a. 2007 State Strategy for California's State Implementation Plan (SIP) for Federal PM2.5 and 8-Hour Ozone Standards. Available at
  - <a href="http://www.arb.ca.gov/planning/sip/2007sip/2007sip.htm">http://www.arb.ca.gov/planning/sip/2007sip/2007sip.htm</a>. Last Updated October 5, 2011. Accessed February 29, 2012.

- ———. 2011c. EMFAC2007 Model for California Statewide Emissions.
- ———. 2011b. Proposed 8-Hour Ozone State Implementation Plan Revisions and Technical Revisions to the PM2.5 State Implementation Plan Transportation Conformity Budgets for the South Coast and San Joaquin Valley Air Basins. (June 20).
- California Geological Survey. 2000. A General Location Guide for Ultramafic Rocks in California—Areas More Likely to Contain Naturally Occurring Asbestos. Available at <ftp://ftp.consrv.ca.gov/pub/dmg/pubs/ofr/ofr\_2000-019.pdf>. August.
- Caltrans. See California Department of Transportation.
- CARB. See California Air Resources Board.
- Carle, D. 2006. Introduction to Air in California. University of California Press. Berkeley, California.
- CGS. See California Geological Survey.
- Churchill, R. K., and R. L. Hill. 2000. A General Location Guide for Ultramafic Rocks in California—Areas More Likely to Contain Naturally Occurring Asbestos. California Division of Mines and Geology Open-File Report 2000-19. Available at <ftp://ftp.consrv.ca.gov/pub/dmg/pubs/ofr/ofr\_2000-019.pdf>. Accessed September 20, 2010.
- Clinkenbeard, J., R. Churchill, and K. Lee. 2002. Guidelines for Geologic Investigations of Naturally Occurring Asbestos in California. Special Publication 124. Available at <a href="http://www.consrv.ca.gov/cgs/minerals/hazardous\_minerals/asbestos/Asbestos\_Guidelines\_SP124.pdf">http://www.consrv.ca.gov/cgs/minerals/hazardous\_minerals/asbestos/Asbestos\_Guidelines\_SP124.pdf</a>>. Accessed September 20, 2010.
- Corbett, J. J. N.d. A Waterborne Commerce Inventory Integrating
  Economic, Transportation, and Emissions Data. University of
  Delaware, Newark, Delaware. Available at
  <a href="http://www.epa.gov/ttnchie1/conference/ei10/mobile/corbett.pdf">http://www.epa.gov/ttnchie1/conference/ei10/mobile/corbett.pdf</a>>.
  Accessed February 2012.
- EPA. See U.S. Environmental Protection Agency.
- Godish, T. 2004. Air Quality. Lewis Publishers, Inc. Boca Raton, Florida.

7-8 July 2012

- Higgins, C. T., and J. P. Clinkenbeard. 2006. Relative Likelihood for the Presence of Naturally Occurring Asbestos in Eastern Sacramento County, California. California Geological Survey. Sacramento, California.
- LADWP. See Los Angeles Department of Water and Power.
- Lake County. 2010. Bottle Rock Power Steam Project Draft Environmental Impact Report/Environmental Assessment. Lakeport, California. Prepared by AECOM. September.
- Los Angeles Department of Water and Power (LADWP). 2009. Owens Lake Revised Moat and Row Dust Control Measures, Supplemental Environmental Impact Report. Los Angeles, California. June.
- National Oceanic and Atmospheric Administration (NOAA). 2004.

  Monthly Station Climate Summaries, 1971–2000: California.

  Climatography of the United States, No. 20. National Climate Data Center. Asheville, North Carolina.
- NOAA. See National Oceanic and Atmospheric Administration.
- Sacramento Metropolitan Air Quality Management District (SMAQMD). 2009. Guide to Air Quality Assessment in Sacramento County. July. Sacramento, California.
- San Joaquin Valley Air Pollution Control District (SJVAPCD). 2002.

  Guide for Assessing and Mitigating Air Quality Impacts (Revised).

  Includes Technical Document: Information for Preparing Air

  Quality Sections in EIRs. Prepared by the Mobile Source/CEQA

  Section of the SJVAPCD Planning Division. Fresno, California.

  January 10, 2002 revision; adopted August 20, 1998.
- SJVAPCD. See San Joaquin Valley Air Pollution Control District.
- SMAQMD. See Sacramento Metropolitan Air Quality Management District.
- Solano County. 2008. 2008 Draft General Plan Environmental Impact Report. Fairfield, California. Prepared by EDAW, Sacramento, California. April 18.
- Three Rivers Levee Improvement Authority (TRLIA). 2006. Feather River Levee Repair Project Draft Environmental Impact Report. Marysville, California. Prepared by EDAW, Sacramento, California. August.

- TRLIA. See Three Rivers Levee Improvement Authority.
- USACE. See U.S. Army Corps of Engineers.
- USACE and RD 17. *See* U.S. Army Corps of Engineers and Reclamation District No. 17.
- U.S. Army Corps of Engineers (USACE). 2008. Final Environmental Impact Statement, 404 Permission and 404 Permit to Three Rivers Levee Improvement Authority for the Feather River Levee Repair Project, California, Segment 2. Sacramento District, Sacramento, California. With technical assistance provided by EDAW, Sacramento, California. October.
- U.S. Army Corps of Engineers and Reclamation District No. 17. 2011.

  Draft Environmental Impact Statement/Environmental Impact
  Report Phase 3—RD 17 100-Year Seepage Area Project.
  Sacramento District, Sacramento, California. Prepared by AECOM,
  Sacramento, California. September.
- U.S. Environmental Protection Agency (EPA). 2009. AirData reports. Available at <www.epa.gov/air/data/geosel.html>. Accessed August 2010.
- ———. 2010. What Are the Six Common Air Pollutants? Available at <a href="http://www.epa.gov/air/nitrogenoxides/">http://www.epa.gov/air/nitrogenoxides/</a>. Accessed September 20, 2010.

### 7.4.5 Section 3.5, "Biological Resources—Aquatic"

- Aasen, K.D., and F.D. Henry, Jr. 1980. Spawning Behavior and Requirements of Alabama Spotted Bass, *Micropterus punctulatus henshalli*, in Lake Perris, Riverside County, California. California Department of Fish and Game 67(1):119–125.
- Baxter, R., W. Harrell, and L. Grimaldo. 1996. 1995 Splittail Spawning Investigations. Interagency Ecological Program for the Sacramento–San Joaquin Estuary Newsletter 9(4):27–31.
- Baxter, R., R. Breuer, L. Brown, L. Conrad, B. Herbold, P. Hrodey, A. Mueller-Solger, T. Sommer, and K. Souza. 2010. 2010 Pelagic Orgnaism Decline Work Plan and Synthesis of Results. Interagency Ecological Program for the San Francisco Estuary. December.

7-10 July 2012

- Beamesderfer, R.C.P., and M.A.H. Webb. 2002. Green Sturgeon Status Review Information. S.P. Cramer and Associates. Gresham, Oregon.
- Beamish, R.J. 1980. Adult Biology of the River Lamprey (*Lampetra ayresi*) and the Pacific Lamprey (*Lampetra tridentata*) from the Pacific Coast of Canada. Canadian Journal of Fisheries and Aquatic Science 37:1906–1923.
- Bennett, W.A. 2005. Critical Assessment of the Delta Smelt Population in the San Francisco Estuary, California. San Francisco Estuary & Watershed Science 3(2). September. Available at <a href="http://repositories.cdlib.org/jmie/sfews/vol3/iss2/art1">http://repositories.cdlib.org/jmie/sfews/vol3/iss2/art1</a>.
- California Department of Transportation (Caltrans). 2001 San Francisco Oakland Bay Bridge East Span Seismic Safety Project, Pile Installation Demonstration Project Fisheries Impact Assessment. PIDP EA 012081.
- California Department of Water Resources (DWR). 2006. Settlement Agreement for Licensing of the Oroville Facilities, FERC Project No. 2100. Sacramento, California. March.
- 2007. Calaveras River Fish Migration Barriers Assessment Report.
   Prepared through the Fish Passage Improvement Program. Division of Planning and Local Assistance. Sacramento, California.
   September.
- Caltrans. See California Department of Transportation.
- Cramer, S.P., and D.B. Demko. 1997. The Status of Late-Fall and Spring Chinook Salmon in the Sacramento River Basin Regarding the Endangered Species Act. Submitted to the National Marine Fisheries Service on behalf of the Association of California Water Agencies and California Urban Water Agencies.
- DWR. See California Department of Water Resources.
- Environmental Protection Information Center (EPIC), Center for Biological Diversity, and WaterKeepers Northern California. 2001. Petition to List the North American Green Sturgeon (*Acipenser medirostris*) as an Endangered or Threatened Species under the Endangered Species Act. Garberville, Berkeley, and San Francisco, California. June.
- EPA. See U.S. Environmental Protection Agency.

- EPIC et al. *See* Environmental Protection Information Center, Center for Biological Diversity, and WaterKeepers Northern California.
- Feyrer, F., M.L. Nobriga, and T.R. Sommer. 2007. Multidecadal Trends for Three Declining Fish Species: Habitat Patterns and Mechanisms in the San Francisco Estuary, California, USA. Canadian Journal of Fisheries and Aquatic Sciences 64:723–734.
- Fishery Foundation of California. 2004. Lower Calaveras River Chinook Salmon and Steelhead Trout Limiting Factors Analysis. First Year Report (Revised). Elk Grove, California. Prepared by Stillwater Sciences. Berkeley, California.
- Fris, M.B. and R.W. DeHaven. 1993. A community-based Habitat Suitability Index model for Shaded Riverine Aquatic Cover, Selected Reaches of the Sacramento River system (draft). U.S. Fish and Wildlife Service, Sacramento Field Office, California.
- Hallock, R.J., and F.W. Fisher. 1985. Status of the Winter-Run Chinook Salmon (*Oncorhynchus tshawytscha*) in the Sacramento River. Anadromous Fisheries Branch Office Report. California Department of Fish and Game. Sacramento, California.
- Hastings, M.C., and A.N. Popper. 2005. Effects of Sound on Fish.

  California Department of Transportation Con-tract 43A0139, Task

  Order 1. Available at

  <a href="http://www.dot.ca.gov/hq/env/bio/files/Effects\_of\_Sound\_on\_Fish23Aug05.pdf">http://www.dot.ca.gov/hq/env/bio/files/Effects\_of\_Sound\_on\_Fish23Aug05.pdf</a>.
- Hill, K.A., and J.D. Webber. 1999. Butte Creek Spring-Run Chinook Salmon, *Oncorhynchus tshawytscha*, Juvenile Outmigration and Life History, 1995–1998. California Department of Fish and Game Inland Fisheries Administrative Report 99-5.
- Jones & Stokes Associates. 1993 (May 27). Sutter Bypass Fisheries
  Technical Memorandum II: Potential Entrapment of Juvenile
  Chinook Salmon in the Proposed Gravel Mining Pond. Sacramento,
  California. Prepared for Teichert Aggregates. Sacramento,
  California.
- Jones & Stokes. 1999. Use of Restored Floodplain Habitat on the American River by Juvenile Chinook salmon and Other Fish Species. Prepared for Sacramento Area Flood Control Agency, Sacramento, California.

7-12 July 2012

- 2001. Change in Potential Stranding Losses of Splittail and Juvenile Chinook Salmon in the Sacramento Bypass, 1999–2001.
   Final Report. June 20, 2001. (J&S FO32.) Sacramento, California.
   Prepared for U.S. Army Corps of Engineers, Sacramento, California.
- Kohler, C.C., R.J. Sheehan, and J.J. Sweatman. 1993. Largemouth Bass Hatching Success and First-Winter Survival in Two Illinois Reservoirs. North American Journal of Fisheries Management 13:125–133.
- Kohlhorst, D.W. 1976. Sturgeon Spawning in the Sacramento River in 1973, as Determined by Distribution of Larvae. California Fish and Game 62:32–40.
- Lower American River Task Force. 2002. Lower American River Corridor Management Plan. January.
- Luzier, C.W., H.A. Schaller, J.K. Brostrom, C. Cook-Tabor, D.H. Goodman, R.D. Nelle, K. Ostrand and B. Streif. 2011. Pacific lamprey (*Entrosphenus tridentatus*) assessment and template for conservation measures. U.S. Fish and Wildlife Service, Portland, Oregon. 282 pp.
- Moyle, P.B. (ed.). 2002. Inland Fishes of California. University of California Press. Berkeley, California.
- Moyle, P.B., P.J. Foley, and R.M. Yoshiyama. 1992. Status of Green Sturgeon, *Acipenser medirostris*, in California. Final report submitted to National Marine Fisheries Service. University of California, Davis.
- Moyle, P.B., R.M. Yoshiyama, J.E. Williams, and E.D. Wikramanayake. 1995. Fish Species of Special Concern in California. Second edition. California Department of Fish and Game. Sacramento, California.
- National Invasive Species Council (NISC). 2008. 2008–2012 National Invasive Species Management Plan. U.S. Department of the Interior. Washington, D.C.
- National Marine Fisheries Service (NMFS). 2005. Green Sturgeon (*Acipenser medirostris*) Status Review Update. Prepared by Biological Review Team, Santa Cruz Laboratory, Southwest Fisheries Science Center. Santa Cruz, California.

### 2012 Central Valley Flood Protection Plan Consolidated Final Program Environmental Impact Report

- ———. 2009a. Public Draft Recovery Plan for the Evolutionarily Significant Units of Sacramento River Winter-Run Chinook Salmon and Central Valley Spring-Run Chinook Salmon and the Distinct Population Segment of Central Valley Steelhead. Sacramento, California.
- 2009b. Final Biological Opinion and Conference Opinion On The Long-Term Central Valley Project and State Water Project Operations Criteria and Plan. Endangered Species Act Section 7 Consultation.
- NISC. See National Invasive Species Council.
- NMFS. See National Marine Fisheries Service.
- Radtke, L.D. 1966. Distribution of Smelt, Juvenile Sturgeon, and Starry Flounder in the Sacramento–San Joaquin Delta with Observations on Food of Sturgeon. In J.L. Turner and D.W. Kelly (eds.), Ecological Studies of the Sacramento–San Joaquin Estuary. Part II, Fishes of the Delta. California Department of Fish and Game Fish Bulletin 136:115–129.
- Raleigh, R.F., T. Hickman, R.C. Soloman, and P.C. Nelson. 1984. Habitat Suitability Information: Rainbow Trout. (Biological Report 82 [10.60].) U.S. Fish and Wildlife Service, Washington, D.C.
- Sacramento County. 2008. American River Parkway Plan 2008. Municipal Services Agency, Planning and Community Development Department. Sacramento, California.
- Sacramento River Conservation Area Forum (SRCAF). 2003 (September). Sacramento River Conservation Area Forum Handbook. Red Bluff, California. Prepared for the Resources Agency under Senate Bill 1086, authored by Senator Jim Nielsen.
- San Joaquin River Conservancy (SJRC). 2000. San Joaquin River Parkway Master Plan. Fresno, California. July 20.
- SJRC. See San Joaquin River Conservancy.
- Sommer, T.R., R. Baxter, and B. Herbold. 1997. Resilience of Splittail in the Sacramento–San Joaquin Estuary. Transactions of the American Fisheries Society 126:961–976.

7-14 July 2012

- Sommer, T.R, M.L. Nobriega, W.C. Harrell, W. Batham, and W.J. Kimmerer. 2001. Floodplain Rearing of Juvenile Chinook Salmon: Evidence of Enhanced Growth and Survival. Canadian Journal of Fisheries and Aquatic Sciences 58:325–333.
- Sommer, T.R., L. Conrad, G. O'Leary, F. Feyrer, and W.C. Harrell. 2002. Spawning and Rearing of Splittail in a Model Floodplain Wetland. Transactions of the American Fisheries Society 131:966–974.
- Sommer, T.R., W.C. Harrell, M.L. Nobriga, and R. Kurth. 2003.
  Floodplain as Habitat for Native Fish: Lessons from California's Yolo Bypass. Pages 81–87 in P.M. Faber (ed.), California Riparian Systems: Processes and Floodplain Management, Ecology, and Restoration. 2001 Riparian Habitat and Floodplains Conference Proceedings, Riparian Habitat Joint Venture. Sacramento, California.
- Sommer, T.R., W.C. Harrell, Z. Matica, and F. Feyrer. 2007. Habitat Associations and Behavior of Adult and Juvenile Splittail (Cyprinidae: *Pogonichthys macrolepidotus*) in a Managed Floodplain Wetland. Prepared for California Department of Water Resources. Sacramento, California.
- SRCAF. See Sacramento River Conservation Area Forum.
- State Water Resources Control Board (SWRCB). 2008. Corrected Order WR 2008-0014 for the Order Approving Petition for Modification and Petition for Long-Term Transfer of Water to Address Fishery Protection and Water Rights Issue in the Yuba River.
- SWRCB. See State Water Resources Control Board.
- Thorton, K.T., B.L. Kimmel, and F.E. Payne. 1990. Reservoir Limnology: Ecological Perspectives. John Wiley & Sons Inc. New York.
- USACE. See U.S. Army Corps of Engineers.
- U.S. Army Corps of Engineers (USACE). 2009. U.S. Army Corps of Engineers Invasive Species Policy. Washington, D.C.

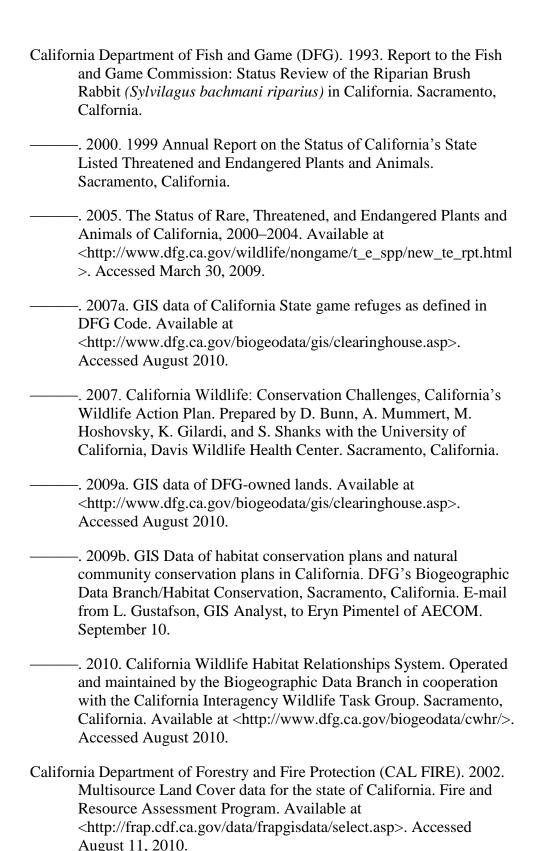
## 2012 Central Valley Flood Protection Plan Consolidated Final Program Environmental Impact Report

- U.S. Environmental Protection Agency (EPA). 2002. National Recommended Water Quality Criteria: 2002. EPA-822-R-02-047. Washington, D.C.U.S. Fish and Wildlife Service (USFWS). 1995a. Working Paper: Habitat Restoration Actions to Double Natural Production of Anadromous Fish in the Central Valley of California. Vol. 1, 2, 3. Prepared by Anadromous Fish and Restoration Core Group. Stockton, California.
- U.S. Fish and Wildlife Service (USFWS). 1995. Working Paper: Habitat Restoration Actions to Double Natural Production of Anadromous Fish in the Central Valley of California.
- ———. 1996. Recovery Plan for the Sacramento–San Joaquin Delta Native Fishes.
- ———. 2008. Formal Endangered Species Consultation on the Proposed Coordinated Operations of the Central Valley Project (CVP) and State Water Project (SWP).
- U.S. Fish and Wildlife Service and National Marine Fisheries Service.
  1998. Endangered Species Act Consultation Handbook. Procedures for Conducting Section 7 Consultations and Conferences. Final Draft. Washington, D.C. March.
- USFWS. See U.S. Fish and Wildlife Service.
- USFWS and NMFS. *See* U.S. Fish and Wildlife Service and National Marine Fisheries Service.
- Wang, J.C.S. 1986. Fishes of the Sacramento–San Joaquin Estuary and Adjacent Waters, California: A Guide to the Early Life Histories. IEP Technical Report No. 9. California Department of Water Resources, California Department of Fish and Game, U.S. Department of the Interior, Bureau of Reclamation, and U.S. Fish and Wildlife Service. Sacramento, California.
- Water Forum. 2004. Draft Policy Document: Lower American River Flow Management Standard. Prepared by Surface Water Resources, Inc. Sacramento, California. February.
- Waters, T.F. 1995. Sediment in Streams—Sources, Biological Effects and Control. American Fisheries Society Monograph 7. Bethesda, Maryland.

7-16 July 2012

#### 7.4.6 Section 3.6, "Biological Resources—Terrestrial"

- Ahlborn, G. 2000. Kit Fox (*Vulpes macrotis*) Life History Account. Update to California Wildlife Habitat Relationships System, as originally published in D.C. Zeiner, W.F. Laudenslayer, Jr., K.E. Mayer, and M. White (eds.), 1988–1990. California's Wildlife. Vols. I–III. California Department of Fish and Game, Sacramento, California. Available at <nrm.dfg.ca.gov/FileHandler.ashx?DocumentVersionID=17799>. Accessed in November 2011.
- Atwater, B.F., and C.W. Hedel. 1976. Distribution of Seed Plants with Respect to Tide Levels and Water Salinity in the Natural Tidal Marshes of the Northern San Francisco Bay Estuary, California. U.S. Geological Survey Open-File Report 76-389. Menlo Park, California.
- Bechard, M. J. 1982. Effect of Vegetative Cover on Foraging Site Selection by Swainson's Hawk. Condor, Vol. 84, pp. 153–159.
- BLM. See U.S. Bureau of Land Management.
- Braendle, R., and R. M. M. Crawford. 1999. Plants as Amphibians. Perspectives in Plant Ecology, Evolution and Systematics, Vol. 2, pp. 56–78.
- Brown, B. T. 1993. Bell's Vireo (*Vireo bellii*). In The Birds of North America Online. Edited by A. Poole. Cornell Lab of Ornithology. Ithaca, New York. Available at <a href="http://bna.birds.cornell.edu/bna/species/035">http://bna.birds.cornell.edu/bna/species/035</a>>. Accessed in November 2011.
- CALFED. See CALFED Bay-Delta Program.
- CALFED Bay-Delta Program (CALFED). 2000a. Ecosystem Restoration Program Plan. Volume I: Ecological Attributes of the San Francisco Bay-Delta Watershed. Sacramento, California.
- ———. 2000b. Ecosystem Restoration Program Plan. Volume II. Ecological Management Zone Visions. Technical appendix to the Final Programmatic Environmental Impact Statement/ Environmental Impact Report for the CALFED Program. July. Sacramento, California.
- CAL FIRE. See California Department of Forestry and Fire Protection.



7-18 July 2012

- California Department of Water Resources (DWR). 2005. California Water Plan Update 2005. Sacramento, California.
- California Gap Analysis Project. 2007. Community Types Mapped for the California Gap Analysis Project. Available at <a href="http://www.biogeog.ucsb.edu/projects/gap/data/cnddb/list.html">http://www.biogeog.ucsb.edu/projects/gap/data/cnddb/list.html</a>. Accessed November 2007.
- California Native Plant Society (CNPS). 2010. Inventory of Rare and Endangered Plants (online edition, v7-09b 4-10-09). Sacramento, California. Available at <a href="http://cnps.web.aplus.net/cgibin/inv/inventory.cgi">http://cnps.web.aplus.net/cgibin/inv/inventory.cgi</a>. Accessed August 2010.
- California Natural Diversity Database (CNDDB). 2010. GIS data for sensitive species occurrences for California. Developed and maintained by the California Natural Heritage Division, California Department of Fish and Game. May.
- California Resources Agency (CRA). 2007. GIS data for public, conservation, and trust land ownership for the State of California. Available at <a href="http://atlas.ca.gov/download.html#/casil/planning/landOwnership">http://atlas.ca.gov/download.html#/casil/planning/landOwnership</a>. Accessed September 10, 2010.
- Carpenter, N. M., M. L. Casazza, and G. D. Wylie. 2002. *Rana catesbeiana* (American Bullfrog) Diet. Herpetological Review, Vol. 33, pg. 130.
- CNDDB. See California Natural Diversity Database
- CNPS. See California Native Plant Society.
- Coops, H., F. W. B. Van Der Brink, and G. Van Der Velde. 1996. Growth and Morphological Responses of Four Helophyte Species in an Experimental Water-Depth Gradient. Aquatic Botany, Vol. 54, pp. 11–24.
- Coops, H., R. Boeters, and H. Smith. 1991. Direct and Indirect Effects of Wave Attack on Helophytes. Aquatic Botany, Vol. 41, pp. 333–352.
- CRA. See California Resources Agency.
- DeSante, D.F., and T.L. George. 1994. Population Trends in the Landbirds of Western North America. In J.R. Jehl, Jr. and N.K. Johnson (eds.). A Century of Avifaunal Change in Western North America. Studies in Avian Biology, No. 15, pp. 173–190.

- DFG. See California Department of Fish and Game.
- Dickert, C. 2005. Giant Garter Snake Surveys at Some Areas of Historic Occupation in the Grasslands Ecological Area, Merced Co. and Mendota Wildlife Area, Fresno Co., California. California Fish and Game, Vol. 91, No. 4, pp. 255–269.
- Drexler, J. Z., C. S. Fontaine, and S. J. Deverel. 2009. The Legacy of Wetland Drainage on the Remaining Peat in the Sacramento—San Joaquin Delta, California, USA. Wetlands, Vol. 29, pp. 372–386.
- DWR. See California Department of Water Resources.
- England, A. S. 1988. Mixed Chaparral. Pages 104–105 in K.E. Mayer and W.F. Laudenslayer, Jr. (eds.), A Guide to Wildlife Habitats of California. California Department of Forestry and Fire Protection. Sacramento, California.
- Environmental Laboratory. 1987. Corps of Engineers Wetlands Delineation Manual. (Wetlands Research Program Technical Report Y-87-1.) Waterways Experiment Station. Vicksburg, Mississippi. January.
- ———. 2008. Regional Supplement to the Corps of Engineers Wetland Delineation Manual: Arid West Region (Version 2.0). Wetlands Regulatory Assistance Program, Engineer Research and Development Center. Vicksburg, Mississippi. September.
- Estep, J. A. 1989. Biology, Movements, and Habitat Relationships of the Swainson's Hawk in the Central Valley of California, 1986–87. California Department of Fish and Game, Nongame Bird and Mammal Section Report. Sacramento, California.
- Fremier, A. K. 2003. Floodplain Age Modeling Techniques to Analyze Channel Migration and Vegetation Patch Dynamics on the Sacramento River, California. Master's thesis, University of California, Davis.
- Gaines, D. 1974. A New Look at the Nesting Riparian Avifauna of the Sacramento Valley, California. Western Birds, Vol. 15, pp. 61–80.
- Gaines, D., and S. Laymon. 1984. Decline, Status and Preservation of the Yellow-Billed Cuckoo in California. Western Birds, Vol. 15, pp. 49–80.
- Garrison, B. A. 1999. Bank Swallow (*Riparia riparia*). In A. Poole and F. Gill (eds.), The Birds of North America, No. 414. Academy of

7-20 July 2012

- Natural Sciences and American Ornithologists' Union. Philadelphia, Pennsylvania, and Washington, D.C.
- Gervais, J. A., D. K. Rosenberg, and L. A. Comrack. 2008. Burrowing Owl (*Athene cunicularia*). Pages 218–226 in W. D. Shuford and T. Gardali (eds.), California Bird Species of Special Concern. Studies of Western Birds No. 1. Western Field Ornithologists and California Department of Fish and Game, Camarillo and Sacramento, California.
- Gleason, R. S. 1978. Aspects of the Breeding Biology of Burrowing Owls in Southeastern Idaho. M.S. thesis, University of Idaho, Moscow, ID. Cited in Poulin et al. 2011.
- Greeninfo Network. 2010. Protected Areas in the State of California. June. Available at <a href="http://atlas.ca.gov/download.html#/casil/planning/landOwnership">http://atlas.ca.gov/download.html#/casil/planning/landOwnership</a>. Accessed September 10, 2010.
- Grenfell, W.E. 1988. Montane Riparian. Pages 84–85 in K.E. Mayer and W.F. Laudenslayer, Jr. (eds.), A Guide to Wildlife Habitats of California. California Department of Forestry and Fire Protection. Sacramento, California.
- Grinnell, J., and A. H. Miller. 1944. The Distribution of the Birds of California. Pacific Coast Avifauna No. 27.
- Hagar, J. C. 1999. Influence of Riparian Buffer Width on Bird Assemblages in Western Oregon. Journal of Wildlife Management, Vol. 63, pp. 484–496.
- Hannon, S. J., C. A. Paszkowski, S. Boutin, J. DeGroot, S.E. Macdonald,
  M. Wheatley, and B. R. Eaton. 2002. Abundance and Species
  Composition of Amphibians, Small Mammals, and Songbirds in
  Riparian Forest Buffer Strips of Varying Widths in the Boreal
  Mixedwood of Alberta. Canadian Journal of Forest Research, Vol. 32, pp. 1784–1800.
- Hansen, E. 2002. Year 2001 Investigations of the Giant Garter Snake (*Thamnophis gigas*) in the Greater American Basin: Sutter County. Prepared for Sacramento Area Flood Control Agency, Sacramento, California.
- Hansen, G. E. 1988. Review of the Status of the Giant Garter Snake (*Thamnophis couchii gigas*) and Its Supporting Habitat during 1986–87. Final report for the California Department of Fish and Game, Contract C-2060. Unpublished.

- Hansen, R.W. 1980. Western Aquatic Garter Snakes in Central California: An Ecological and Evolutionary Perspective. M.S. thesis. Department of Biology, California State University, Fresno. Fresno, California.
- Hansen, G. E., and J. M. Brode. 1980. *Status of the Giant Garter Snake Thamnophis couchii gigas (Fitch)*. Inland Fisheries Endangered Species Special Publication 80, No. 5, pp. 1–14. California Department of Fish and Game, Sacramento, California.
- Heath, S., and G. Ballard. 2003. Patterns of Breeding Songbird Diversity and Occurrence in Riparian Habitats of the Eastern Sierra Nevada. In P.M. Faber (ed.), California Riparian Systems: Processes and Floodplain Management, Ecology, and Restoration, Riparian Habitat and Floodplains Conference. Riparian Habitat Joint Venture. Sacramento, California.
- Hickman, J. C. (ed.). 1993. The Jepson Manual of Higher Plants of California. University of California Press, Berkeley, California.
- Holland, R. F. 1986. Preliminary Descriptions of the Terrestrial Natural Communities of California. California Department of Fish and Game. Sacramento, California.
- ———. 2009. California's Great Valley Vernal Pool Habitat Status and Loss: Rephotorevised 2005. Prepared for Placer Land Trust. Auburn, California.
- H.T. Harvey & Associates. 2004. California Bat Mitigation Techniques, Solutions, and Effectiveness. Prepared for California Department of Transportation and California State University Sacramento Foundation. Project Number 2394-01. December 29.
- Hughes, J. M. 1999. Yellow-Billed Cuckoo (*Coccyzus americanus*). In The Birds of North America, No. 418. Edited by A. Poole and F. Gill. Academy of Natural Sciences and American Ornithologists' Union. Philadelphia, Pennsylvania, and Washington, D.C.
- Hunter, J. C., K. B. Willett, M. C. McCoy, J. F. Quinn, and K. E. Keller. 1999. Prospects for Preservation and Restoration of Riparian Forests in the Sacramento Valley, California, USA. Environmental Management, Vol. 24, pp. 65–75.
- Huxel, G. 2000. The Effect of the Argentine Ant on the Threatened Valley Elderberry Longhorn Beetle. Biological Invasions, Vol. 2, pp. 81–85.

7-22 July 2012

- Jepson, W.L. 1893. The Riparian Botany of the Lower Sacramento. Erythea, Vol. 1, pp. 238–246.
- Karrenberg, S., P.J. Edwards, and J. Kollmann. 2002. The Life History of Salicaeae Living in the Active Zone of Floodplains. Freshwater Biology, Vol. 47, pp. 733–748.
- Keddy, P. A. 2000. Wetland Ecology: Principles and Conservation. Cambridge University Press. New York, New York.
- Kellogg, C. H., S. D. Bridgham, and S. A. Leicht. 2003. Effects of Water Level, Shade and Time on Germination and Growth of Freshwater Marsh Plants along a Simulated Successional Gradient. Journal of Ecology, Vol. 91, pp. 274–282.
- Knopf, F.L., R.R. Johnson, T. Rich, F.B. Samson, and R.C. Szaro. 1988.Conservation of Riparian Ecosystems in the United States. Wilson Bulletin, Vol. 100, pp. 272–284.
- Kozlowski, T. T., and S. G. Pallardy. 2002. Acclimation and Adaptive Responses of Woody Plants to Environmental Stresses. The Botanical Review, Vol. 68, No. 2, pp. 270–334.
- Kozlowski, T. T., P. J. Kramer, and S. G. Pallardy. 1991. The Physiological Ecology of Woody Plants. Academic Press. San Diego, California.
- Kramer, G. 1988. Fresh Emergent Wetland. Pages 124–125 in K. E. Mayer and W. F. Laudenslayer, Jr. (eds.), A Guide to Wildlife Habitats of California. California Department of Forestry and Fire Protection. Sacramento, California.
- Laymon, S. A., and M. Halterman. 1987. Can the Western Subspecies of the Yellow-Billed Cuckoo Be Saved from Extinction? Western Birds, Vol. 18, pp. 19–25.
- Mahoney, J. M., and S. B. Rood. 1998. Streamflow Requirements for Cottonwood Seedling Recruitment—An Integrative Model. Wetlands, Vol. 18, pp. 634–645.
- Manci, K. M. 1989. Riparian Ecosystem Creation and Restoration: A Literature Summary. U.S. Fish and Wildlife Service Biological Report, Vol. 89, No. 20, pp. 1–59.
- McBain & Trush, Inc. (eds.). 2002. San Joaquin River Restoration Study Background Report. Prepared for Friant Water Users Authority,

- Lindsay, California, and Natural Resources Defense Council, San Francisco, California.
- Noss, R. F., H. B. Quigley, H. G. Hornocker, T. Merrill, and P. C. Paquet. 1996. Conservation Biology and Carnivore Conservation in the Rocky Mountains. Conservation Biology, Vol. 10, pp. 949–963.
- Pacific Gas & Electric Company (PG&E). 2008. San Joaquin Valley Habitat Conservation Plan (SJVHCP) boundary. Available at <a href="http://www.pge.com/about/environment/pge/stewardship/habitatconservationplan.shtml">http://www.pge.com/about/environment/pge/stewardship/habitatconservationplan.shtml</a>. Accessed August 29, 2011.
- PG&E. See Pacific Gas & Electric Company.
- Poulin, R., L. D. Todd, E. A. Haug, B. A. Millsap, and M. S. Martell. 2011. Burrowing Owl (*Athene cunicularia*), The Birds of North America Online (A. Poole, Ed.). Ithaca: Cornell Lab of Ornithology. Retrieved from the Birds of North America Online at <a href="http://bna.birds.cornell.edu/bna/species/061doi:10.2173/bna.61">http://bna.birds.cornell.edu/bna/species/061doi:10.2173/bna.61</a>.
- Ratliff, R.D. 1988. Wet Meadow. Pages 122–123 in K.E. Mayer and W.F. Laudenslayer, Jr. (eds.), A Guide to Wildlife Habitats of California. California Department of Forestry and Fire Protection. Sacramento, California.
- RHJV. See Riparian Habitat Joint Venture.
- Riparian Habitat Joint Venture (RHJV). 2004. The Riparian Bird Conservation Plan: A Strategy for Reversing the Decline of Riparian Associated Birds in California. Version 2.0. California Partners in Flight.
- Risser, R.J., and M.E. Fry. 1988. Montane Chaparral. Pages 102–103 in K.E. Mayer and W.F. Laudenslayer, Jr. (eds.), A Guide to Wildlife Habitats of California. California Department of Forestry and Fire Protection. Sacramento, California.
- Rosenberg, D., B. Noon, and E. Meslow. 1997. Biological Corridors: Form, Function, and Efficacy. Bioscience, Vol. 47, pp. 677–687.
- Ross, P. V. 1974. Ecology and Behavior of a Dense Colony of Burrowing Owls in the Texas Panhandle. M.S. thesis, West Texas State University. Canyon, Texas. Cited in Poulin et al. 2011.

7-24 July 2012

- Sawyer, J. O., T. Keeler-Wolf, and J. Evens. 2009. A Manual of California Vegetation. Second edition. California Native Plant Society. Sacramento, California.
- Seabloom, E. W., K. A. Moloney, and A. G. van der Valk. 2001. Constraints on the Establishment of Plants along a Fluctuating Water-Depth Gradient. Ecology, Vol. 82, pp. 2216–2232.
- Spencer, W. D., P. Beier, K. Penrod, K. Winters, C. Paulman, H. Rustigian-Romsos, J. Strittholt, M. Parisi, and A. Pettler. 2010. California Essential Habitat Connectivity Project: A Strategy for Conserving a Connected California. Prepared for the California Department of Transportation, California Department of Fish and Game, and Federal Highway Administration. February.
- Sprenger, M. D., L. M. Smith, and J. P. Taylor. 2001. Testing Control of Saltcedar Seedlings Using Fall Flooding. Wetlands, Vol. 21, pp. 437–441.
- Stillwater Sciences. 2007. Linking Biological Responses to River Processes: Implications for Conservation and Management of the Sacramento River—A Focal Species Approach. Prepared for The Nature Conservancy, Chico, California.
- Strahan, J. 1984. Regeneration of Riparian Forests of the Central Valley.

  Pages 58–67 in R.E. Warner and K.M. Hendrix, California Riparian
  Systems. University of California Press. Berkeley, California.
- Stuart, J.D., and J.O. Sawyer. 2001. Trees and Shrubs of California. University of California Press. Berkeley and Los Angeles, California.
- Thompson, K. 1961. Riparian Forests of the Sacramento Valley, California. Annals of the Association of American Geographers, Vol. 51, pp. 294–315.
- Touchette, B. W., A. Frank, L. R. Iannacone, and G. Turner. 2008. Drought Susceptibility in Emergent Wetland Angiosperms: A Comparison of Water Deficit Growth in Five Herbaceous Perennials. Wetlands Ecology and Management, Vol. 16, pp. 485–497.
- Tyler, C. M., B. Kuhn, and F. W. Davis. 2006. Demography and Recruitment Limitations of Three Oak Species in California. Quarterly Review of Biology, Vol. 81, pp. 127–152.

U.S. Bureau of Land Management (BLM). 1998. A User Guide to Assessing Proper Functioning Condition and the Supporting Science for Lotic Areas. Technical Report 1737-15. Denver, Colorado. U.S. Fish and Wildlife Service (USFWS). 1984. Valley Elderberry Longhorn Beetle Recovery Plan. Region 1. Portland, Oregon. —. 1998a. Draft Recovery Plan for Least Bell's Vireo (Vireo bellii pusillus). Region 1. Portland, OR. —. 1998b. Recovery Plan for Upland Species of the San Joaquin Valley, California. Region 1. Portland, Oregon. 1999. Conservation Guidelines for the Valley Elderberry Longhorn Beetle. Sacramento Fish and Wildlife Office. Sacramento, California. July 9. Available at <a href="http://www.fws.gov/sacramento/es/documents/velb\_conservation">http://www.fws.gov/sacramento/es/documents/velb\_conservation</a>. htm>. Accessed November 2006. -. 2005. Recovery Plan for Vernal Pool Ecosystems of California and Southern Oregon. Portland, Oregon. -. 2006a. Valley Elderberry Longhorn Beetle (Desmocerus californicus dimorphus) 5-Year Review: Summary and Evaluation. Sacramento, California. September. -. 2006b. Giant Garter Snake (*Thamnopsis gigas*) 5-Year Review: Summary and Evaluation. Sacramento, California. September. -. 2006c. Least Bell's Vireo (Vireo bellii pusillus) 5-Year Review: Summary and Evaluation. Carlsbad, California. September. — 2010a. Species Account: San Joaquin Kit Fox, Vulpes macrotis mutica. Available at <a href="http://www.fws.gov/sacramento/ES\_Species/Accounts/Mammals/">http://www.fws.gov/sacramento/ES\_Species/Accounts/Mammals/</a> Documents/sj\_kit\_fox.pdf >. Accessed February 7, 2012. -. 2010b. GIS data of USFWS national wildlife refuges in the state of California. June. Available at <a href="http://www.fws.gov/GIS/">http://www.fws.gov/GIS/</a> data/CadastralDB/>. Accessed September 10, 2010. USFS. See U.S. Forest Service.

7-26 July 2012

USFWS. See U.S. Fish and Wildlife Service.

- U.S. Forest Service (USFS). 1989. A Proposed Habitat Management Plan for Yellow-Billed Cuckoos in California. General Technical Report PSW–110. Washington, D.C.
- Vaghti, M.G., and S.E. Greco. 2007. Riparian Vegetation of the Great Valley. Pages 425–455 in M.G. Barbour, T. Keeler-Wolf, and A.A. Schoenherr (eds.), Terrestrial Vegetation of California. University of California Press. Berkeley, California.
- Williams, D. F. 1986. Mammalian Species of Special Concern in California. Wildlife Management Division, California Department of Fish and Game, Administrative Report 86-1. Sacramento, California. Available at <a href="http://www.dfg.ca.gov/wildlife/species/publications/mammal\_ssc.html">http://www.dfg.ca.gov/wildlife/species/publications/mammal\_ssc.html</a>>.
- ———. 1993. Population Censuses of Riparian Brush Rabbits and Riparian Woodrats at Caswell Memorial State Park during January 1993. Final report to California Department of Parks and Recreation. Sacramento, California.
- Williams, D. F., and G. E. Basey. 1986. Population Status of the Riparian Brush Rabbit (*Sylvilagus bachmani riparius*). Sacramento Wildlife Management Division, Nongame Bird and Mammal Section, California Department of Fish and Game. Sacramento, California.
- Witham, C.W. 2003. Tule Ranch Vernal Pools Botanical Resources Survey Report. Yolo Basin Foundation. Davis, California.
- Wylie, G. D., M. L. Casazza, and J. K. Daugherty. 1997. 1996 Progress
   Report for the Giant Garter Snake Study. Unpublished (preliminary)
   report. U.S. Geological Survey, Biological Resources Division,
   Dixon Field Station, Dixon, California. May 1.

# 7.4.7 Section 3.7, "Climate Change and Greenhouse Gas Emissions"

- BAAQMD. See Bay Area Air Quality Management District.
- Bay Area Air Quality Management District (BAAQMD). 2011. California Environmental Quality Act Air Quality Guidelines. Adopted June 2010, updated May 2011. San Francisco, California. May.
- BCDC. See San Francisco Bay Conservation and Development Commission.

Hydrologically Dynamic Wetlands. Pages 115–176 in D.P. Batzer and R.R. Scharitz (eds.), Ecology of Freshwater and Estuarine Wetlands. University of California Press. Berkeley, California. California Air Pollution Control Officers Association (CAPCOA). 2008. CEQA & Climate Change: Evaluating and Addressing Greenhouse Gas Emissions from Projects Subject to the California Environmental Quality Act. Sacramento, California. January. -. 2009. Model Policies for Greenhouse Gases in General Plans. Sacramento, California. June. -. 2010. Quantifying Greenhouse Gas Mitigation Measures: A Resource for Local Government to Assess Emission Reductions from Greenhouse Gas Mitigation Measures. Sacramento, California. August. California Air Resources Board (CARB), 2007. Staff Report: California 1990 Greenhouse Gas Emissions Level and 2020 Emissions Limit. Sacramento, California. November 16. -. 2008a. Climate Change Scoping Plan: A Framework for Change. Sacramento, California. December. -. 2008b. Preliminary Draft Staff Proposal: Recommended Approaches for Setting Interim Significance Thresholds for Greenhouse Gases under the California Environmental Quality Act. Sacramento, California. October 24. -. 2010a. Greenhouse Gas Inventory Data—Graphs. Available at <a href="http://www.arb.ca.gov/cc/inventory/data/graph/graph.htm">http://www.arb.ca.gov/cc/inventory/data/graph/graph.htm</a>. Last updated May 28, 2010. Accessed January 6, 2011. -. 2010b. Senate Bill 375—Regional Targets. Available at <a href="http://www.arb.ca.gov/cc/sb375/sb375.htm">http://www.arb.ca.gov/cc/sb375/sb375.htm</a>. Accessed January 6, 2011.

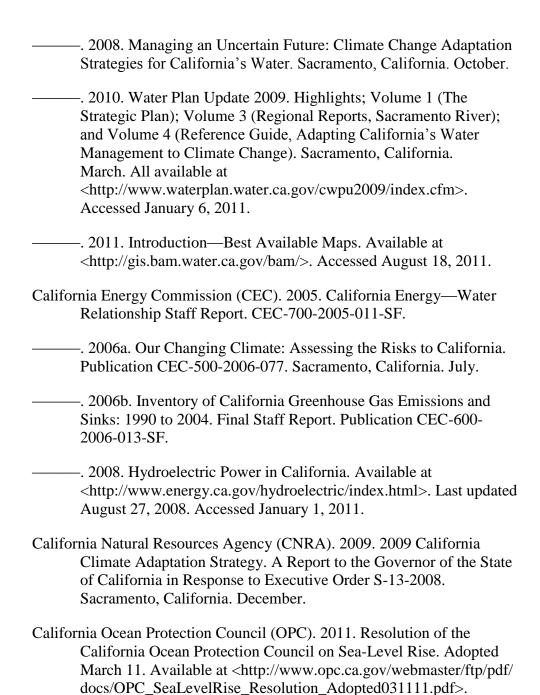
Boon, P. I. 2006. Biogeochemistry and Bacterial Ecology of

California Department of Water Resources (DWR). 2006. Progress on Incorporating Climate Change into Planning and Management of California's Water Resources: Technical Memorandum Report. Bay-Delta Office. Sacramento, California. July.

-. 2011. EMFAC2007 Model for California Statewide Emissions.

7-28 July 2012

Sacramento, California.



- California Transportation Commission. 2010. 2010 California Regional Transportation Plan Guidelines. Adopted by the California Transportation Commission on April 7, 2010, pursuant to California Government Code Section 14522. Sacramento, California.
- CAPCOA. See California Air Pollution Control Officers Association.

Accessed February 2012.

## 2012 Central Valley Flood Protection Plan Consolidated Final Program Environmental Impact Report

- CARB. See California Air Resources Board.
- Carle, D. 2008. Introduction to Fire in California. University of California Press, California.
- CEC. See California Energy Commission.
- CNRA. See California Natural Resources Agency.
- COLE Development Group. 2011a. COLE 1605(b) Report for California Filtered for Forest Type: Douglas-Fir Group, Ponderosa Pine Group. Carbon On Line Estimator Version 2.0. Available at <a href="http://www.ncasi2.org/COLE/">http://www.ncasi2.org/COLE/</a>. Accessed March 30, 2011.
- ———. 2011b. COLE 1605(b) Report for California Filtered for Forest Type: Cottonwood, Willow, Cottonwood/Willow. Carbon On Line Estimator Version 2.0. Available at <a href="http://www.ncasi2.org/COLE/">http://www.ncasi2.org/COLE/</a>. Accessed January 11, 2011.
- Drexler, J. Z., C. S. de Fontaine, and S. J. Deverel. 2009. The Legacy of Wetland Drainage on the Remaining Peat in the Sacramento–San Joaquin Delta, California, USA. Wetlands, Vol. 29, No. 1, pp. 372–386.
- DWR. See California Department of Water Resources.
- EPA. See U.S. Environmental Protection Agency.
- Governor's Office of Planning and Research (OPR). 2008. Technical Advisory—CEQA and Climate Change: Addressing Climate Change Through California Environmental Quality Act (CEQA) Review. Sacramento, California. June 19.
- Intergovernmental Panel on Climate Change (IPCC). 2006 IPCC
  Guidelines for National Greenhouse Gas Inventories. Prepared by
  National Greenhouse Gas Inventories Programme. Institute for
  Global Environmental Strategies. Hayama, Kanagawa, Japan.
- ——. 2007a. Fourth Assessment Report: Climate Change 2007 (AR4). Available at <a href="http://www.ipcc.ch/publications\_and\_data/">http://www.ipcc.ch/publications\_and\_data/</a> publications\_and\_data\_reports.shtml#1>. Accessed January 11, 2011.

7-30 July 2012

- ———. 2007b. Climate Change 2007: Synthesis Report. Available at <a href="http://www.ipcc.ch/publications\_and\_data/publications\_ipcc\_fourth\_assessment\_report\_synthesis\_report.htm">http://www.ipcc.ch/publications\_and\_data/publications\_ipcc\_fourth\_assessment\_report\_synthesis\_report.htm</a>. Accessed January 9, 2012.
- ———. 2008. Climate Change and Water. IPCC Technical Paper VI. IPCC Secretariat, Geneva, Switzerland. June.
- Kapnick, S., and A. Hall. 2009. Observed Changes in the Sierra Nevada Snowpack: Potential Causes and Concerns. California Climate Change Center. Draft Paper. CEC-500-2009-016-D.
- Knowles, N., and D. Cayan. 2002. Potential Effects of Global Warming on the Sacramento/San Joaquin Watershed and the San Francisco Estuary. Geophysical Research Letters, Vol. 29, No. 18. September.
- Knowles, N., M. Dettinger, and D. Cayan. 2006. Trends in Snowfall Versus Rainfall in the Western United States. Journal of Climate, Vol. 19, No. 18, pp. 4545–4559.
- Mitsch, W. J., and J. G. Gosselink. 2007. Wetlands. John Wiley & Sons. Inc. Hoboken, New Jersey. Pages 313–332.
- Moser, S., G. Franco, S. Pittiglio, W. Chou, and D. Cayan. 2009. The Future is Now: An Update on Climate Change Science Impacts and Response Option for California. California Energy Commission Public Interest Energy Research Program, California Climate Change Center. CEC-500-2008-071. May.
- Mote, P., A. Hamlet, M. Clark, and D. Lettenmaier. 2005. Declining Mountain Snowpack in Western North America. American Meteorological Society. January.
- NAHB. See National Association of Home Builders.
- National Association of Home Builders (NAHB). 2008. Greenhouse Gases and Home Building: Manufacturing, Transportation, and Installation of Building Materials. Available at <a href="http://www.nahb.org/generic.aspx?sectionID=2151&genericContentID=101852">http://www.nahb.org/generic.aspx?sectionID=2151&genericContentID=101852</a>. Accessed August 18, 2011.
- OPC. See California Ocean Protection Council.
- OPR. See Governor's Office of Planning and Research.

- Sacramento Area Flood Control Agency (SAFCA). 2010. Draft
  Environmental Impact Statement/Draft Environmental Impact
  Report on the American River Watershed Common Features
  Project/Natomas Post-authorization Change Report/Natomas Levee
  Improvement Program, Phase 4b Landside Improvements Project.
  July. Chapter 5, Cumulative and Growth-inducing Impacts, and
  Other Statutory Requirements. Sacramento, California.
- SAFCA. See Sacramento Area Flood Control Agency.
- San Francisco Bay Conservation and Development Commission (BCDC). 2011. Status Report on the Commission's Strategic Plan. San Francisco, California. January 14.
- Schaetzl, R., and S. Anderson. 2005. Soils: Genesis and Geomorphology. Cambridge University Press, New York, New York.
- Thompson, K. 1977. Riparian Forests of the Sacramento Valley, California. Pages 35–38 in A. Sands (ed.). Riparian Forests in California: Their Ecology and Conservation. Institute of Ecology Pub. 15. University of California, Davis.
- USACE. See U.S. Army Corps of Engineers.
- USACE and RD 17. *See* U.S. Army Corps of Engineers and Reclamation District No. 17.
- USACE and WSAFCA. *See* U.S. Army Corps of Engineers and West Sacramento Flood Control Agency.
- U.S. Army Corps of Engineers (USACE). 2008. Final Environmental Impact Statement, 404 Permission and 404 Permit to Three Rivers Levee Improvement Authority for the Feather River Levee Repair Project, California, Segment 2. Sacramento District, Sacramento, California. With technical assistance provided by EDAW, Sacramento, California. October.
- U.S. Army Corps of Engineers and Reclamation District No. 17. 2011.

  Draft Environmental Impact Statement/Draft Environmental Impact
  Report on Phase 3 of the RD 17 100-Year Levee Seepage Area
  Project. Section 3.10, Climate Change.

7-32 July 2012

- U.S. Army Corps of Engineers and West Sacramento Flood Control Agency (USACE and WSAFCA). 2011. West Sacramento Levee Improvements Program: CHP Academy and the Rivers Early Implementation Projects, 408 Permission Environmental Impact Statement/Environmental Impact Report. Final. Sacramento and West Sacramento, California. Prepared by ICF International, Sacramento, California. February.
- U.S. Environmental Protection Agency (EPA). 2011. Inventory of U.S. Greenhouse Gas Emissions and Sinks: 1990–2009. USEPA #430-R-11-005. Washington, D.C. April 15. Available at <a href="http://epa.gov/climatechange/emissions/usinventoryreport.html">http://epa.gov/climatechange/emissions/usinventoryreport.html</a>>. Accessed January 9, 2012.
- Wetzel, R.G. 2001. Limnology: Lake and River Ecosystems. Third Edition. Academic Press. San Francisco, California. Pages 731–783.

#### 7.4.8 Section 3.8, "Cultural and Historic Resources"

- Andrus, P. W. 1990. How to Apply the National Register Criteria for Evaluation. National Register Bulletin Number 15. National Park Service, Washington, D.C.
- California Office of Historic Preservation. 1991. *Guidelines for Archaeological Research Designs*. Preservation Planning Bulletin

  Number 5. California Department of Parks and Recreation,

  Sacramento, California.
- Cook, S. 1978. Historical Demography In California, edited by R. B. Heizer, pp. 91–98. Handbook of North American Indians, Vol. 8, W. G. Sturtevant, general editor. Smithsonian Institution, Washington, D.C.
- Dabney, T., H. Chittenden, H. Richardon, and M. Nurse. 1905. Report of the Commission of Engineers to the Commissioner of Public Works. In: Commissioner of Public Works, Annual Report, 1904, 1905. December 14.
- Heizer, R.F. (ed.) 1978. Handbook of North American Indians, Vol. 8. Smithsonian Institution, Washington, D.C.
- Jones, T. L., and K. A. Klar (eds.). 2007. California Prehistory: Colonization, Culture, and Complexity. AltaMira Press, Lanham, Maryland.

- Meyer, J., J. Rosenthal, and C. Young. 2010. A Geoarchaeological Overview and Assessment of Caltrans District 6 and 9. Report on file at the California Department of Transportation, Fresno, California.
- Moratto, M. J. 2004. California Archaeology. Coyote Press, Salinas, California.
- OHP. See State Office of Historic Preservation.
- Parker, P., and T. King. 1998. Guidelines for Evaluating and Documenting Traditional Cultural Properties. National Register Bulletin 38. National Park Service, U.S. Department of the Interior, Washington, D.C.
- Rosenthal, J. S., G. G. White, and M. Q. Sutton. 2007. Pages 147–164 in T. L. Jones and K. A. Klar (eds.), The Central Valley: A View from the Catbird's Seat. In: California Prehistory: Colonization, Culture, and Complexity. AltaMira Press, Lanham, Maryland.
- State Office of Historic Preservation. 1988. FIVE VIEWS: An Ethnic Historic Site Survey for California. California Department of Parks and Recreation. December.
- United States Government. 1911. Flood Control—Sacramento and San Joaquin River Systems, California, Letter from the Secretary of War, June 29, 1911. US Congress, House of Representatives, Committee on Rivers and Harbors, 62d Cong., 1st sess., 1911, H. Doc. 81, Washington, D.C
- ——. 1966. National Historic Preservation Act. Public Law 89-665; 16 USC 470 *et seq*.
- Weeks, K., and A. Grimmer. 1995. Secretary of the Interior's Standards for the Treatment of Historic Properties and Guidelines for Preserving, Rehabilitating, Restoring, and Reconstructing Historic Buildings. National Park Service, U.S. Department of the Interior, Washington, D.C.
- West, G. J., D. Hansen, and P. Welch. 1999. A Geographic Information System Based Analysis of the Distribution of Prehistoric Archeological Sites in the Sacramento–San Joaquin River Delta, California: A CALFED Planning Study. Paper presented at the "Shores of Time" conference, Sausalito, California.

7-34 July 2012

#### 7.4.9 Section 3.9, "Energy"

- CAISO. See California Independent System Operator.
- California Department of Water Resources (DWR). 2010. California State Water Project Overview. Available at <a href="http://www.water.ca.gov/swp/index.cfm">http://www.water.ca.gov/swp/index.cfm</a>. Accessed December 28, 2010.
- California Department of Conservation (DOC). 2001. Oil, Gas and Geothermal Fields in California Map. Sacramento, California.
- California Energy Commission (CEC). 2009a. 2009 Integrated Energy Policy Report. Final Commission Report. CEC-100-2009-003-CMF.
- ———. 2009b. Warren-Alquist Act. Available at <a href="http://www.energy.ca.gov/reports/Warren-Alquist\_Act/">http://www.energy.ca.gov/reports/Warren-Alquist\_Act/</a>. Accessed December 30, 2010.
- ———. 2012. The California Energy Commission: Welcome to the Website of the California Energy Commission. Available at <a href="http://www.energy.ca.gov/commission/index.html">http://www.energy.ca.gov/commission/index.html</a>. Accessed December 30, 2010.
- California Independent System Operator (CAISO). 2007. More Power to You: Understanding the Power Grid. Sacramento, California.
- California Public Utilities Commission (CPUC). 2010. California Public Utilities Commission: About Us. Available at <a href="http://www.cpuc.ca.gov/PUC/aboutus/">http://www.cpuc.ca.gov/PUC/aboutus/</a>>. Accessed December 30, 2010.
- CEC. See California Energy Commission.
- CPUC. See California Public Utilities Commission.
- DWR. See California Department of Water Resources.
- Federal Energy Regulatory Commission (FERC). 2009. The Strategic Plan: FY 2009-2014. September. Available at <a href="http://www.ferc.gov/about/strat-docs/strat-plan.asp">http://www.ferc.gov/about/strat-docs/strat-plan.asp</a>. Accessed December 29, 2010.
- ———. 2010. FERC: Major Orders & Legislation. Order Nos. 888-A (March 4, 1997) and 889 (April 24, 1996). Available at <a href="http://www.ferc.gov/legal/maj-ord-reg.asp">http://www.ferc.gov/legal/maj-ord-reg.asp</a>. Accessed December 30, 2010.

# 2012 Central Valley Flood Protection Plan Consolidated Final Program Environmental Impact Report

———. 2011. FERC Licensing. Pending Licenses, Relicenses and Exemptions. Available at <a href="http://www.ferc.gov/industries/hydropower/gen-info/licensing.asp">http://www.ferc.gov/industries/hydropower/gen-info/licensing.asp</a>. Accessed in 2011.

FERC. See Federal Energy Regulatory Commission.

Global Energy Observatory. 2010. Current List of Hydro Powerplants (California hydro powerplants). Available at <a href="http://globalenergyobservatory.org/list.php?db=PowerPlants&type=Hydro">http://globalenergyobservatory.org/list.php?db=PowerPlants&type=Hydro</a>. Accessed September 8, 2010.

Reclamation. See U.S. Department of the Interior, Bureau of Reclamation.

- U.S. Department of the Interior, Bureau of Reclamation (Reclamation). 2010a. Bureau of Reclamation Hydroelectric Powerplants Listed by State. Available at <a href="http://www.usbr.gov/power/data/faclstat.html">http://www.usbr.gov/power/data/faclstat.html</a>>. Accessed September 1, 2010.
- ——. 2010b. Friant Division Project. Available at <a href="http://www.usbr.gov/projects/Project.jsp?proj\_Name=Friant+Division+Project">http://www.usbr.gov/projects/Project.jsp?proj\_Name=Friant+Division+Project</a>.

# 7.4.10 Section 3.10, "Geology, Soils, and Seismicity (Including Mineral and Paleontological Resources)"

- Atwater, B.F., S.C. Conard, I.N. Dowden, C.W. Hedel, R.L. MacDonald, and W. Savage. 1979. History, Landforms, and Vegetation of the Estuary's Tidal Marshes. In Proceedings, 58th Annual Meeting of the Pacific Division of the American Association for the Advancement of Science, San Francisco Bay: The Urbanized Estuary. T.J. Conomos, ed. Pacific Division of the American Association for the Advancement of Science. San Francisco, California.
- Bartow, J. A. 1991. The Cenozoic Evolution of the San Joaquin Valley, California. U.S. Geological Survey Professional Paper 1501. Washington, D.C.
- California Department of Conservation, Division of Oil, Gas, and Geothermal Resources (DOGGR). 2001. Oil, Gas, and Geothermal Fields in California—2001. Sacramento, California.
- ———. 2009. 2008 Annual Report of the State Oil & Gas Supervisor. Publication No. PR06. Sacramento, California.

7-36 July 2012

- California Department of Water Resources (DWR). 2009. Delta Risk Management Strategy, Phase 1. Sacramento, California. February.
- California Geological Survey (CGS). 2002a. California Geological Survey Note 36: California Geomorphic Provinces. Sacramento, California.
- ———. 2002b. Geologic Map of California. Available at <a href="http://www.conservation.ca.gov/cgs/information/geologic\_mapping/Pages/Index.aspx#Geomaps">http://www.conservation.ca.gov/cgs/information/geologic\_mapping/Pages/Index.aspx#Geomaps</a>. Accessed October 28, 2010.
- ———. 2010a. 2010 State Geologic Map of California. Available at <a href="http://www.conservation.ca.gov/cgs/cgs\_history/Pages/2010\_geologicmap.aspx">http://www.conservation.ca.gov/cgs/cgs\_history/Pages/2010\_geologicmap.aspx</a>. Accessed January 4, 2011.
- ———. 2010b. 2010 Fault Activity Map of California. Available at <a href="http://www.quake.ca.gov/gmaps/FAM/faultactivitymap.html">http://www.quake.ca.gov/gmaps/FAM/faultactivitymap.html</a>. Accessed January 4, 2011.
- California Seismic Safety Commission (CSSC). 2003. Earthquake Shaking Potential for California. Publication No. 03-02. Sacramento, California.
- CGS. See California Geological Survey.
- CSSC. See California Seismic Safety Commission.
- Deverel, S.J., and S.A. Rojstaczer. 1996. Subsidence of Agricultural Lands in the Sacramento–San Joaquin Delta, California: Role of Aqueous and Gaseous Carbon Fluxes. Water Resources Research, Vol. 32, pp. 2359–2367.
- DOGGR. See California Department of Conservation, Division of Oil, Gas, and Geothermal Resources.
- Domagalski, J., Z. Xinquan, L. Chao, Z. Deguo, F.L. Chi, X. Kaitai, L. Ying, L. Yang, L. Shide, L. Dewen, G. Yong, T. Qi, L. Jing, Y. Weidong, R. Shedlock, and D. Knifong. 2001. Comparative Water-Quality Assessment of the Hai He River Basin in the People's Republic of China and Three Similar Basins in the United States. U.S. Geological Survey Professional Paper 1647. National Water-Quality Assessment Program. Prepared in cooperation with the Ministry of Water Resources, People's Republic of China, Hai He River Water Conservancy Commission, Tangshan Water Resources Bureau. Sacramento, California.

DWR. See California Department of Water Resources.

- Federal Energy Regulatory Commission (FERC). 2002. Supplemental Environmental Assessment for Hydropower License, Crane Valley Project, FERC Project No. 1354-005.
- FERC. See Federal Energy Regulatory Commission.
- Ferriz, H. 2001. Groundwater Resources of Northern California—An Overview. In H. Ferriz and R. Anderson (eds.), Engineering Geology Practice in Northern California. Association of Engineering Geologists Special Publication 12 and California Division of Mines and Geology Bulletin 210.
- Florsheim, J. L., J. F. Mount, C. Hammersmark, W. E. Fleenor, and G. S. Schladow. 2008. Geomorphic Influence on Flood Hazards in a Lowland Fluvial-Tidal Transitional Area, Central Valley, California. Natural Hazards Review, Vol. 9, No. 3, pp. 116–124.
- Ghazavi, R., A. Vali, and S. Eslamian. 2010. Impact of Flood Spreading on Infiltration Rate and Soil Properties in an Arid Environment. Water Resource Management, Vol. 24, pp. 2781–2793.
- Hill, M. 2006. Geology of the Sierra Nevada. Revised edition. University of California Press. Berkeley and Los Angeles, California.
- Hillel, D. 1998. Environmental Soil Physics. Academic Press. San Diego, California.
- Ingebritsen, E., M. E. Ikehara, D. L. Galloway, and D. R. Jones. 2000.

  Delta Subsidence in California: The Sinking Heart of the State. U.S. Geological Survey Fact Sheet FS-005-00.
- Irwin, W. P., and J. L. Wooden. 1999. Plutons and Accretionary Episodes of the Klamath Mountains, California and Oregon. U.S. Geological Survey Open-File Report 99-374.
- James, L. A., and M. B. Singer. 2008. Development of the Lower Sacramento Valley Flood-Control System: Historical Perspective. Natural Hazards Review, Vol. 9, No. 3, pp. 125–135.
- James, L. A., M. B. Singer, S. Ghoshal, and M. Megison. 2009. Historical Channel Changes in the Lower Yuba and Feather Rivers, California: Long-Term Effects of Contrasting River-Management Strategies. In: L.A. James, S.L. Rathburn, and G.R. Whittecar (eds.), Management and Restoration of Fluvial Systems with Broad Historical Changes and Human Impacts. Geological Society of America Special Paper 451, pp. 57–81.

7-38 July 2012

- Kohler, S. 2006. Map Sheet 52, Aggregate Availability in California. California Department of Conservation, California Geological Survey.
- ——. 2009. California Non-Fuel Minerals 2008. U.S. Geological Survey.
- Lettis, W. R., and J. R. Unruh. 1991. Quaternary Geology of the Great Valley, California. In R.B. Morrison (ed.), Quaternary Nonglacial Geology: Conterminous U.S. Geological Society of America, Geology of North America, Vol. K-2, pp. 164–176.
- Merced County. 2007. Merced County General Plan Public Review Draft Background Report. Prepared by Mintier & Associates, Planning Partners, KD Anderson, EPS, and NOLTE. June.
- Page, R. W. 1986. Geology of the Fresh Groundwater Basin of the Central Valley, California, with Texture Maps and Sections. U.S. Geological Survey Professional Paper 1401-C.
- Reclamation. See U.S. Department of the Interior, Bureau of Reclamation.
- Reclamation et al. *See* U.S. Department of the Interior, Bureau of Reclamation, California Department of Fish and Game, California Department of Water Resources, and Suisun Resource Conservation District.
- San Joaquin Valley Drainage Program (SJDVP). 1990. A Management Plan for Agricultural Drainage and Related Problems on the Westside San Joaquin Valley. U.S. Department of the Interior, Bureau of Reclamation; U.S. Fish and Wildlife Service; U.S. Geological Survey; California Resources Agency; California Department of Fish and Game; and California Department of Water Resources. Sacramento, California. September.
- Sherrod, D. R., and J. G. Smith. 2000. Geologic Map of Upper Eocene to Holocene Volcanics and Related Rocks of the Cascade Range, Oregon.
- Singer, M. B., R. Aalto, and L. A. James. 2008. Status of the Lower Sacramento Valley Flood-Control System within the Context of Its Natural Geomorphic Setting. Natural Hazards Review, Vol. 9, No. 3, pp. 104–115.
- SJDVP. See San Joaquin Valley Drainage Program.

- Sloan, D. 2006. Geology of the San Francisco Bay Region. University of California Press. Berkeley and Los Angeles, California.
- Society of Vertebrate Paleontology (SVP). 1995. Assessment and Mitigation of Adverse Impacts to Nonrenewable Paleontologic Resources—Standard Guidelines. Society of Vertebrate Paleontology News Bulletin, Vol. 163, pp. 22–27.
- SVP. See Society of Vertebrate Paleontology.
- Thompson, J. 2006. Early Reclamation and Abandonment of the Central Sacramento—San Joaquin Delta. Sacramento History: Journal of the Sacramento County Historical Society, Vol. VI, No. 1-4, pp. 41–72.
- University of California. 1980. Publication 4028, Generalized Soil Map of California. Division of Agricultural Sciences. May.
- U.S. Department of the Interior, Bureau of Reclamation (Reclamation).
  1997. Central Valley Project Improvement Act, Draft Programmatic
  Environmental Impact Statement.
- ———. 2002. Hydraulic and Sediment Continuity Modeling of the San Joaquin River From Friant Dam to Mendota Dam. Prepared by Mussetter Engineering, Inc. Contract No. 98-CP-20-20060.
- ———. 2010. Grassland Bypass Project, Bureau of Reclamation, Mid-Pacific Region. Available at <a href="http://www.usbr.gov/mp/grassland">http://www.usbr.gov/mp/grassland</a>. Accessed April 28, 2011.
- U.S. Department of the Interior, Bureau of Reclamation, California Department of Fish and Game, California Department of Water Resources, and Suisun Resource Conservation District (Reclamation et al.). 2005. Revised Suisun Marsh Preservation Agreement. June 20.
- U.S. Geological Survey (USGS). 1996. Database of Potential Sources for Earthquakes Larger than Magnitude 6 in Northern California. Open-File Report 96-705.
- Wakabayashi, J., and T. L. Sawyer. 2001. Stream Incision, Tectonics, Uplift and Evolution of Topography of the Sierra Nevada, California. The Journal of Geology, Vol. 109, pp. 539–562.
- Wilson, A. B. 2001. Compilation of Various Geologic Time Scales. U.S. Geological Survey Open-File Report 01-0052.

7-40 July 2012

- Working Group on California Earthquake Probabilities. 2003. Earthquake Probabilities in the San Francisco Bay Region: 2002–2031. U.S. Geological Survey Open-File Report 03-214.
- Wright, H. E. Jr. 1984. Late-Quaternary Environments of the United States. Volume 2: The Holocene.

#### 7.4.11 Section 3.11, "Groundwater Resources"

- Belitz, K., and F. J. Heimes. 1990. Character and Evolution of the Ground Water Flow System in the Central Part of the Western San Joaquin Valley, California. U.S. Geological Survey Water-Supply Paper 2,348.
- Bennett, G. L. V., K. Belitz, and B. J. Milby Dawson. 2006. California GAMA Program—Ground-water Quality Data in the Northern San Joaquin Basin Study Unit, 2005. U.S. Geological Survey Data Series 196.
- Bertoldi, G. L., R. H. Johnston, and K. D. Evenson. 1991. Ground Water in the Central Valley, California—A Summary Report. U.S. Geological Survey Professional Paper 1401-A.
- California Department of Water Resources (DWR). 1978. Evaluation of Groundwater Resources: Sacramento Valley. Bulletin 118-6. Sacramento, California. August.
- ——. 1994. California Water Plan Update. Bulletin 160-93. Sacramento, California. October.
- ——. 1998. California Water Plan Update. Bulletin 160-98. Sacramento, California. November.
- ——. 1998. California State Water Project Atlas. Sacramento, California.
- ———. 2003. California's Groundwater. Bulletin 118, updated 2003. Sacramento, California. October.
- ——. 2005. California Water Plan Update 2005. Bulletin 160-05. Sacramento, California. December.
- ——. 2009. California Water Plan. Update 2009, Integrated Water Management. Sacramento, California. December.
- ———. 2010. Water Data Library. Available at http://www.water.ca.gov/waterdatalibrary.

- ———. 2011. Integrated Water Resources Information System. Available at <a href="http://app1.iwris.water.ca.gov/iwris/index.asp">http://app1.iwris.water.ca.gov/iwris/index.asp</a>.
- Central Valley Regional Water Quality Control Board (Central Valley RWQCB). 2009. The Water Quality Control Plan (Basin Plan) for the California Regional Water Quality Control Board. Sacramento, California.
- Central Valley RWQCB. *See* Central Valley Regional Water Quality Control Board.
- City of Stockton. 2007. Mariposa Lakes Planned Community, Stockton, California, Project Overview. March.Dawson, B.J.M., G.L. Bennett V, and K. Belitz. 2008. Ground-Water Quality Data in the Southern Sacramento Valley, California, 2005—Results from the California GAMA Program. U.S. Geological Survey Data Series 285.
- Dawson, B.J., G.L. Bennett, and K. Belitz. 2008. Ground-Water Quality Data in the Southern Sacramento Valley, California, 2005—Results from the California GAMA Program: U.S. Geological Survey Data Series 285, 93 p. Available at <a href="http://pubs.usgs.gov/ds/285">http://pubs.usgs.gov/ds/285</a>.
- DWR. See California Department of Water Resources.
- Faunt, C. 2009. Groundwater Availability of the Central Valley Aquifer, California. U. S. Geological Survey Professional Paper 1766.
- Fulton, A. E., T. Dudley, K. Staton, and D. Spangler. No date. Seeking an Understanding of the Groundwater Aquifers Systems in the Northern Sacramento Valley. University of California Division of Agriculture & Natural Resources, Oakland, California; and UC Cooperative Extension, Tehama County, Red Bluff, California. Available at <a href="http://cetehama.ucdavis.edu/files/20589.pdf">http://cetehama.ucdavis.edu/files/20589.pdf</a>>.
- Ikehara, M. E. 1994. Global Positioning System Surveying to Monitor Land Subsidence in Sacramento Valley, California, USA. Hydrological Sciences, Vol. 39, Issue 5, pp. 417–429.
- Ireland, R. L. 1986. Land Subsidence in the San Joaquin Valley, California as of 1983. U.S. Geological Survey Water Resources Investigations Report 85-4196.

7-42 July 2012

- Landon, A., and K. Belitz. 2008. Groundwater Quality Data in the Central Eastside San Joaquin Basin 2006: Results from the California GAMA Program. U.S. Geological Survey Data Series 325.

  Prepared in cooperation with the California State Water Resources Control Board.
- Lofgren, B. E., and R. L. Ireland. 1973. Preliminary Investigation of Land Subsidence in the Sacramento Valley, California. U.S. Geological Survey Water Resources Division Open-File Report.
- Miller, R. E., J. H. Green, and G. H. Davis. 1971. Geology of the Compacting Deposits in the Los Banos-Kettleman City Subsidence Area, California. U.S. Geological Survey Professional Paper 497-E.
- Mitten, H. T., R. A. LeBlanc, and G. L. Bertoldi. 1970. Geology, Hydrology, and Quality of Water in the Madera Area, San Joaquin Valley, California. U.S. Geological Survey Water Resources Division Open-File Report.
- Page, R. W. 1986. Geology of the Fresh Groundwater Basin of the Central Valley, California, with Texture Maps and Sections. U.S. Geological Survey Professional Paper 1401-C.
- Poland, J. F., B. E. Lofgren, R. L. Ireland, and R. G. Pugh. 1975. Land Subsidence in the San Joaquin Valley, California, As of 1972 (Studies of Land Subsidence). U.S. Geological Survey Professional Paper 437-H.
- Reclamation. See U.S. Department of the Interior, Bureau of Reclamation.
- Shasta County Water Agency. 1998. Coordinated AB 3030 Groundwater Management Plan for the Redding Groundwater Basin. Redding, California. November.
- ———. 2007. Coordinated AB 3030 Groundwater Management Plan for the Redding Groundwater Basin. Redding, California. May.
- Thomasson, H. G., F. H. Olmsted Jr., and E. F. LeRoux. 1960. Geology, Water Resources and Usable Ground-Water Storage Capacity of Part of Solano County, California. U.S. Geological Survey Water-Supply Paper 1464.
- U.S. Department of the Interior, Bureau of Reclamation (Reclamation).
  1997. Central Valley Project Improvement Act Draft Programmatic
  Environmental Impact Statement. September.

- ——. 2011. San Joaquin River Restoration Program Draft Environmental Impact Statement/Environmental Impact Report.
- Williamson, A. K., D. E. Prudic, and L. A. Swain. 1989. Groundwater Flow in the Central Valley, California. U.S. Geological Survey Professional Paper 1401-D.
- WRIME, Inc. 2010. 2-3 Suisun-Fairfield Valley. Available at <a href="http://project.wrime.com/GWMP/GWB118\_Note.php?n=2-3">http://project.wrime.com/GWMP/GWB118\_Note.php?n=2-3</a>.

#### 7.4.12 Section 3.12, "Hazards and Hazardous Materials"

- ACMAD. See Alameda County Mosquito Abatement District.
- Alameda County Mosquito Abatement District (ACMAD). 2000. Mosquito Facts. Available at <a href="http://www.mosquitoes.org/downloads/MosqFacts.pdf">http://www.mosquitoes.org/downloads/MosqFacts.pdf</a>>. Accessed November 24, 2008.
- CAL FIRE. See California Department of Forestry and Fire Protection.
- California Department of Conservation (DOC). 2001. Oil, Gas, and Geothermal Fields in California, 2001. Division of Oil, Gas, and Geothermal Resources. Available at <ftp://ftp.consrv.ca.gov/pub/oil/maps/Map\_S-1.pdf>. Accessed October 1, 2010.
- ———. 2010. GIS and Well Data Locations. Available at <a href="http://www.conservation.ca.gov/dog/maps/Pages/goto\_welllocation.aspx">http://www.conservation.ca.gov/dog/maps/Pages/goto\_welllocation.aspx</a>. Accessed October 1, 2010.
- California Department of Forestry and Fire Protection (CDFFP). 2006. Fire Severity Zones in the state of California. Available at <a href="http://frap.fire.ca.gov/data/frapgisdata/select.asp">http://frap.fire.ca.gov/data/frapgisdata/select.asp</a>. Accessed August 24, 2010.
- California Department of Forestry and Fire Protection (CAL FIRE). 2010.
  California Fire Hazard Severity Zone Map Update Project.
  Available at
  <a href="http://www.fire.ca.gov/fire\_prevention/fire\_prevention\_wildland\_zones\_maps.php">http://www.fire.ca.gov/fire\_prevention/fire\_prevention\_wildland\_zones\_maps.php</a>>. Accessed August 2010.
- California Department of Public Health (DPH). 2008. Best Management Practices for Mosquito Control on California State Properties: Recommendations of the California Department of Public Health.

7-44 July 2012

- California Department of Toxic Substances Control (DTSC). 2010. Cortese List: Section 65962.5(a). Available at <a href="http://www.calepa.ca.gov/SiteCleanup/CorteseList/SectionA.htm#Facilities">http://www.calepa.ca.gov/SiteCleanup/CorteseList/SectionA.htm#Facilities</a>. Accessed August 16, 2010.
- California Department of Transportation (Caltrans). 2006. School point locations in the State of California. Available at <a href="http://www.dot.ca.gov/hq/tsip/gis/datalibrary/gisdatalibrary.html">http://www.dot.ca.gov/hq/tsip/gis/datalibrary/gisdatalibrary.html</a>. Accessed April 15, 2011.
- ———. 2008. Airport locations in the state of California. Available at <a href="http://www.dot.ca.gov/hq/tsip/gis/datalibrary/gisdatalibrary.html">http://www.dot.ca.gov/hq/tsip/gis/datalibrary/gisdatalibrary.html</a>. Accessed September 10, 2010.

Caltrans. See California Department of Transportation.

CDC. See Centers for Disease Control and Prevention.

CDFFP. See California Department of Forestry and Fire Protection.

Centers for Disease Control and Prevention (CDC). 2010. Questions and Answers: Insect Repellent Use and Safety. Available at <a href="http://www.cdc.gov/ncidod/dvbid/westnile/qa/">http://www.cdc.gov/ncidod/dvbid/westnile/qa/</a> insect\_repellent.htm>. Last updated February 25, 2010. Accessed February 15, 2012.

DOC. See California Department of Conservation.

DOT and USDA. *See* U.S. Department of Transportation and U.S. Department of Agriculture.

DPH. See California Department of Public Health.

DTSC. See California Department of Toxic Substances Control.

FAA. See Federal Aviation Administration.

Federal Aviation Administration (FAA). 2007. Advisory Circular: Hazardous Wildlife Attractants on or Near Airports. AC No. 150/5200-33B. U.S. Department of Transportation. Washington, D.C. August 28.

SAIC. See Science Applications International Corporation.

- Science Applications International Corporation (SAIC). 2010.

  Representation of historical Oil pipelines in the state of California.

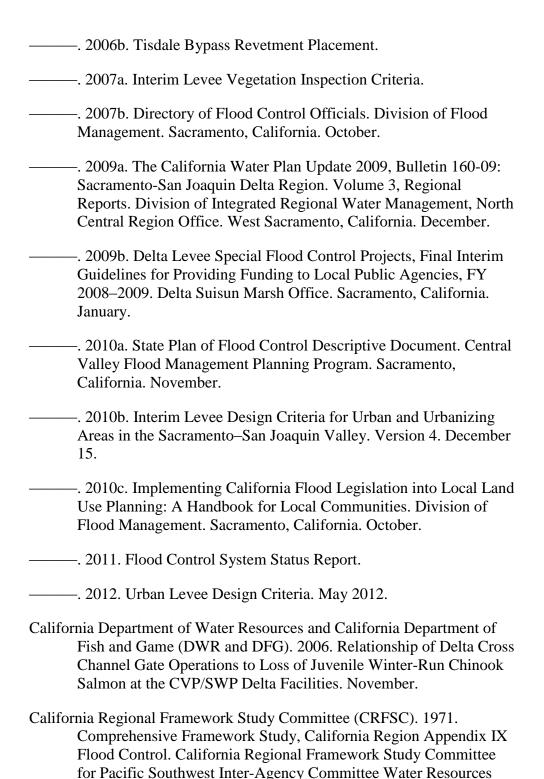
  November. Digitized by AECOM from source map provided by SAIC.
- U.S. Department of Transportation (DOT) and U.S. Department of Agriculture. 2005. Wildlife Hazard Management at Airports, a Manual for Airport Personnel. Second Edition. Prepared by E. C. Cleary and R. A. Dolbeer. Federal Aviation Administration Office of Airport Safety and Standards, Washington, D.C., and Animal & Plant Health Inspection Service, Wildlife Services, Airports Program, Sandusky, Ohio. July.
- U.S. Geological Survey (USGS). 2010. West Nile Virus: USA—Human. Available at <a href="http://diseasemaps.usgs.gov/wnv\_us\_human.html">http://diseasemaps.usgs.gov/wnv\_us\_human.html</a>>. Last modified November 30, 2010. Accessed July 28, 2011.
- USGS. See U.S. Geological Survey.
- Walton, W.E. 2003. Managing Mosquitoes in Surface-Flow Constructed Treatment Wetlands. Publication 8117. University of California Division of Agriculture & Natural Resources, Oakland, California.

#### 7.4.13 Section 3.13, "Hydrology"

- Bay Delta Conservation Plan (BDCP) Steering Committee. 2010. Bay Delta Conservation Plan. Working Draft.
- BDCP Steering Committee. *See* Bay Delta Conservation Plan Steering Committee.
- California Department of Parks and Recreation and U.S. Department of the Interior, Bureau of Reclamation (State Parks and Reclamation). 2007. Folsom Lake State Recreation Area and Folsom Powerhouse State Historic Park General Plan/Resource Management Plan. Volume 1, Preliminary General Plan and Resource Management Plan.
- California Department of Water Resources (DWR). 1999. Suisun Marsh Monitoring Program Reference Guide. Version 1. Environmental Services Office. November.
- ——. 2005. California Water Plan Update. Bulletin 160-05. Sacramento, California. December.

——. 2006a. Sediment Removal. Fremont Weir.

7-46 July 2012



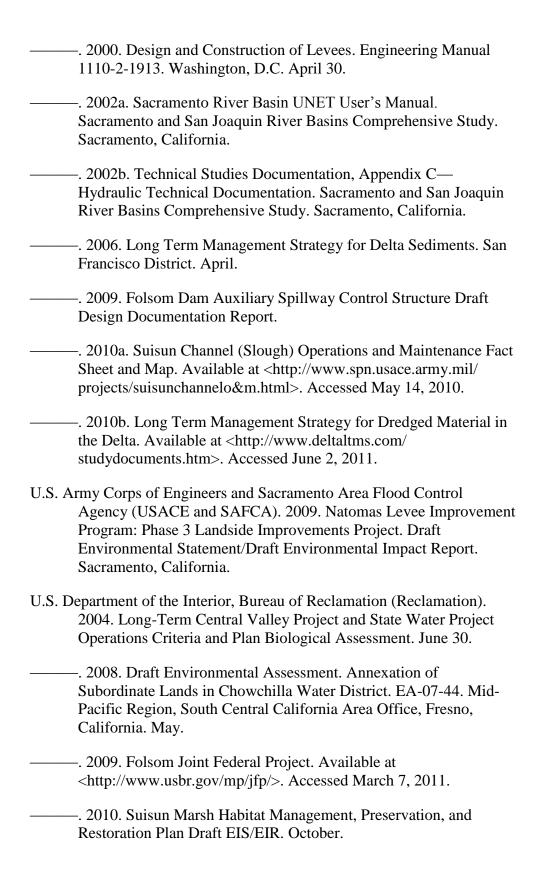
Coalition. See Sacramento Valley Water Quality Coalition.

Council.

- CRFSC. See California Regional Framework Study Committee.
- DWR. See California Department of Water Resources.
- DWR and DFG. *See* California Department of Water Resources and California Department of Fish and Game.
- East Bay Municipal Utility District (EBMUD). 2009. Draft Program Environmental Impact Report—Water Supply Management Program 2040. Oakland, California.
- East Bay Regional Park District (EBRPD). 2010. Geologic and Seismological Hazards and Geotechnical Engineering Study Report. Delta Science Center. Big Break Regional Shoreline. Oakland, California.
- EBMUD. See East Bay Municipal Utility District.
- EBRPD. See East Bay Regional Park District.
- Federal Emergency Management Agency (FEMA). 2003. Guidelines and Specifications for Flood Hazard Mapping Partners. Appendix H: Guidance for Mapping of Areas Protected by Levee Systems. Flood Hazard Mapping Program. April.
- ———. 2010. Map Modernizations. Available at <a href="http://www.fema.gov/plan/prevent/fhm/mm\_main.shtm">http://www.fema.gov/plan/prevent/fhm/mm\_main.shtm</a>>. Accessed May 26, 2010.
- FEMA. See Federal Emergency Management Agency.
- Fishery Foundation of California. 2004. Lower Calaveras River Chinook Salmon and Steelhead Life History Limiting Factors Analysis. First Year Report (Revised). Elk Grove, California. Prepared by Stillwater Sciences, Berkeley, California. September.
- National Committee on Levee Safety. 2009. Recommendations for a National Levee Safety Program: A Report to Congress from the National Committee on Levee Safety. Draft. January 15.
- Reclamation. See U.S. Department of the Interior, Bureau of Reclamation.
- Reclamation, USFWS, and DFG. *See* U.S. Department of the Interior, Bureau of Reclamation, U.S. Fish and Wildlife Service, and California Department of Fish and Game.

7-48 July 2012

- Sacramento Valley Water Quality Coalition (Coalition). 2004. Sacramento River Watershed Evaluation Report. Prepared by Pit River, Shasta-Tehama, Colusa Basin, Lake-Napa, Solano-Yolo, Upper Feather River/Upper Yuba River, Butte-Sutter-Yuba, Placer-Northern Sacramento, El Dorado, and Sacramento-Amador Subwatershed Groups; Northern California Water Association, Sacramento, California; Ducks Unlimited Inc., Western Regional Office, Rancho Cordova, California; and Coalition for Urban/Rural Environmental Stewardship, Sacramento, California. Principal Scientist Lenwood Hall, Aquatic Toxicologist, University of Maryland. April 1.
- San Joaquin River Group Authority (SJRGA). 1999. Meeting Flow Objectives for the San Joaquin River Agreement 1999–2010. Final Environmental Impact Statement and Environmental Impact Report. Available at <a href="http://www.sjrg.org/EIR/contents.htm">http://www.sjrg.org/EIR/contents.htm</a>. Accessed September 3, 2010.
- SJRGA. See San Joaquin River Group Authority.
- State of California. 2010. Proposition 1E Overview. Bond Accountability. Available at <a href="http://bondaccountability.resources.ca.gov/p1e.aspx">http://bondaccountability.resources.ca.gov/p1e.aspx</a>. Accessed December 17, 2010.
- State Parks and Reclamation. *See* California Department of Parks and Recreation and U.S. Department of the Interior, Bureau of Reclamation.
- Stockton East Water District (SEWD). 2011. History. Available at <a href="http://www.sewd.net/history.htm">http://www.sewd.net/history.htm</a>. Accessed July 21, 2011.
- Tully and Young. 2007. Water Supply and Water Quality. Context Memorandum Prepared for the Delta Vision Blue Ribbon Task Force.
- USACE. See U.S. Army Corps of Engineers.
- USACE and SAFCA. *See* U.S. Army Corps of Engineers and Sacramento Area Flood Control Agency.
- U.S. Army Corps of Engineers (USACE). 1997. UNET: One-Dimensional Unsteady Flow Through a Full Network of Open Channels User's Manual. Version 4.0.
- ———. 1999. Post-Flood Assessment for 1983, 1986, 1995, and 1997, Central Valley, California. Sacramento District. Sacramento, California.



7-50 July 2012

- 2011. San Joaquin River Restoration Program Programmatic
   Environmental Impact Statement/Report. Appendix H Modeling.
- U.S. Department of the Interior, Bureau of Reclamation, U.S. Fish and Wildlife Service, and California Department of Fish and Game (Reclamation, USFWS, and DFG). 2010. Suisun Marsh Habitat Management, Preservation, and Restoration Plan Draft Environmental Impact Statement/Environmental Impact Report. Volume I: Main Report. October.
- U.S. Geological Survey (USGS). 2002. Hydrology and Chemistry of Floodwaters in the Yolo Bypass, Sacramento River System, California, During 2000. Water Resources Investigations Report 02-4202. September.

USGS. See U.S. Geological Survey.

#### 7.4.14 Section 3.14, "Land Use and Planning"

- AECOM. 2011a. City of Merced existing (2011) land uses. Adapted from zoning data provided by City of Merced Planning Division via Merced County Associations of Governments GIS. Available at <www.mcaggis.com/>. Accessed January 12, 2012.
- ———. 2011b. Merced County existing (2011) land uses in the vicinity of the City of Merced. Digitized using National Agriculture Imagery Program imagery (2010). Available at <a href="https://www.fsa.usda.gov/FSA/apfoapp?area=home&subject=prog&topic=nai">www.fsa.usda.gov/FSA/apfoapp?area=home&subject=prog&topic=nai</a>. Accessed January 12, 2012.
- ———. 2011c. Sacramento County existing (2011) land uses in the vicinity of Rio Linda. Digitized using National Agriculture Imagery Program imagery (2010). Available at <www.fsa.usda.gov/FSA/apfoapp?area=home&subject=prog&topic =nai>. Accessed January 12, 2012.
- ———. 2011d. Sacramento County existing (2011) land uses in the vicinity of Mather and South Sacramento. Digitized using National Agriculture Imagery Program imagery (2010). Available at <www.fsa.usda.gov/FSA/apfoapp?area=home&subject=prog&topic =nai>. Accessed January 12, 2012.

-. 2012. Existing (2011) land uses in the vicinity of the City of Ripon and City of Ripon existing (2011) land uses. Zoning data provided by City of Ripon Planning Department adapted. Digitized using National Agriculture Imagery Program imagery (2010). Available <www.fsa.usda.gov/FSA/apfoapp?area=home&subject=prog&topic</p> =nai>. Accessed January 12, 2012. CALFED. See CALFED Bay-Delta Program. CALFED Bay-Delta Program (CALFED). 2000. CALFED Bay-Delta Program Final Programmatic Environmental Impact Statement/Environmental Impact Report. July. California Department of Fish and Game (DFG). 2007. California State game refuges as defined by DFG. December. Available from DFG Biogeographic Data Branch at <a href="http://www.dfg.ca.gov/biogeodata/gis/clearinghouse.asp">http://www.dfg.ca.gov/biogeodata/gis/clearinghouse.asp</a>. Downloaded September 10, 2010. -. 2009. GIS data of DFG-owned lands in the state of California. February. Available at <a href="http://ftp.dfg.ca.gov/Public/Wildlife">http://ftp.dfg.ca.gov/Public/Wildlife</a> Branch/DFG Lands/>. Downloaded September 10, 2010. California Department of Water Resources (DWR). 1995. Sacramento–San Joaquin Delta Atlas. Sacramento, California. August. ——. 2009. California Water Plan Update 2009, Pre-final Draft, Regional Reports. October. 2010. Implementing California Flood Legislation into Local Land Use Planning: A Handbook for Local Communities. October. ———. 2011. Land uses for the State of California. Adapted by MWH Global. Received by AECOM in January 2012.

California Resources Agency (CRA). 2007. Public, Conservation, and Trust Land Ownership for the State of California. Available at <a href="http://atlas.ca.gov/download.html#/casil/planning/landOwnership">http://atlas.ca.gov/download.html#/casil/planning/landOwnership</a>. Accessed September 10, 2010.

CRA. See California Resources Agency.

City of Merced. 2011. City of Merced city limits boundary, City of Merced General Plan 2015 Land Uses, and City of Merced Sphere of

7-52 July 2012

- Inluence (SOI) boundary. Provided by City of Merced Planning Division via Merced County Associations of Governments GIS. Available at <www.mcaggis.com/>. Accessed January 12, 2012.
- City of Ripon. 2011. City of Ripon Sphere of Influence (SOI) boundary, City of Ripon General Plan 2040 Primary Urban Area, City of Ripon City Limits boundary, and City of Ripon General Plan 2040 Land Uses. Adapted from City of Ripon General Plan 2040. Available at <a href="https://www.cityofripon.org/Government/GeneralPlan2040/GeneralPlan2040.html">www.cityofripon.org/Government/GeneralPlan2040/GeneralPlan2040.html</a>>. Accessed January 12, 2012.
- County of Merced. 2010. Merced County General Plan Land Uses in the vicinity of the City of Merced. Adapted from Merced County General Plan 2030 Land Use diagram:

  <www.co.merced.ca.us/index.aspx?NID=100>. Accessed January 12, 2012.
- Delta Protection Commission (DPC). 2010. Land Use and Resource Management Plan for the Primary Zone of the Delta. Initially adopted February 23, 1995. Update approved by California Office of Administrative Law October 7, 2010; effective November 6, 2010. Walnut Grove, California.
- DFG. See California Department of Fish and Game.
- DPC. See Delta Protection Commission.
- DWR. See California Department of Water Resources.
- Federal Emergency Management Agency. (FEMA) 1996. Q3 Flood Data for Sacramento County, California. Available at <a href="http://www.fema.gov/hazard/map/q3.shtm">http://www.fema.gov/hazard/map/q3.shtm</a>. Accessed January 2012.
- FEMA. See Federal Emergency Management Agency.
- GreenInfo Network. 2010 (June). California Protected Areas Database (CPAD). Protected Areas in the State of California. Available at <a href="http://atlas.ca.gov/download.html#/casil/planning/landOwnership">http://atlas.ca.gov/download.html#/casil/planning/landOwnership</a>. Accessed September 10, 2010.

- Mount, J.F. 1995. California Rivers and Streams: The Conflict between Fluvial Processes and Land Use. University of California Press. Berkeley, California.
- Reclamation and DWR. *See* U.S. Department of the Interior, U.S. Bureau of Reclamation and California Department of Water Resources.
- Reclamation, USFWS, and DFG. *See* U.S. Department of the Interior, Bureau of Reclamation, U.S. Fish and Wildlife Service, and California Department of Fish and Game.
- SACOG. See Sacramento Area Council of Governments.
- Sacramento Area Council of Governments (SACOG). 2004. City boundaries and Urban Services Boundary. Available at <a href="http://www.sacog.org/mapping">http://www.sacog.org/mapping</a>. Accessed January 12, 2012.
- Sacramento Area Flood Control Agency (SAFCA). 2007 (September).

  Draft Environmental Impact Report for the Natoms Levee
  Improvement Program Landside Improvements Project.
  Sacramento, California. September. Available at
  <a href="http://www.safca.org/Programs\_Natomas.html">http://www.safca.org/Programs\_Natomas.html</a> >. Accessed
  January 9, 2012.
- Sacramento County. 2011. General Plan 2030 land use designations. Available at <a href="http://www.sacgis.org/gis\_gisdata.aspx">http://www.sacgis.org/gis\_gisdata.aspx</a>. Accessed January 12, 2012.
- SAFCA. See Sacramento Area Flood Control Agency.
- Three Rivers Levee Improvement Authority (TRLIA). 2004a. Bear River and Western Pacific Interceptor Canal Levee Improvements Project Final Environmental Impact Report. State Clearinghouse No. 2004032118. Marysville, California. Prepared by Jones & Stokes, Sacramento, California. November.
- 2004b. Initial Study for the Yuba River Levee Repair Project.
   Marysville, California. Prepared by Jones & Stokes, Sacramento,
   California. August.
- ———. 2006. Feather River Levee Repair Project Draft Environmental Impact Report. Marysville, California. Prepared by EDAW, Sacramento, California. August.

7-54 July 2012

- ———. 2010. Draft Initial Study/Mitigated Negative Declaration for the Upper Yuba Levee Improvement Project (Simpson Lane to the Goldfields), Yuba County, California. Marysville, California. February.
- TRLIA. See Three Rivers Levee Improvement Authority.
- USACE and Reclamation Board. *See* U.S. Army Corps of Engineers and The Reclamation Board.
- USACE and SAFCA. See U.S. Army Corps of Engineers and Sacramento Area Flood Control Agency.
- USACE and WSAFCA. *See* U.S. Army Corps of Engineers and West Sacramento Area Flood Control Agency.
- U.S. Army Corps of Engineers and Sacramento Area Flood Control Agency. 2007. Natomas Levee Improvement Program: Phase 2 Landside Improvements Project. Draft Environmental Statement/Draft Environmental Impact Report. State Clearinghouse #2007062016. Prepared with assistance from AECOM, Inc., Sacramento, California. September.
- U.S. Army Corps of Engineers and The Reclamation Board (USACE and Reclamation Board). 2002. Sacramento and San Joaquin River Basins California Comprehensive Study, Interim Report. Sacramento, California.
- U.S. Army Corps of Engineers and West Sacramento Area Flood Control Agency (USACE and WSAFCA). 2011. Final West Sacramento Levee Improvements Program CHP Academy and the Rivers Early Implementation Projects 408 Permission Final Environmental Impact Statement/Environmental Impact Report. Sacramento and West Sacramento, California. Prepared by ICF International, Sacramento, California. February.
- U.S. Department of the Interior, Bureau of Reclamation, and California Department of Water Resources (Reclamation and DWR). 2011. San Joaquin River Restoration Program Draft Environmental Impact Statement/Environmental Impact Report. State Clearinghouse #2007081125. Prepared with assistance from AECOM, Inc., Sacramento, California. April.

- U.S. Department of the Interior, Bureau of Reclamation, U.S. Fish and Wildlife Service, and California Department of Fish and Game (Reclamation et al.). 2010. Suisun Marsh Habitat Management, Preservation, and Restoration Plan Draft Environmental Impact Statement/Environmental Impact Report. State Clearinghouse #2003112039. Sacramento and Napa, California. Prepared with assistance from ICF International, Sacramento, California. October.
- U.S. Fish and Wildlife Service (USFWS). 2009. Modoc National Wildlife Refuge. Pacific Southwest Region, Alturas, California. Available at <a href="http://www.fws.gov/modoc/">http://www.fws.gov/modoc/</a>. Last updated April 20, 2009. Accessed December 21, 2011.
- ———. 2011a. Sutter National Wildlife Refuge. Sacramento National Wildlife Refuge Complex, Pacific Southwest Region, Willows, California. Available at <a href="http://www.fws.gov/sacramentovalleyrefuges/r\_sutter.html">http://www.fws.gov/sacramentovalleyrefuges/r\_sutter.html</a>. Last updated June 30, 2011. Accessed December 21, 2011.
- ———. 2011b. Colusa National Wildlife Refuge. Sacramento National Wildlife Refuge Complex, Pacific Southwest Region, Willows, California. Available at
  - <a href="http://www.fws.gov/sacramentovalleyrefuges/r\_colusa.html">http://www.fws.gov/sacramentovalleyrefuges/r\_colusa.html</a>. Last updated October 27, 2011. Accessed December 21, 2011.
- ———. 2011c. Delevan National Wildlife Refuge. Sacramento National Wildlife Refuge Complex, Pacific Southwest Region, Willows, California. Available at
  - <a href="http://www.fws.gov/sacramentovalleyrefuges/r\_delevan.html">http://www.fws.gov/sacramentovalleyrefuges/r\_delevan.html</a>. Last updated June 30, 2011. Accessed December 21, 2011.
- ———. 2011d. Sacramento River National Wildlife Refuge. Sacramento National Wildlife Refuge Complex, Pacific Southwest Region, Willows, California. Available at
  - <a href="http://www.fws.gov/sacramentovalleyrefuges/r\_sacriver.html">http://www.fws.gov/sacramentovalleyrefuges/r\_sacriver.html</a>>. Last updated November 14, 2011. Accessed December 21, 2011.
- 2011e. Sacramento National Wildlife Refuge. Sacramento National Wildlife Refuge Complex, Pacific Southwest Region, Willows, California. Available at
  - <a href="http://www.fws.gov/sacramentovalleyrefuges/r\_sac.html">http://www.fws.gov/sacramentovalleyrefuges/r\_sac.html</a>. Accessed December 21, 2011.
- ———. 2011f. Stone Lakes National Wildlife Refuge. California and Nevada Region. Available at

7-56 July 2012

<a href="http://fws.gov/stonelakes/history.htm">http://fws.gov/stonelakes/history.htm</a>. Last updated March 24, 2011. Accessed December 21, 2011. -. 2011g. Sacramento National Wildlife Refuge Complex. Pacific Southwest Region. Available at <a href="http://www.fws.gov/sacramentovalleyrefuges/index.html">http://www.fws.gov/sacramentovalleyrefuges/index.html</a>. Last updated December 21, 2011. Accessed December 21, 2011. YCWA. See Yuba County Water Agency. Yuba County Water Agency (YCWA). 2003. Draft Environmental Impact Report for the Yuba-Feather Supplemental Flood Control Project. State Clearinghouse No. 2001072062. Marysville, California. Prepared by EDAW, Jones & Stokes, and Flood Control Study Team. October. 7.4.15 Section 3.15, "Noise" Bolt, Beranek, and Newman. 1981. Noise Control for Buildings and Manufacturing Plants. Cambridge, Massachusetts. California Department of Conservation (DOC). 2006. Aggregate Mine Locations in the State of California. Available at <a href="http://www.dot.ca.gov/hq/tsip/gis/datalibrary/gisdatalibrary.html">http://www.dot.ca.gov/hq/tsip/gis/datalibrary/gisdatalibrary.html</a>>. Accessed September 10, 2010. California Department of Transportation (Caltrans). 2002. California Airport Land Use Planning Handbook. Division of Aeronautics. January. -. 2004. Transportation and Construction Induced Vibration Guidance Manual. Prepared by Jones & Stokes. June.

-. 2006. GIS Data Library: GIS Layer for Aggregate Mines. June. Available at <a href="http://www.dot.ca.gov/hq/tsip/gis/datalibrary/gisdatalibrary.html#agmine">http://www.dot.ca.gov/hq/tsip/gis/datalibrary/gisdatalibrary.html#agmine</a>>. Accessed August 23, 2010.

-. 2008. GIS Data Library: GIS Layer for Airports. April. Available

gisdatalibrary.html#airport>. Accessed August 23, 2010.

—. 2009. Technical Noise Supplement. Sacramento, California.

at <www.dot.ca.gov/hq/tsip/gis/datalibrary/

Prepared by ICF Jones & Stokes. November.

- ———. 2010. GIS Data Library: GIS Layer for Railroad Lines. September. Available at <www.dot.ca.gov/hq/tsip/gis/datalibrary/gis/datalibrary.html#rail>. Accessed August 23, 2010.
- California Resources Agency. 2004. General Plan Land Use designations for the State of California. Created in collaboration with University of California Davis, Information Center for the Environment. Available at <a href="http://atlas.ca.gov/download.html#/casil/planning/planningAndDevelopment">http://atlas.ca.gov/download.html#/casil/planning/planningAndDevelopment</a>. Accessed September 10, 2010.

Caltrans. See California Department of Transportation.

CRA. See California Resources Agency.

DOC. See California Department of Conservation.

- Egan, M. D. 1988. Architectural Acoustics. *Based on Concepts in Architectural Acoustics* (1972). McGraw-Hill, Inc., New York.
- Federal Highway Administration (FHWA). 2006. FHWA Roadway Construction Noise Model User's Guide. Final Report. FHWA-HEP-05-054, DOT-VNTSC-FHWA-05-01. Washington, D.C. January.
- Federal Interagency Committee on Noise (FICON). 1992. Federal Agency Review of Selected Airport Noise Analysis Issues. August.
- Federal Transit Administration (FTA). 2006. Transit Noise and Vibration Impact Assessment. Washington, D.C. Prepared by Harris Miller Miller & Hanson Inc., Burlington, Massachusetts. May.

FHWA. See Federal Highway Administration.

FICON. See Federal Interagency Committee on Noise.

FTA. See Federal Transit Administration.

- Governor's Office of Planning and Research (OPR). 2003. State of California General Plan Guidelines 2003. October.
- Illingworth and Rodkin Inc. (2003). Noise Assessment for Shamrock Facility on Landing Way, Petaluma, CA. November 13. Cited in SCPRMD 2008.

OPR. See Governor's Office of Planning and Research.

7-58 July 2012

- SCPRMD. *See* Sonoma County Permit & Resource Management Department.
- Sonoma County Permit & Resource Management Department (SCPRMD). 2008. Dutra Haystack Landing Asphalt & Recycling Facility Environmental Impact Report. 2008. January. Santa Rosa, California.

# 7.4.16 Section 3.16, "Population, Employment, and Housing"

- California Department of Finance (DOF). 2007. Population Projections by Race/Ethnicity for California and Its Counties 2000–2050. Sacramento, California. July. Available at <a href="http://www.dof.ca.gov/research/demographic/reports/projections/p-1/">http://www.dof.ca.gov/research/demographic/reports/projections/p-1/</a>. Accessed August 16, 2010.
- ———. 2009a. E-5 Population with Housing Estimates for Cities, Counties and the State, 2001–2009, with 2000 Benchmark. Sacramento, California. May. Available at <a href="http://www.dof.ca.gov/research/demographic/reports/view.php#objCollapsiblePanelEstimatesAnchor/">http://www.dof.ca.gov/research/demographic/reports/view.php#objCollapsiblePanelEstimatesAnchor/</a>. Accessed August 25, 2010.
- ———. 2009b. The Great Recession of 2008. *In* California Economic Indicators, September–October 2009. Sacramento, California.
- ———. 2010a. E-1 Population Estimates for Cities, Counties and the State with Annual Percent Change—January 1, 2009 and 2010.

  Sacramento, California. May. Available at <a href="http://www.dof.ca.gov/research/demographic/reports/estimates/e-1/2009-10/">http://www.dof.ca.gov/research/demographic/reports/estimates/e-1/2009-10/</a>. Accessed August 16, 2010.
- ———. 2010b. E-5 Population and Housing Estimates for Cities, Counties and the State, 2001–2010, with 2000 Benchmark. May. Available at <a href="http://www.dof.ca.gov/research/demographic/reports/estimates/e-5/2001-10/documents/E-5\_2010.xls">http://www.dof.ca.gov/research/demographic/reports/estimates/e-5/2001-10/documents/E-5\_2010.xls</a>. Accessed in November 2011.
- ———. 2011. How Does California Stack Up? *In* California Economic Indicators, July–August 2011. Sacramento, California.
- California Department of Housing and Community Development (HCD). 2011. Division of Housing Policy Development. Available at <a href="http://www.hcd.ca.gov/hpd/">http://www.hcd.ca.gov/hpd/</a>>. Accessed March 16, 2011.

- California Employment Development Department (EDD). 2010a. Employment by Industry Data, Historical Annual Average Data, All Areas. Online database available at <a href="http://www.labormarketinfo.edd.ca.gov/?pageid=166">http://www.labormarketinfo.edd.ca.gov/?pageid=166</a>>. Accessed August 25, 2010.
- ———. 2010b. Labor Force and Unemployment Data, Seasonally-Adjusted Labor Force Data: Monthly 1990–Current. Online database available at <a href="http://www.labormarketinfo.edd.ca.gov/?pageid=164">http://www.labormarketinfo.edd.ca.gov/?pageid=164</a>>. Accessed August 25, 2010.
- DOF. See California Department of Finance.
- EDD. See California Employment Development Department.
- Federal Emergency Management Agency (FEMA). 2010. FEMA Flood Hazard floodplain mapping for the state of California. Available at <a href="http://www.msc.fema.gov/webapp/wcs/stores/servlet/FemaWelcomeView?storeId=10001&catalogId=10001&langId=-1">http://www.msc.fema.gov/webapp/wcs/stores/servlet/FemaWelcomeView?storeId=10001&catalogId=10001&langId=-1</a>. Accessed May 5, 2011.
- FEMA. See Federal Emergency Management Agency.
- HCD. *See* California Department of Housing and Community Development.
- U.S. Census Bureau. 2000a. Census 2000 Summary File 1 (SF1) 100-Percent Data. Online database available at <a href="http://factfinder2.census.gov/faces/nav/jsf/pages/index.xhtml">http://factfinder2.census.gov/faces/nav/jsf/pages/index.xhtml</a>. Accessed August 25, 2010.
- ———. 2000b. Labor Force and Unemployment Data, Seasonally-Adjusted Labor Force Data: Monthly 1990–Current. Online database available at <a href="http://www.labormarketinfo.edd.ca.gov/?pageid=164">http://www.labormarketinfo.edd.ca.gov/?pageid=164</a>>. Accessed August 25, 2010.
- ——. 2011. 2010 SF1 100% Data; P1. Available at <a href="http://factfinder2.census.gov/faces/nav/jsf/pages/index.xhtml">http://factfinder2.census.gov/faces/nav/jsf/pages/index.xhtml</a>.

#### 7.4.17 Section 3.17, "Public Services"

BLM. See U.S. Bureau of Land Management.

CalEMA. See California Emergency Management Agency.

CAL FIRE. See California Department of Forestry and Fire Protection.

7-60 July 2012

- California Department of Boating and Waterways (DBW). 2007. 2007 California Boating Safety Report. Prepared by the Boating and Waterways Commission. Sacramento, California. Available at <a href="http://www.dbw.ca.gov/Reports/BSRs/2007/Default.aspx">http://www.dbw.ca.gov/Reports/BSRs/2007/Default.aspx</a>. Accessed August 31, 2010.
- California Department of Fish and Game (DFG). 2010. Law Enforcement Division: Enforcement Districts. Available at <a href="http://www.dfg.ca.gov/enforcement/districts/">http://www.dfg.ca.gov/enforcement/districts/</a>. Accessed August 13, 2010.
- California Department of Forestry and Fire Protection (CAL FIRE). 2010a. Fire Protection Responsibility Map. Available at <a href="http://www.fs.fed.us/r5/rsl/projects/gis/data/calcovs/DirectProtectionAreas09\_1.html">http://www.fs.fed.us/r5/rsl/projects/gis/data/calcovs/DirectProtectionAreas09\_1.html</a>>. Accessed August 30, 2010.
- ———. 2010b. Counties with Cooperative Fire Protection Agreements with CAL FIRE. Available at <a href="http://www.fire.ca.gov/fire\_protection/fire\_protection\_coop\_efforts\_localgov\_counties.php">http://www.fire.ca.gov/fire\_protection/fire\_protection\_coop\_efforts\_localgov\_counties.php</a>>. Accessed August 30, 2010.
- California Emergency Management Agency (CalEMA). 2010. Maps of Administrative Regions: Inland, Coastal, and Southern. Available at <a href="http://www.oes.ca.gov/WebPage/oeswebsite.nsf/Content/1839F43">http://www.oes.ca.gov/WebPage/oeswebsite.nsf/Content/1839F43</a> 35EAC5111882573FC00689BB6?OpenDocument>. Accessed August 2010.
- DBW. See California Department of Boating and Waterways.
- DFG. See California Department of Fish and Game.
- National Park Service (NPS). 2006. Park Rangers. Available at <a href="http://www.nps.gov/personnel/rangers.htm">http://www.nps.gov/personnel/rangers.htm</a>. Last updated October 18, 2006. Accessed August 27, 2010.
- NPS. See National Park Service.
- San Joaquin County Sheriff's Department. 2010. Boating Safety. Available at <a href="http://www.co.san-joaquin.ca.us/sheriff/patboat.htm">http://www.co.san-joaquin.ca.us/sheriff/patboat.htm</a>. Accessed August 13, 2010.
- State of California. 2010. About California: Locate Colleges in California on the Map. Available at <a href="http://www.ca.gov/About/Maps/CollegeMap.html">http://www.ca.gov/About/Maps/CollegeMap.html</a>. Accessed August 31, 2010.

U.S. Bureau of Land Management (BLM). 2010. Law Enforcement. Available at <a href="http://www.blm.gov/wo/st/en/prog/more/law">http://www.blm.gov/wo/st/en/prog/more/law</a> enforcement.html>. Last updated August 19, 2010. Accessed August 27, 2010. 7.4.18 Section 3.18, "Recreation" American Whitewater. 2010a. Stanislaus River—Goodwin Dam to Knights Ferry (Goodwin Canyon). Available at <a href="http://www.americanwhitewater.org/content/River/detail/id/300/">http://www.americanwhitewater.org/content/River/detail/id/300/>. Accessed August 25, 2010. 2010b. Tuolumne River Below LaGrange. Available at <a href="http://www.americanwhitewater.org/content/River/detail/id/5041/">http://www.americanwhitewater.org/content/River/detail/id/5041/</a> >. Accessed August 24, 2010. -. 2010c. Merced River—Merced Falls to Snelling Diversion Dam. Available at <a href="http://www.americanwhitewater.org/content/River/detail/id/6344/">http://www.americanwhitewater.org/content/River/detail/id/6344/</a> >. Accessed August 24, 2010. AnglerNet. 2010. About the Lake Web site (Clear Lake description). Available at <a href="http://www.anglernet.com/web/lakes/clrlake/clrdscr.htm">http://www.anglernet.com/web/lakes/clrlake/clrdscr.htm</a>. Accessed August 30, 2010. Bacher, D. 2008. Calaveras River Offer Tail Water Wild Rainbows. Article published online in The Fish Sniffer, January 29, 2008. Available at <a href="http://www.fishsniffer.com/dbacher/080129calaveras.html">http://www.fishsniffer.com/dbacher/080129calaveras.html</a>. Accessed August 24, 2010. California Creeks. 2010. Cache Creek near Esparto Web site. Available at <a href="http://cacreeks.com/cache.htm">http://cacreeks.com/cache.htm</a>. Accessed August 23, 2010. California Department of Boating and Waterways (DBW). 2003. Sacramento–San Joaquin Delta Boating Needs Assessment 2000– 2020. Sacramento, California. -. 2007. 2007 California Boating Safety Report. Prepared by the Boating and Waterways Commission. Sacramento, California.

Available at <a href="http://www.dbw.ca.gov/Reports/BSRs/2007/">http://www.dbw.ca.gov/Reports/BSRs/2007/</a>

-. 2010. ABC's of California Boating Law. Boating and Waterways

7-62 July 2012

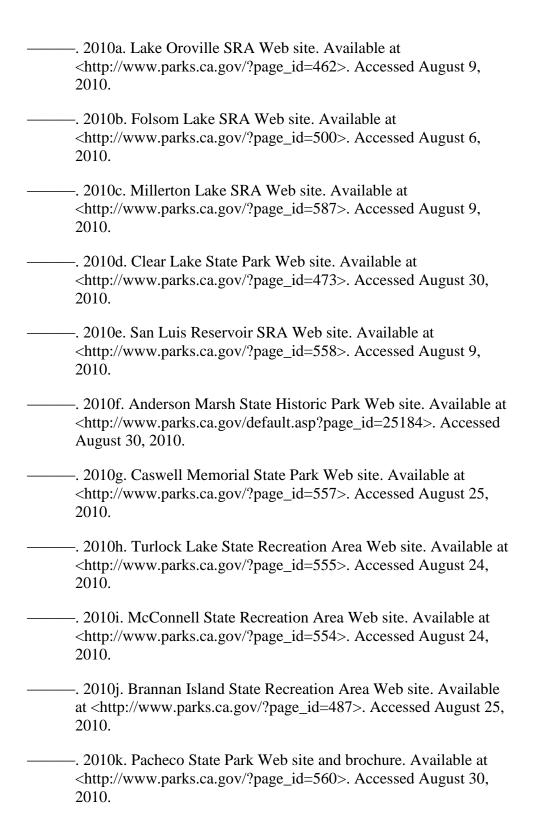
Commission, Sacramento, California.

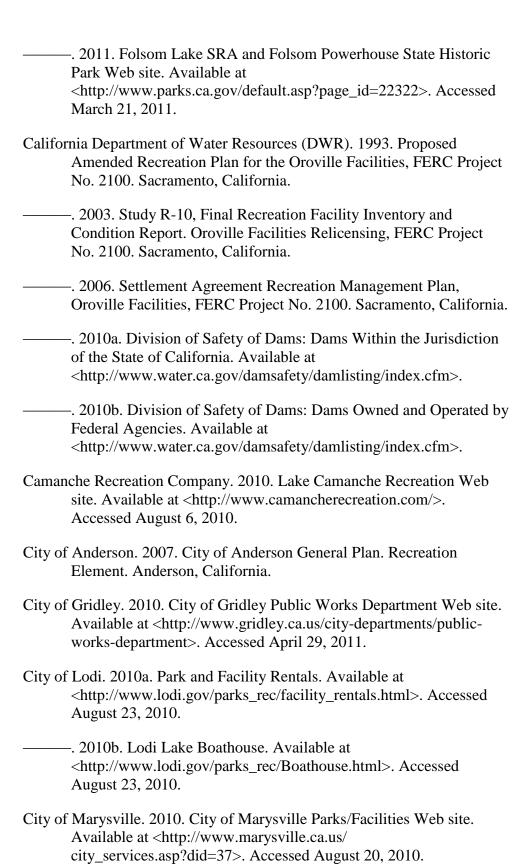
Default.aspx>. Accessed August 31, 2010.





7-64 July 2012





7-66 July 2012

- City of Modesto. 2010. Parks, Recreation, and Neighborhoods Department: Parks Planning and Development Projects Web site. Available at <a href="http://www.modestogov.com/prnd/parks/planning/projects.asp">http://www.modestogov.com/prnd/parks/planning/projects.asp</a>. Accessed August 24, 2010.
- City of Redding. 2000. City of Redding 2000–2020 General Plan.

  Recreation Element. Adopted by the City Council October 3, 2000.

  Development Services Department. Redding, California.
- ———. 2004. Parks, Trails, and Open Space Master Plan. Redding, California.
- City of Stockton. 2010. Bike and Jogging Paths Web site. Available at <a href="http://www.stocktongov.com/parks/otherfacilities/bikeandjogging.cfm">http://www.stocktongov.com/parks/otherfacilities/bikeandjogging.cfm</a>>. Accessed August 26, 2010.
- Clear Lake Chamber of Commerce. 2010. Business Directory,
  Accommodation and Lodging Web site. Available at
  <a href="http://www.clearlakechamber.com/index.php?option=com\_mtree-task=listcats&cat\_id=372&Itemid=2">http://www.clearlakechamber.com/index.php?option=com\_mtree-task=listcats&cat\_id=372&Itemid=2</a>. Accessed August 30, 2010.
- Costello, M. 2010. Fly Fishing the Northern California Rivers and Delta Web site. Available at <a href="http://www.fishtrips.net/gt\_mokelumne\_float.htm">http://www.fishtrips.net/gt\_mokelumne\_float.htm</a>. Accessed August 20, 2010.
- DBW. See California Department of Boating and Waterways.
- Delta Protection Commission (DPC). 1997. Inventory of Recreation Facilities. Available at <a href="http://www.delta.ca.gov/recreation\_inventory.htm">http://www.delta.ca.gov/recreation\_inventory.htm</a>. Accessed August 25, 2010.
- ———. 2010. Draft Land Use and Resource Management Plan for the Primary Zone of the Delta. Adopted by the Delta Protection Commission February 25, 2010. Sacramento, California.
- Devine, John, P.E. Senior Vice President. HDR|DTA, Portland, Maine. April 7 and April 9, 2011—e-mails to Jim Vogel of AECOM regarding Don Pedro Recreation Agency rules and regulations for recreation use at Don Pedro Lake and lack of a recreation management plan for the Don Pedro Project.
- DFG. See California Department of Fish and Game.

Don Pedro Recreation Agency. 2010a. Don Pedro Lake Web site. Available at <a href="http://www.donpedrolake.com/index.htm">http://www.donpedrolake.com/index.htm</a>. Accessed August 6, 2010. — 2010b. Don Pedro Recreation Agency Rules and Regulations. Adopted August 3, 1999; amended August 31, 2010. DPC. See Delta Protection Commission. DWR. See California Department of Water Resources. East Bay Municipal Utility District (EBMUD). 2008. Mokelumne Watershed Master Plan. Oakland, California. -. 2009. Summary Report of Recreational Use and Demand, Lower Mokelumne River Project, FERC No. 2916, and submittal letter to FERC. Submitted May 1, 2009. -. 2010a. Camanche Recreation Area Web site. Available at <a href="http://www.ebmud.com/recreation/camanche-recreation-area">http://www.ebmud.com/recreation/camanche-recreation-area</a>. Accessed August 19, 2010. -. 2010b. Pardee Recreation Area Web site. Available at <a href="http://www.ebmud.com/recreation/pardee-recreation-area">http://www.ebmud.com/recreation/pardee-recreation-area</a>. Accessed August 19, 2010. -. 2010c. Mokelumne River Day Use Area Web site. Available at <a href="http://www.ebmud.com/services/recreation/sierra/">http://www.ebmud.com/services/recreation/sierra/</a> mokelumne\_day\_use/default.htm>. Accessed August 23, 2010. EBMUD. See East Bay Municipal Utility District. EDAW. 2005. Lower Putah Creek Watershed Management Action Plan— Phase I Resource Assessments. Sacramento, California. Emerald Cove Marina. 2010. Bullards Bar Reservoir Web site. Available at <a href="http://www.bullardsbar.com/">http://www.bullardsbar.com/</a>>. Accessed August 6, 2010. Feather River Recreation and Park District (FRRPD). 2010. Parks Web site. Available at <a href="http://www.frrpd.com/Parks.html">http://www.frrpd.com/Parks.html</a>. Accessed August 20, 2010. FRRPD. See Feather River Recreation and Park District. Glenn County RCD. See Glenn County Resource Conservation District.

7-68 July 2012

- Glenn County Resource Conservation District (Glenn County RCD). 2010. Lower Stony Creek Watershed Restoration Plan. Willows, California.
- Graefe, A. R., J. D. Absher, Y. J. Ye, and G. Nyaupane. 2005. Shasta and Trinity Lakes Boating Carrying Capacity Study. Research Work Unit 4902 Technical Report. U.S. Forest Service, Pacific Southwest Research Station. Riverside, California.
- Konocti Harbor. 2010. Konocti Harbor Resort and Spa—2009 Bass Tournaments on Clear Lake Web site. Available at <a href="http://www.konoctiharbor.com/konocti-events/bass-fishing-tournaments.cfm">http://www.konoctiharbor.com/konocti-events/bass-fishing-tournaments.cfm</a>. Accessed August 30, 2010.
- Konocti Trails. 2010. Cache Creek Dam Water Trail Web site. Available at <a href="http://www.konoctitrails.com/wt3-cache-creek-to-the-dam">http://www.konoctitrails.com/wt3-cache-creek-to-the-dam</a>. Accessed August 30, 2010.
- Lake Tulloch Resort. 2010. Lake Tulloch Resort Web site. Available at <a href="http://www.laketullochresort.net/">http://www.laketullochresort.net/</a>. Accessed August 19, 2010.
- LSA Associates. 2003. Folsom Lake State Recreation Area Resource Inventory—Animal Life Chapter. Point Richmond, California.
- Merced County. 2010. Community and Regional Parks Web site. Available at <a href="http://www.co.merced.ca.us/index.aspx?NID=959">http://www.co.merced.ca.us/index.aspx?NID=959</a>. Accessed August 25, 2010.
- Merced County Events. 2010. River Access Between Merced Falls and Snelling. Available at <a href="http://mercedcountyevents.com/river-access-between-merced-falls-and-snelling/">http://mercedcountyevents.com/river-access-between-merced-falls-and-snelling/</a>. Accessed August 24, 2010.
- Merced Irrigation District (MID). 2005. Annotated License Conditions in Existing FERC License, Merced River Hydroelectric Project, FERC No. 2179. Draft. Merced, California.
- 2008. Merced Irrigation District's Merced River Hydroelectric Project Relicensing Fact Sheet, FERC No. 2179. Merced, California.
- ———. 2010. Parks Department—Lake McClure Web site. Available at <a href="http://www.lakemcclure.com/about\_the\_lakes/lake\_mcclure.html">http://www.lakemcclure.com/about\_the\_lakes/lake\_mcclure.html</a>. Accessed August 6, 2010.

- Modesto Irrigation District and Turlock Irrigation District (MID and TID). 2011. Pre-Application Document, Volume I of II, Don Pedro Project, FERC No. 2299. Modesto, California.
- MID. See Merced Irrigation District.
- MID and TID. See Modesto Irrigation District and Turlock Irrigation District.
- Nevada County Commerce. 2010. Bullards Bar Reservoir, Dobbins, California. Available at <a href="http://www.aboutnevadacounty.com/lakes/bullardsbar/">http://www.aboutnevadacounty.com/lakes/bullardsbar/</a>. Accessed August 19, 2010.
- Pardee Lake Recreation. 2010. Pardee Lake Recreation Web site. Available at <a href="http://www.pardeelakerecreation.com/#">http://www.pardeelakerecreation.com/#</a>. Accessed August 9, 2010.
- Reclamation. See U.S. Department of the Interior, Bureau of Reclamation.
- Reclamation and State Parks. *See* U.S. Department of the Interior, Bureau of Reclamation, and California Department of Parks and Recreation.
- River Journey. 2010. Rafting on the Stanislaus River Web site. Available at <a href="http://www.riverjourney.com/">http://www.riverjourney.com/</a>. Accessed August 25, 2010.
- Sacramento County Regional Parks. 2010. American River Parkway Facts.
  Available at <a href="http://www.msa2.saccounty.net/parks/">http://www.msa2.saccounty.net/parks/</a>
  Pages/FastFacts.aspx>. Accessed August 20, 2010.
- San Joaquin Basin. 2010. San Joaquin Basin—Calaveras River web site. Available at <a href="http://sanjoaquinbasin.com/calaveras-river.html">http://sanjoaquinbasin.com/calaveras-river.html</a>. Accessed August 24, 2010.
- San Joaquin County. 2010. Other Regional Parks. Available at <a href="http://www.mgzoo.com/parks/other-regional-parks.htm">http://www.mgzoo.com/parks/other-regional-parks.htm</a>. Accessed August 23, 2010.
- San Joaquin Magazine. 2009. Deals and Steals Web site article. Available at <a href="http://www.sanjoaquinmagazine.com/sj/2009/05/deals.html">http://www.sanjoaquinmagazine.com/sj/2009/05/deals.html</a>. Accessed September 20, 2010.
- Shasta County. 2004. Shasta County General Plan. Section 6.9, Open Space and Recreation Element. Redding, California.

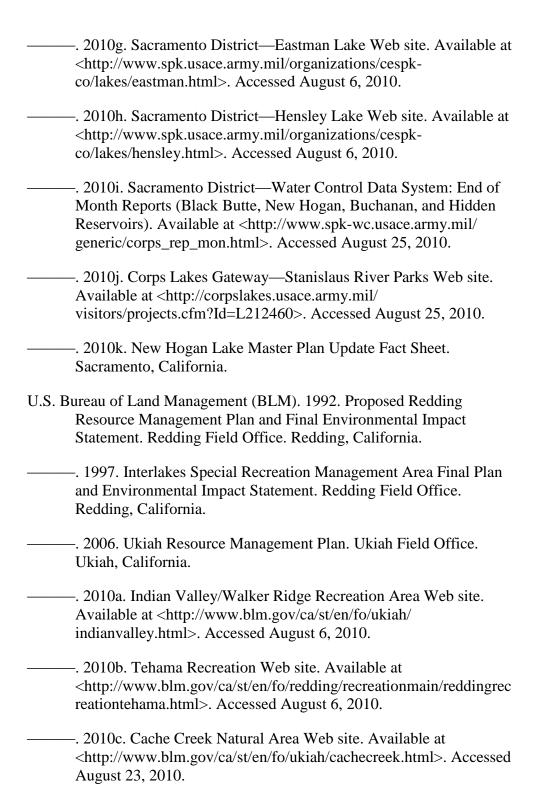
7-70 July 2012

- Solano County. 2010. Lake Solano Park Web site. Available at <a href="http://www.co.solano.ca.us/depts/genserv/countypark/lakesolano.asp">http://www.co.solano.ca.us/depts/genserv/countypark/lakesolano.asp</a>. Accessed August 30, 2010.
- South Lake Tulloch RV Campground & Marina. 2010. Lake Tulloch RV Campground and Marina Web site. Available at <a href="http://www.laketullochcampground.com/">http://www.laketullochcampground.com/</a>. Accessed August 19, 2010.
- South San Joaquin Irrigation District and Oakdale Irrigation District (SSJID and OID). 2007. Tulloch Reservoir Shoreline Management Plan, Tulloch Project, FERC No. 2067. Submitted to FERC by Tri-Dam Project of the South San Joaquin and Oakdale Irrigation Districts.
- SSJID and OID. *See* South San Joaquin Irrigation District and Oakdale Irrigation District.
- Stanislaus County. 2010a. River and Fishing Accesses. Available at <a href="http://www.co.stanislaus.ca.us/ER/Parks/pdf/RiverFishingAccesses.pdf">http://www.co.stanislaus.ca.us/ER/Parks/pdf/RiverFishingAccesses.pdf</a>>. Accessed August 20, 2010.
- ———. 2010b. Department of Parks and Recreation: Community Parks. Available at <a href="http://www.co.stanislaus.ca.us/ER/Parks/pdf/community-parks-brochure.pdf">http://www.co.stanislaus.ca.us/ER/Parks/pdf/community-parks-brochure.pdf</a>>. Accessed August 20, 2010.
- ———. 2010c. Department of Parks and Recreation: Off-Highway Vehicle and Regional Parks. Available at <a href="http://www.co.stanislaus.ca.us/er/parks/pdf/off-highway-vehicle-regional-parks.pdf">http://www.co.stanislaus.ca.us/er/parks/pdf/off-highway-vehicle-regional-parks.pdf</a>>. Accessed August 20, 2010.
- State Parks. See California Department of Parks and Recreation.
- Sunshine Rafting. 2010. Stanislaus River Rafting Float Trips Web site. Available at <a href="http://www.raftadventure.com/">http://www.raftadventure.com/</a>. Accessed August 25, 2010.
- Tehama County. 2009. Tehama County General Plan Update 2009–2029. Section 6.0, Open Space and Conservation Element. Planning Department, Red Bluff, California.
- The Ecological Angler. 2010. The Lower Stanislaus River Web site. Available at <a href="http://www.ecoangler.com/habitat/">http://www.ecoangler.com/habitat/</a> Lower\_Stanislaus\_River.html>. Accessed August 25, 2010.

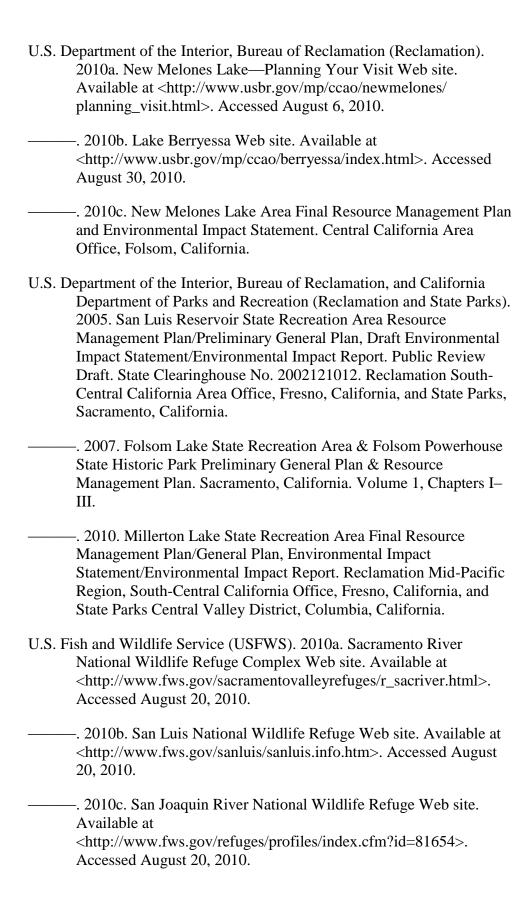
- Thomas Reid Associates. 2001. Grassland Ecological Area Land Use and Economics Study. Published by Grassland Water District. Merced County, California.
- Tri-Dam Project. 2010. Tulloch Reservoir. Available at <a href="http://www.tridamproject.com/tulloch.aspx">http://www.tridamproject.com/tulloch.aspx</a>. Accessed August 6, 2010.
- Tuolumne River Trust. 2010. Central Valley Programs Web site. Available at <a href="http://www.tuolumne.org/content/index.php?topic="http://www.tuolumne.org/content/index.php?topic="programs\_central">http://www.tuolumne.org/content/index.php?topic="programs\_central">http://www.tuolumne.org/content/index.php?topic="programs\_central">http://www.tuolumne.org/content/index.php?topic="programs\_central">http://www.tuolumne.org/content/index.php?topic="programs\_central">http://www.tuolumne.org/content/index.php?topic="programs\_central">http://www.tuolumne.org/content/index.php?topic="programs\_central">http://www.tuolumne.org/content/index.php?topic="programs\_central">http://www.tuolumne.org/content/index.php?topic="programs\_central">http://www.tuolumne.org/content/index.php?topic="programs\_central">http://www.tuolumne.org/content/index.php?topic="programs\_central">http://www.tuolumne.org/content/index.php?topic="programs\_central">http://www.tuolumne.org/content/index.php?topic="programs\_central">http://www.tuolumne.org/content/index.php?topic="programs\_central">http://www.tuolumne.org/content/index.php?topic="programs\_central">http://www.tuolumne.org/content/index.php?topic="programs\_central">http://www.tuolumne.org/content/index.php?topic="programs\_central">http://www.tuolumne.org/content/index.php?topic="programs\_central">http://www.tuolumne.org/content/index.php?topic="programs\_central">http://www.tuolumne.org/content/index.php?topic="programs\_central">http://www.tuolumne.org/content/index.php?topic="programs\_central">http://www.tuolumne.org/content/index.php?topic="programs\_central">http://www.tuolumne.org/content/index.php?topic="programs\_central">http://www.tuolumne.org/content/index.php?topic="programs\_central">http://www.tuolumne.org/content/index.php?topic="programs\_central">http://www.tuolumne.org/content/index.php?topic="programs\_central">http://www.tuolumne.org/content/index.php?topic="programs\_central">http://www.tuolumne.org/content/index.php?topic="programs\_central">http://www.tuolumne.org/content/index
- USACE. See U.S. Army Corps of Engineers.
- U.S. Army Corps of Engineers (USACE). 1976. New Hogan Lake Master Plan, Calaveras River, California. U.S. Army Corps of Engineers, Sacramento, California.
- ———. 1996. Recreation Operations and Maintenance Guidance and Procedures. Engineer Pamphlet EP 1130-2-550. Washington, D.C.
- ———. 2010a. Sacramento District—Black Butte Lake Web site. Available at <a href="http://www.spk.usace.army.mil/organizations/cespk-co/lakes/blackbutte.html">http://www.spk.usace.army.mil/organizations/cespk-co/lakes/blackbutte.html</a>. Accessed August 6, 2010.
- ———. 2010b. Corps Lake Gateway—Eastman Lake Web site. Available at <a href="http://corpslakes.usace.army.mil/visitors/">http://corpslakes.usace.army.mil/visitors/</a> projects.cfm?Id=L268004>. Accessed August 6, 2010.
- ———. 2010c. Corps Lake Gateway—Hensley Lake Web site. Available at <a href="http://corpslakes.usace.army.mil/visitors/">http://corpslakes.usace.army.mil/visitors/</a> projects.cfm?Id=L268006>. Accessed August 6, 2010.
- ———. 2010d. Corps Lake Gateway—Black Butte Lake Web site. Available at <a href="http://corpslakes.usace.army.mil/visitors/projects.cfm?Id=L201600">http://corpslakes.usace.army.mil/visitors/projects.cfm?Id=L201600</a>>. Accessed August 6, 2010.
- ———. 2010e. Corps Lake Gateway—New Hogan Lake Web site. Available at <a href="http://corpslakes.usace.army.mil/visitors/projects.cfm?Id=L212390">http://corpslakes.usace.army.mil/visitors/projects.cfm?Id=L212390</a>. Accessed August 6, 2010.
- ———. 2010f. Sacramento District—New Hogan Lake Web site.

  Available at <a href="http://www.spk.usace.army.mil/organizations/cespk-co/lakes/newhogan.html">http://www.spk.usace.army.mil/organizations/cespk-co/lakes/newhogan.html</a>. Accessed August 6, 2010.

7-72 July 2012



# 2012 Central Valley Flood Protection Plan Consolidated Final Program Environmental Impact Report



7-74 July 2012

- 2010d. Sutter National Wildlife Refuge Web site. Available at <a href="http://www.fws.gov/sacramentovalleyrefuges/r\_sutter.html">http://www.fws.gov/sacramentovalleyrefuges/r\_sutter.html</a>. Accessed August 20, 2010.
   2010e. Merced National Wildlife Refuge Web site. Available at <a href="http://www.fws.gov/sanluis/merced\_info.htm">http://www.fws.gov/sanluis/merced\_info.htm</a>. Accessed August 25, 2010
   U.S. Forest Service (USFS). 1988. Plumas National Forest Land and Resource Management Plan. Tahoe National Forest Land and Resource Management Plan. Tahoe National Forest Land and Resource Management Plan. Tahoe National Forest Land and Resource Management Plan. Shasta-Trinity National Forest, Redding, California.
   ——. 1996. Shasta-Trinity National Recreation Area Management
- USFS. See U.S. Forest Service.
- USFWS. See U.S. Fish and Wildlife Service.
- U.S. Geological Survey (USGS). 2010. Flow Data for Cache Creek below Cache Creek Dam. Available at <a href="http://waterdata.usgs.gov/ca/nwis/uv/?site\_no=11451000">http://waterdata.usgs.gov/ca/nwis/uv/?site\_no=11451000</a>. Accessed August 30, 2010.

Guide. Shasta-Trinity National Forest, Redding, California.

- USGS. See U.S. Geological Survey.
- Wallace Roberts & Todd, LLC. 2003. Folsom Lake State Recreation Area Resource Inventory—Recreation Resources Chapter. San Francisco, California.
- Whitewater Adventures. 2010. Welcome to Whitewater Adventures. Available at <a href="http://gotwhitewater.com/">http://gotwhitewater.com/</a>>. Accessed August 23, 2010.
- YCFCWCD. See Yolo County Flood Control and Water Conservation District.
- YCWA. See Yuba County Water Agency.

# 2012 Central Valley Flood Protection Plan Consolidated Final Program Environmental Impact Report

- Yolo County. 2010a. Cache Creek Regional Park Web site. Available at <a href="http://www.yolocounty.org/index.aspx?page=379">http://www.yolocounty.org/index.aspx?page=379</a>>. Accessed August 23, 2010.
- ———. 2010b. Camp Haswell Web site. Available at <a href="http://www.yolocounty.org/index.aspx?page=380">http://www.yolocounty.org/index.aspx?page=380</a>. Accessed August 23, 2010.
- ——. 2010c. Vernon Nichols Web site. Available at <a href="http://www.yolocounty.org/index.aspx?page=388">http://www.yolocounty.org/index.aspx?page=388</a>. Accessed August 23, 2010.
- Yolo County Flood Control and Water Conservation District (YCFCWCD). 2010. District Infrastructure Web site. Available at <a href="http://www.ycfcwcd.org/infrastructure.html">http://www.ycfcwcd.org/infrastructure.html</a>. Accessed August 30, 2010.
- Yuba County. 2008. Yuba County Parks Master Plan. Marysville, California.
- Yuba County Water Agency (YCWA). 1993. Revised Recreation Plan. Yuba River Project, FERC No. 2246. Marysville, California.

#### 7.4.19 Section 3.19, "Transportation and Traffic"

- Institute of Transportation Engineers (ITE). 1989. Traffic Access and Impact Studies for Site Development. Transportation Planners Council. Washington, D.C.
- ITE. See Institute of Transportation Engineers.
- Transportation Research Board (TRB). 2009. 2010 Highway Capacity Manual. TRB National Research Council, Washington, D.C.
- TRB. See Transportation Research Board.

#### 7.4.20 Section 3.20, "Utilities and Service Systems"

- California Department of Water Resources (DWR). 2010a. California State Water Project and the Central Valley Project. Available at <a href="http://www.water.ca.gov/swp/cvp.cfm">http://www.water.ca.gov/swp/cvp.cfm</a>. Accessed August 25, 2010.
- ———. 2010b. California State Water Project Today. Available at <a href="http://www.water.ca.gov/swp/swptoday.cfm">http://www.water.ca.gov/swp/swptoday.cfm</a>. Accessed August 25, 2010.

7-76 July 2012

- California Energy Commission (CEC). 2009. 2009 Integrated Energy Policy Report. Final Commission Report. CEC-100-2009-003-CMF. December.
- ———. 2011. California Electricity Sector Overview. Available at <a href="http://energyalmanac.ca.gov/electricity/overview.html">http://energyalmanac.ca.gov/electricity/overview.html</a>. Accessed April 29, 2011.
- California Independent System Operator Corporation (California ISO). 2012. Understanding the ISO. Available at <a href="http://www.caiso.com/about/Pages/OurBusiness/Understandingthe">http://www.caiso.com/about/Pages/OurBusiness/Understandingthe</a> ISO/default.aspx>. Accessed February 20, 2012.
- California ISO. See California Independent System Operator Corporation.
- California Public Utilities Commission (CPUC). 2010. About Us. Available at <a href="http://www.cpuc.ca.gov/PUC/aboutus/">http://www.cpuc.ca.gov/PUC/aboutus/</a>. Accessed September 21, 2010.
- CEC. See California Energy Commission.
- CPUC. See California Public Utilities Commission.
- DWR. See California Department of Water Resources.
- Federal Emergency Management Agency (FEMA). 2010. Natural Gas Facility Locations in California. Received directly from the FEMA Map Service Center. <a href="http://msc.fema.gov">http://msc.fema.gov</a>>. Accessed September 17, 2010.
- FEMA. See Federal Emergency Management Agency.
- State Water Resources Control Board (SWRCB). 2006. Regulated Facilities Report. Available at <a href="http://ciwqs.waterboards.ca.gov/ciwqs/readOnly/ciwqsReportRegulatedFacilitiesCriteria.jsp?command=resetCriteria">http://ciwqs.waterboards.ca.gov/ciwqs/readOnly/ciwqsReportRegulatedFacilitiesCriteria.jsp?command=resetCriteria</a>. Accessed September 10, 2010.
- SWRCB. See State Water Resources Control Board.

#### 7.4.21 Section 3.21, "Water Quality"

Alpers, C.N., R.C. Antweiler, H.E. Taylor, P.E. Dileanis, and J.L. Domagalski. 2000. Metals Transport in the Sacramento River, California, 1996–1997. Volume 2: Interpretation of Metal Loads. U.S. Geological Survey Water-Resources Investigations Report 00-4002.

- CALFED Bay-Delta Program (CALFED). 2000. CALFED Bay-Delta Program Final Programmatic Environmental Impact Statement/Environmental Impact Report. Sacramento, California. July.
- 2003. Environmental Water Program: Restoring Ecosystem
   Processes through Geomorphic High Flow Prescriptions.
   Sacramento, California. March. Prepared by Stillwater Sciences,
   Inc.
- California Department of Fish and Game (DFG). 1989. Yuba River Fisheries Investigation, 1986–1988 Summary Report of Technical Studies on the Lower Yuba River, California. Sacramento, California. Prepared by Beak Consultants, Inc.
- California Department of Water Resources (DWR). 2001. Division of Planning and Local Assistance, and Municipal Water Quality Investigations Program. Sanitary Survey Update Report. Sacramento, California.
- Central Valley Regional Water Quality Control Board (Central Valley RWQCB). 2002. Upper Sacramento River TMDL for Cadmium, Copper, & Zinc. Final Report. Sacramento, California. April.
- ———. 2005. Amendments to the Water Quality Control Plan for the Sacramento River and San Joaquin River Basins for the Control Program for Factors Contributing to the Dissolved Oxygen Impairment in the Stockton Deep Water Ship Channel.
- ———. 2009. The Water Quality Control Plan (Basin Plan) for the California Regional Water Quality Control Board, Central Valley Region. The Sacramento River Basin and the San Joaquin River Basin. Fourth edition, originally published September 1998. Revised September 2009 and October 2011 (with approved amendments).
- Central Valley RWQCB. *See* Central Valley Regional Water Quality Control Board.
- DFG. See California Department of Fish and Game.
- Domagalski, J.L., D.L. Knifong, P.D. Dileanis, L.R. Brown, J.T. May, V.Connor, and C.N. Alpers. 2000. Water Quality in the Sacramento River Basin, California, 1994–98. U.S. Geological Survey Circular 1215.

7-78 July 2012

- Domagalski, J.L., D.G. Slotton, C.N. Alpers, T.H. Suchanek, R. Churchill, N. Bloom, S.M. Ayers, and J. Clinkenbeard. 2004. Summary and Synthesis of Mercury Studies in the Cache Creek Watershed, California, 2000–01. U.S. Geological Survey Water-Resources Investigations Report 03-4335.
- DWR. See California Department of Water Resources.
- East Bay Municipal Utility District (EBMUD). 2009. Draft Program Environmental Impact Report—Water Supply Management Program 2040. Oakland, California.
- East Merced Resource Conservation District. 2008. The Merced River Alliance Project Final Report. Volume I: Project Overview, Outreach, and Education. Merced, California. Prepared with assistance from Stillwater Sciences, Berkeley, California.
- EBMUD. See East Bay Municipal Utility District.
- Engle, J., C. Enos, K. McGourty, T. Porter, B. Reed, J. Scammell-Tinling, K. Schaeffer, S. Siegel, and E. Crumb. 2010. Suisun Marsh Tidal Marsh and Aquatic Habitats Conceptual Model. Chapter 2: Aquatic Environment. Suisun Marsh Habitat Management, Restoration and Preservation Plan. June.
- EPA. See U.S. Environmental Protection Agency.
- Federal Energy Regulatory Commission (FERC). 2007. Final Environmental Impact Statement for Relicensing. Or oville Facilities, California. May.
- FERC. See Federal Energy Regulatory Commission.
- Hanson, J., M. Helvey, and R. Strach (eds.). 2003. Non-Fishing Impacts to Essential Fish Habitat and Recommended Conservation Measures. Version 1. National Marine Fisheries Service, Southwest Region. Long Beach, California.
- Reclamation. See U.S. Department of the Interior, Bureau of Reclamation.
- Reclamation and DWR. *See* U.S. Department of the Interior, Bureau of Reclamation and California Department of Water Resources.

- Reclamation et al. *See* U.S. Department of the Interior, Bureau of Reclamation, California Department of Water Resources, U.S. Fish and Wildlife Service, National Marine Fisheries Service, and California Department of Fish and Game.
- Regional Water Authority, U.S. Army Corps of Engineers, and Sacramento County Water Agency (RWA et al.). 2006. American River Basin Integrated Regional Water Management Plan.
- RWA et al. *See* Regional Water Authority, U.S. Army Corps of Engineers, and Sacramento County Water Agency.
- SCE. See Southern California Edison.
- Southern California Edison (SCE). 2007. Amended Preliminary Draft Environmental Assessment. Application for New License(s) for the Mammoth Pool (Project No. 2085), Big Creek Nos. 1 and 2 (Project No. 2175), Big Creek Nos. 2A, 8, and Eastwood (Project No. 67), Big Creek No. 3 (Project No. 120. 120, 2085, and 2175), Hydroelectric Projects. Rosemead, California. February.
- State Water Project Contractors Authority. 2007. California State Water Project Watershed Sanitary Survey, 2006 Update. June.
- State Water Resources Control Board (SWRCB). 1999. Final Environmental Impact Report for Implementation of the 1995 Bay/Delta Water Quality Control Plan. Volume I. State Clearinghouse Number 97-122056. Sacramento, California. November.
- ———. 2006. Water Quality Control Plan for the San Francisco Bay/Sacramento—San Joaquin Delta Estuary. Division of Water Rights. Sacramento, California. December.
- ———. 2010a. Final 2010 Integrated Report (CWA Section 303(d) List/305(b) Report). Sacramento, California. August.
- ———. 2010b. Effect of Ammonium and Wastewater Effluent on Riverine Phytoplankton in the Sacramento River, CA. Final Report. Prepared by A. Parker, A. Marchi, J. Davidson-Drexel, R. C. Dugdale, and F. Wilkerson. Sacramento, California. May.

SWRCB. See State Water Resources Control Board.

7-80 July 2012

- The Nature Conservancy. 2006. Sacramento River Ecological Flows Study: State of the System Report. Public review draft. Chico, California. Prepared by Stillwater Sciences, Inc., Berkeley, California.
- U.S. Department of the Interior, Bureau of Reclamation. 2004. Long-Term Central Valley Project Operations Criteria Plan. June.
- ———. 2007. San Joaquin Basin Water Temperature Modeling and Analysis. Prepared by Resource Management Associates, Inc. April.
- 2011. San Joaquin River Restoration Program Draft
   Environmental Impact Statement/Environmental Impact Report.
- U.S. Department of the Interior, Bureau of Reclamation and California
  Department of Water Resources (Reclamation and DWR). 2005.
  South Delta Improvements Program Draft Environmental Impact
  Statement/Environmental Impact Report. Sacramento, California.
  State Clearinghouse No. 2002092065. Bureau of Reclamation MidPacific Region and DWR Bay-Delta Office, Sacramento,
  California. Prepared by Jones & Stokes, Sacramento, California.
  October.
- U.S. Department of the Interior, Bureau of Reclamation, California
  Department of Water Resources, U.S. Fish and Wildlife Service,
  National Marine Fisheries Service, and California Department of
  Fish and Game (Reclamation et al.). 2003. Environmental Water
  Account Draft Environmental Impact Statement/Environmental
  Impact Report. State Clearinghouse No. 1996032083. Sacramento,
  California. July.
- U.S. Environmental Protection Agency (EPA). 1998. Long Term Management Strategy for Dredge Material. Washington, D.C.
- ———. 2010. Section 319 Nonpoint Source Success Stories, California: Sacramento and Feather Rivers. Stakeholders Cooperate to Reduce Diazinon in Runoff from Dormant Season Spray. Available at <a href="http://www.epa.gov/owow/NPS/success/state/ca\_sac.htm">http://www.epa.gov/owow/NPS/success/state/ca\_sac.htm</a>. Accessed January 5, 2011.
- U.S. Geological Survey (USGS). 2000. Water-Quality Assessment of the Sacramento River Basin, California: Water-Quality, Sediment and Tissue Chemistry, and Biological Data, 1995–1998. Open-File Report 2000-391. Available at <a href="http://ca.water.usgs.gov/sac\_nawqa/Publications/ofr\_2000-391/data">http://ca.water.usgs.gov/sac\_nawqa/Publications/ofr\_2000-391/data</a> sw int.html#BendBridge>. Accessed September 1, 2007.

———. 2002. Hydrology and Chemistry of Floodwaters in the Yolo Bypass, Sacramento River System, California, During 2000. Water Resources Investigations Report 02-4202. September.

USGS. See U.S. Geological Survey.

- Vermeyen, T.B. 1997. Modifying Reservoir Release Temperatures Using Temperature Control Curtains. Proceedings of Theme D: Energy and Water: Sustainable Development, 27th IAHR Congress, San Francisco, California, August 10–15, 1997. Available at <a href="http://www.usbr.gov/pmts/hydraulics\_lab/tvermeyen/iahr97/index.html">http://www.usbr.gov/pmts/hydraulics\_lab/tvermeyen/iahr97/index.html</a>>. Accessed September 1, 2007.
- Wright, S.A., and D.H. Schoellhamer. 2004. Trends in the Sediment Yield of the Sacramento River, California, 1957–2001. San Francisco Estuary and Watershed Science [online serial]. Vol. 2, Issue 2 (May 2004), Article 2. Available at <a href="http://repositories.cdlib.org/jmie/sfews/vol2/iss2/art2">http://repositories.cdlib.org/jmie/sfews/vol2/iss2/art2</a>. Accessed August 26, 2007.
- YCWA et al. *See* Yuba County Water Agency, California Department of Water Resources, and U.S. Department of the Interior, Bureau of Reclamation.
- Yuba County Water Agency, California Department of Water Resources, and U.S. Department of the Interior, Bureau of Reclamation (YCWA et al.). 2007. Final Environmental Impact Report/ Environmental Impact Statement for the Proposed Lower Yuba River Accord. Prepared by HDR. October.

## 7.5 Chapter 4.0, "Cumulative Impacts"

BCAG. See Butte County Association of Governments.

- Butte County Association of Governments (BCAG). 2008. Butte County Regional Transportation Plan 2008–2035. Chico, California. December 11.
- ———. 2011. Butte Regional Conservation Plan, Administrative Draft. Chico, California. June.
- California Air Resources Board (CARB). 2008. Climate Change Scoping Plan: A Framework for Change. Sacramento, California. December.

7-82 July 2012

- California Department of Housing and Community Development (HCD). 2000. Raising the Roof: California Development Projections and Constraints, 1997–2020. Statewide Housing Plan Update. Sacramento, California. May.
- California Department of Transportation (Caltrans). 2006. California Transportation Plan 2025. Sacramento, California. April.
- California Department of Water Resources (DWR). 2009. California Water Plan Update 2009. Sacramento—San Joaquin River Delta Integrated Water Management. Bulletin 160-09. Sacramento, California.
- Caltrans. See California Department of Transportation.
- CARB. See California Air Resources Board.
- Central Valley Regional Water Quality Control Board (Central Valley RWQCB). 2009. The Water Quality Control Plan (Basin Plan) for the California Regional Water Quality Control Board, Central Valley Region. The Sacramento River Basin and the San Joaquin River Basin. Fourth edition, originally published September 1998. Revised September 2009 and October 2011 (with approved amendments).
- Central Valley RWQCB. *See* Central Valley Regional Water Quality Control Board.
- City of Sacramento, Sutter County, and Natomas Basin Conservancy in association with Reclamation District No. 1000 and Natomas Central Mutual Water Company. 2003. Natomas Basin Habitat Conservation Plan, Sacramento and Sutter Counties, California. Final. Sacramento and Yuba City, California. Prepared for United States Fish and Wildlife Service and California Department of Fish and Game. April.
- Council of Fresno County Governments. 2010. 2011 Regional Transportation Plan. Final. July 19. Fresno, California.
- Delta Conservancy. See Sacramento-San Joaquin Delta Conservancy.
- Delta Protection Commission (DPC). 2010. Land Use and Resource Management Plan for the Primary Zone of the Delta.
- ———. 2011. Economic Sustainability Plan for the Sacramento–San Joaquin Delta. October 10.

- Delta Stewardship Council. 2011. Fifth Staff Draft Delta Plan. August 2.
- DPC. See Delta Protection Commission.
- DWR. See California Department of Water Resources.
- East Bay Municipal Utility District (EBMUD). 2009. WSMP 2040: Water Supply Management Program 2040. Final. Oakland, California. October.
- East Contra Costa County Habitat Conservation Plan Association (HCPA). 2006. East Contra Costa County Habitat Conservation Plan/Natural Community Conservation Plan. Final. October.
- El Dorado County Air Quality Management District, Feather River Air Quality Management District, Placer County Air Pollution Control District, Sacramento Metropolitan Air Quality Management District, and Yolo-Solano Air Quality Management District. 2008. Sacramento Regional 8-Hour Ozone Attainment and Reasonable Further Progress Plan. Placerville, Marysville, Auburn, and Sacramento, California. December 19.
- HCD. *See* California Department of Housing and Community Development.
- Madera County. 2010. 2011 Regional Transportation Plan. Adopted July 21. Madera, California.
- MCAG. See Merced County Association of Governments.
- Merced County Association of Governments (MCAG). 2011. 2012 Regional Transportation Improvement Program. Merced, California. November 17.
- Reclamation et al. *See* U.S. Department of the Interior, U. S. Bureau of Reclamation, California Natural Resources Agency, and California Department of Water Resources.
- SACOG. See Sacramento Area Council of Governments.
- Sacramento Area Council of Governments (SACOG). 2011. Metropolitan Transportation Plan/Sustainable Communities Strategy for 2035. Sacramento, California. November 10.

7-84 July 2012

- Sacramento Metropolitan Air Quality Management District (SMAQMD). 2010. PM<sub>10</sub> Implementation/Maintenance Plan and Redesignation Request for Sacramento County. Sacramento, California. October 28.
- Sacramento—San Joaquin Delta Conservancy (Delta Conservancy). 2011. Interim Strategic Plan. February 3.
- San Joaquin County. 2000. San Joaquin County Multi-Species Habitat Conservation and Open Space Plan. Stockton, California. November 14.
- San Joaquin Council of Governments (SJCOG). 2011. 2011 Regional Transportation Plan: The Future of Mobility for San Joaquin County. Stockton California.
- San Joaquin Valley Air Pollution Control District (SJVAPCD). 2004. Extreme Ozone Attainment Demonstration Plan: San Joaquin Valley Air Basin Plan Demonstrating Attainment of Federal 1-Hour Ozone Standards. Fresno, California. October 8.
- ——. 2007a. 2007 Ozone Plan. Fresno, California. April 30.
- 2007b. 2007 PM10 Maintenance Plan and Request for Redesignation. Fresno, California. September 20.
- 2008. Staff Report Analysis of the San Joaquin Valley 2008PM2.5 Plan. Fresno, California. May 7.
- SJCOG. See San Joaquin Council of Governments.
- SMAQMD. See Sacramento Metropolitan Air Quality Management District.
- STANCOG. See Stanislaus Council of Governments.
- Stanislaus Council of Governments (STANCOG). 2010. 2011 Regional Transportation Plan. Modesto, California. July.
- Theobald, D. M. 2005. Landscape Patterns of Exurban Growth in the USA from 1980 to 2020. Ecology and Society, Vol. 10, No. 1, Article 32.
- U.S. Department of the Interior, U. S. Bureau of Reclamation, California Natural Resources Agency, and California Department of Water Resources. 2012. Working Draft Bay Delta Conservation Plan. January.

Yolo County Habitat Conservation Plan/Natural Community Conservation Plan Joint Powers Authority (HCP/NCCP JPA). 2011. Working Draft Yolo Natural Heritage Program Plan Document. October 24.

### 7.6 Chapter 5.0, "Alternatives"

California Department of Water Resources (DWR). 2009. California's Central Valley Flood System Improvement Framework. March 29.

——. 2011. Flood Control System Status Report.

DWR. See California Department of Water Resources.

# 7.7 Chapter 6.0, "Other CEQA-Required Sections"

- Aguirre International. 2005. The California Farm Labor Force: Overview and Trends from the National Agricultural Workers Survey. Burlingame, California.
- Bennett, W. A. 2005. Critical Assessment of the Delta Smelt Population in the San Francisco Estuary, California. San Francisco Estuary & Watershed Science, Vol. 3, No. 2. September.
- CALFED. See CALFED Bay-Delta Program.
- CALFED Bay-Delta Program. 2007. Sea Level Rise and Delta Planning, memo from the CALFED Independent Science Board to Michael Healey, CALFED Lead Scientist, September 6, 2007.
- California Department of Water Resources (DWR). 2006. Progress on Incorporating Climate Change into Planning and Management of California's Water Resources: Technical Memorandum Report. Bay-Delta Office. Sacramento, California. July.
- ———. 2008. Managing an Uncertain Future: Climate Change Adaptation Strategies for California's Water. Sacramento, California. October.
- California Energy Commission (CEC). 2009a. Using Future Climate Projections to Support Water Resources Decision Making in California. Draft Paper. California Climate Change Center. Prepared by Department of Water Resources. CEC-500-2009-052-D. April.

7-86 July 2012

- \_\_\_\_\_. 2009b. The Impact of Climate Change on California's Ecosystem Services. Draft Paper. California Climate Change Center. CEC-500-2009-025-D.
- California Natural Resources Agency (CNRA). 2009. 2009 California Climate Adaptation Strategy. A Report of the State of California in Response to Executive Order S-13-2008. December 2.
- 2010. Environmental Justice Policy, California Resources Agency.
   Available at
   <a href="http://www.resources.ca.gov/environmental\_justice\_policy\_20031">http://www.resources.ca.gov/environmental\_justice\_policy\_20031</a>
   030.pdf>. Accessed August 23, 2010.
- California Ocean Protection Council (OPC). 2010. State of California Sea Level Rise Task Force Interim Guidance Document. October. Available at <a href="http://opc.ca.gov/webmaster/ftp/pdf/agenda\_items/20110311/12.SLR\_Resolution/SLR-Guidance-Document.pdf">http://opc.ca.gov/webmaster/ftp/pdf/agenda\_items/20110311/12.SLR\_Resolution/SLR-Guidance-Document.pdf</a>>.
- ———. 2011. Resolution of the California Ocean Protection Council on Sea-Level Rise. Adopted March 11. Available at <a href="http://www.opc.ca.gov/webmaster/ftp/pdf/">http://www.opc.ca.gov/webmaster/ftp/pdf/</a> docs/OPC\_SeaLevelRise\_Resolution\_Adopted031111.pdf>. Accessed May 2, 2011.
- CEC. See California Energy Commission.
- CEQ. See Council on Environmental Quality.
- CNRA. See California Natural Resources Agency.
- Council on Environmental Quality (CEQ). 1997. Environmental Justice: Guidance Under the National Environmental Policy Act. Washington, D.C.
- Dettinger, M. 2011. Climate Change, Atmospheric Rivers, and Floods in California—A Multimodel Analysis of Storm Frequency and Magnitude Changes. Journal of the American Water Resources Association. Vol. 37, No. 3, pp. 514–523.
- Dettinger, M.D., H. Hidalgo, T. Das, D. Cayan, and N. Knowles. 2009.

  Projections of potential flood regime changes in California:

  California Energy Commission Report CEC-500-2009-050-D, 68 p.

- Fissekis, A. 2008. Climate Change Effects on the Sacramento Basin's Flood Control Projects," Master of Science Thesis, Department of Civil and Environmental Engineering, University of California Davis, pp. 150.Florsheim, J.L. and M.D. Dettinger. 2007. Climate and Floods still Govern California Levee Breaks. Geophysical Research Letters, Vol. 34, L22403, doi:10.1029/2007GL031702.
- Intergovernmental Panel on Climate Change. 2007. Climate Change 2007: Synthesis Report. November.
- IPCC. See Intergovernmental Panel on Climate Change.
- Knowles, N., and D. Cayan. 2002 Potential Effects of Global Warming on the Sacramento/San Joaquin Watershed and the San Francisco Estuary, Geophys. Res. Lett. 29.
- Knowles, N., M. Dettinger, and D. Cayan. 2006. Trends in Snowfall Versus Rainfall in the Western United States. Journal of Climate, Vol. 19, pp. 4545-4559.
- Knox, J.C. 1993. Large Increases in Flood Magnitude in Response to Modest Changes in Climate, Nature, Vol. 361, pp. 430 - 432 (04 February 1993); doi:10.1038/361430a0.
- Medellin-Azuara, J., J.J. Harou, M.A. Olivares, K. Madani-Larijani, J.R. Lund, R.E. Howitt, S.K. Tanaka, M.W. Jenkins, and T. Zhu. 2008. Adaptability and Adaptations of California's Water Supply System to Dry Climate Warming. Climatic Change, Vol. 87, pp. 75-90.
- Miller, N.L., K.E. Bashford, E. Strem. 2003. Potential Impacts of Climate Change on California Hydrology, J. Amer. Water Resources Assoc., pp. 771-784.
- OPC. See California Ocean Protection Council.
- Roos, M. 2005. Accounting for Climate Change. California Water Plan Update 2005 Vol. 4, Reference Guide, pp. 4.611 through 4.625.
- USACE. See U.S. Army Corps of Engineers.
- U.S. Army Corps of Engineers (USACE). 1970. Oroville Dam and Reservoir; Feather River, California. Report on Reservoir Regulation for Flood Control. Sacramento District. August.
- U.S. Census Bureau. 2000. Decennial U.S. Census. Washington, D.C.

7-88 July 2012

———. 2007. GIS data of population demographic information by Census Tract. Provided by ESRI on data DVDs available to ArcGIS licensed users. Available at <a href="http://www.esri.com/data/data-maps/data-and-maps-dvd.html">http://www.esri.com/data/data-maps/data-and-maps-dvd.html</a>. Accessed November 4, 2010.

U.S. Fish and Wildlife Service (USFWS). 2009. Rising to the Challenge: Strategic Plan for Responding to Accelerating Climate Change. Draft Report. September.

USFWS. See U.S. Fish and Wildlife Service.

## 7.8 Chapter 8.0, "List of Preparers"

No references cited in this chapter.

# 7.9 Chapter 9.0, "Abbreviations and Acronyms"

No references cited in this chapter.



This page left blank intentionally.

7-90 July 2012