# **Paleontological Society**

The Pseudomelaniid Gastropod Paosia from the Marine Cretaceous of the Pacific Slope of North America and a Review of the Age and Paleobiogeography of the Genus Author(s): Richard L. Squires and Louella R. Saul Source: *Journal of Paleontology*, Vol. 78, No. 3 (May, 2004), pp. 484-500 Published by: <u>Paleontological Society</u> Stable URL: <u>http://www.jstor.org/stable/4094860</u> Accessed: 19/04/2013 16:46

Your use of the JSTOR archive indicates your acceptance of the Terms & Conditions of Use, available at http://www.jstor.org/page/info/about/policies/terms.jsp

JSTOR is a not-for-profit service that helps scholars, researchers, and students discover, use, and build upon a wide range of content in a trusted digital archive. We use information technology and tools to increase productivity and facilitate new forms of scholarship. For more information about JSTOR, please contact support@jstor.org.



Paleontological Society is collaborating with JSTOR to digitize, preserve and extend access to Journal of Paleontology.

http://www.jstor.org

# THE PSEUDOMELANIID GASTROPOD PAOSIA FROM THE MARINE CRETACEOUS OF THE PACIFIC SLOPE OF NORTH AMERICA AND A **REVIEW OF THE AGE AND PALEOBIOGEOGRAPHY OF THE GENUS**

RICHARD L. SQUIRES AND LOUELLA R. SAUL

Department of Geological Sciences, California State University, Northridge 91330-8266, <richard.squires@csun.edu> and Invertebrate Paleontology Section, Natural History Museum of Los Angeles County, 900 Exposition Boulevard, Los Angeles, California 90007, <lousaul@earthlink.net>

ABSTRACT-The Pacific Slope of North America's paleontologic record of Paosia, a nearshore-marine, pseudomelaniid gastropod primarily associated with the Old World Cretaceous Tethyan realm, is established for the first time. Former workers have almost universally referred to this genus by its junior synonym name Trajanella Popovici-Hatzeg, 1899. Six species, including Paosia pentzensis new species, are recognized, and all are from siliciclastic facies. Their documentable geologic range is late early Albian to early Campanian. Four of the five previously named species were misallocated to genus Acteonina and one was placed in genus "Trajanella." Paosia originated in western Europe and in the Caucasus Mountains region during the latest Jurassic (Tithonian). It arrived in the study area, possibly in the Aptian, but certainly by the late early Albian and, most likely, by way of Japan and the north Pacific gyre. Worldwide, the genus had its peak diversity during the Albian and Cenomanian. The only other Western Hemisphere records of Paosia are a species from the Campanian of Jamaica and a possible species from the Coniacian of Texas. Paosia had a preference for tropical waters, but its presence in the study area indicates that it could live in temperate-tropical transition areas.

Most of the Pacific Slope of North America species are represented by a few specimens, but when plentiful, they display variability in overall shape between juvenile and adults, with the last whorl of the adults becoming more cylindrical with growth. Paosia kollmannii new name is proposed for the homonym Trajanella acuminata Kollmann, 1979.

#### INTRODUCTION

THE PSEUDOMELANIID gastropod Paosia Böhm, 1895 is an extinct genus long recognized (Böhm, 1895; Cossmann, 1907) as primarily associated with the Old World Cretaceous Tethyan realm. Paosia is synonymous with Trajanella Popovici-Hatzeg, 1899, a junior synonym name that has been used, in lieu of Paosia, by nearly every worker who has dealt with this gastropod.

Few workers have studied Paosia. Delpey (1938) and Pchelintsev (1951, 1953) focused on "Trajanella" species from the Mediterranean area and the Caucasus Mountains, respectively. Sohl (1987) and Kollmann (1992) provided brief, but very useful, overviews of "Trajanella" in their analyses of Cretaceous Tethyan gastropod faunas. Recorded "Trajanella" occurrences in the New World comprise a species in Jamaica (Sohl, 1967, 1987), a possible one in Texas (Nagao, 1934), and "Trajanella" acuminata Anderson, 1958 in California.

The record of Paosia in the region extending from Vancouver Island, British Columbia, southward to Baja California, Mexico, has been obscured by misallocation of several species to the opisthobranch Acteonina d'Orbigny, 1850. This concept of Acteonina stemmed from Gabb (1864), who named Acteonina californica and ?Acteonina pupoides. Stewart (1927) replaced the latter name with "Acteonina" calafia, and Anderson (1958) named the following seven species: A. colusaensis, A. roguensis, A. bellavistana, A. berryessensis, A. yrekensis, A. ursula, and A. ursulagorda. The record of Paosia in this region has been further obscured by overnaming as a result of not recognizing that this gastropod has considerable ontogenetic variability. Paosia californica (Anderson, 1958) and Paosia ursula (Anderson, 1958) are represented by sufficiently large collections of individuals to demonstrate that the last whorl of the adult specimens of these species becomes more cylindrical with growth.

Six species of Paosia, including Paosia pentzensis n. sp., are recognized herein from the Pacific Slope of North America. Reliable stratigraphic and geologic age data are available for the Turonian and Coniacian species. Uncertainties still exist, however, for the geologic ages of the pre-Turonian species, except for P. acuminata (Anderson, 1958), partly because of inexact locality information and also because of redeposition of some material. The entire age range of P. calafia (Stewart, 1927) is uncertain because of inexact locality information. The upper limit of the geologic age of P. pentzensis n. sp. is uncertain because of preservational problems.

The objectives of this paper are to integrate new morphologic information into the descriptions of the Pacific Slope Paosia species, more completely illustrate them, update their stratigraphic occurrences, refine their geologic ages, name and describe the new species, and integrate all of this information into a review of the age and biogeography of the genus. This paper establishes a documentable paleontologic record from late early Albian to early Campanian for this genus on the Pacific Slope of North America.

The classification system for suprafamilial taxa follows that of Ponder and Warén (1988). Morphological terms used here are defined by Cox (1960). Abbreviations used for catalog and locality numbers are: ANSP, Academy of Natural Sciences of Philadelphia; CAS, California Academy of Sciences, San Francisco; CIT, California Institute of Technology, Pasadena [collections now housed at LACMIP]; GSC, Geological Survey of Canada, Vancouver; LACMIP, Natural History Museum of Los Angeles County, Invertebrate Paleontology Section; RBCM, Royal British Columbia Museum, Victoria; UCLA, University of California, Los Angeles [collections now housed at LACMIP]; UCMP, University of California Museum of Paleontology (Berkeley); USGS, United States Geological Survey (Menlo Park, California) [collections now housed at UCMP]; USNM, United States National Museum, Washington, D.C.; VIPM, Vancouver Island Paleontological Museum at Qualicum Beach, British Columbia.

#### STRATIGRAPHY

The geologic ages and depositional environments of most of the formations and members cited in this paper have been summarized in recent papers by Squires and Saul (1997, 2001, 2003a, 2003b) and Saul and Squires (2003). Stratigraphic information mentioned below concerns either those rock units not discussed in recent literature or additional pertinent biostratigraphic details. These stratigraphic units are listed from oldest to youngest.

Most of the Paosia specimens found in the study area were collected from nearshore sandstone deposits, with some collected

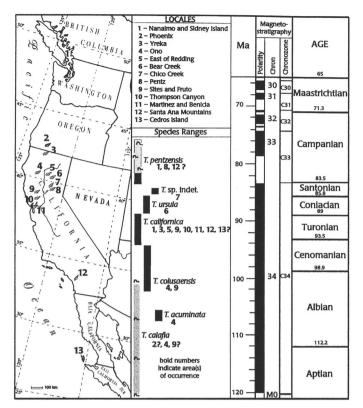


FIGURE 1—Locality map and chronostratigraphic positions of the Pacific Slope of North America species of *Paosia* Böhm, 1895. Geologic ages and magnetostratigraphy after Gradstein et al. (1994).

from slightly deeper water sandy siltstone deposits. Both types of deposits broadly reflect inner-shelf environments with assemblages usually rich in mollusks indicative of normal-marine salinities. These types of environments are consistent with reports by Kollmann (1992), who suggested that "*Trajanella*" inhabited levelbottom communities below wave base. Kase (1984), however, inferred that some "*Trajanella*" lived on a rocky bottom. As will be mentioned below, specimens found along the west side of the Sacramento Valley of northern California were usually redeposited in submarine slumps (turbidites), but these are the exception.

Budden Canyon Formation.—It crops out in the Bald Hills area, near Ono, Shasta County, northern California (Fig. 1, locale 4), and consists of numerous members deposited during the Hauterivian to Turonian stages (Murphy et al., 1969). Members pertinent to this present study are the Chickabally Mudstone and Bald Hills members. The upper part of the former member is revelant to *Paosia acuminata*, whose type locality is at Texas Springs, where Cretaceous megafossils found there were assigned by Rodda (1959) to the ammonite *Brewericeras hulenense* zone, which Jones et al. (1965) correlated to the upper lower Albian.

The Bald Hills Member, which overlies the Chickabally Mudstone Member, is revelant to *Paosia colusaensis* (Anderson, 1958). Murphy et al. (1969) reported that, based on ammonites, this member ranges from upper Albian to Cenomanian.

Gabb (1864, p. 114) reported the type locality of *P. calafia* to be "on the North Fork of Cottonwood Creek, Shasta County." This locality information is very inexact, as the strata along the North Fork of Cottonwood Creek are represented by all the members of the Budden Canyon Formation and collectively range from Hauterivian to Turonian (Murphy et al., 1969). Gabb (1869, p. 173), however, reported the type locality of this species to be from the "Shasta Group, Cottonwood Creek," which is slightly more restrictive, but still very inexact as it includes strata ranging from Hauterivian to Albian. It is not likely, however, that this species is from either the Hauterivian or the Barremian parts of the formation, because, according to Murphy et al. (1969), fossil are rare in the former part and no identifiable ones have been found in the latter part. Anderson (1938, p. 136) reiterated Gabb's (1869) occurrence of this species, but Anderson (1958, p. 158) inferred P. calafia to be Albian or Cenomanian. It is important to mention that Rodda (1959) reported that Anderson (1938) misidentified juvenile specimens of the upper lower Albian ammonite Brewericeras hulenense (Anderson, 1938) as the upper Albian Beaudanticeras haydeni (Gabb, 1864) (see Matsumoto, 1960, p. 24, 30). Anderson's (1958) suggestion that P. calafia specimens were from the base of the Upper Cretaceous, therefore, is without documentation. Until better information becomes available, the geologic range of P. calafia can only be stated as somewhere in the Aptian to Albian (Fig. 1).

Cretaceous rocks near sites.—Anderson (1958) reported that the holotype of *P. colusaensis* (Anderson, 1958) was found in the vicinity of the "Peterson Ranch," at CAS locality 1291, near Sites, which is on the western side of Sacramento Valley in northern California (Fig. 1, locale 9). As curator at CAS, Anderson ascribed to this locality donated specimens collected from several localities in the general area. Saul (1978, p. 38-39) noted that CAS locality 1291 is the type locality of several megafossil species of different geologic ages. It is likely that these specimens are from either the Antelope Shale or the overlying Venado Sandstone Member of the informal Cortina Formation. Both the Antelope Shale and the Venado Sandstone Member are dominantly turbiditic and the basal part of the Venado contains lenses of submarine-slump deposits (Ghosh and Lowe, 1993). The Antelope Shale is largely Cenomanian in age but includes strata of late Albian age at its base. The Venado Sandstone Member is of early Turonian age and it contains reworked fossils of late Albian in age (Matsumoto, 1960, p. 34-35; Popenoe et al., 1960, chart 10e).

*P. colusaensis* has a range of late Albian to Cenomanian in the Bald Hills Member of the Budden Canyon Formation near Ono. This age range suggests that the holotype of *T. colusaensis* from "Peterson Ranch" near Sites is either a reworked fossil of late Albian age and, thus, found in the submarine-slump deposits, or it was found in lower Cenomanian beds in the Antelope Shale.

Lowe's (1972) mention of "*Trajanella*" californica from reworked late Albian fauna in the Sites area is probably a misidentification of *P. colusaensis*, as all confirmed occurrences of *P. californica* are late Cenomanian to Turonian. Furthermore, Brown and Rich (1960, 1961), who made paleontological collections from the various stratigraphic units in this area, found only specimens of "*Trajanella*" californica from the upper part of the Antelope Shale at USGS localities M-176 and M-177 in beds containing the Cenomanian *Turritella petersoni* Merriam, 1941.

Hornbrook Formation near Phoenix, Oregon.—Anderson (1958) reported the holotype of Acteonina roguensis, which we consider to be a junior synonym of *P. californica*, to be from CAS locality 445 at the "Forty-nine mine" 3.2 km south of Phoenix, Jackson County, southwestern Oregon (Fig. 1, locale 2). The Phoenix area was a site for placer mining and many of the fossils found there were collected in outwash resulting from the mining process. Cretaceous outcrops in this area that yield abundant megafossils belong to the Osburger Gulch Member of the Hornbrook Formation. This member is a time-transgressive unit younging to the south. It ranges in age from middle Albian in the Grave Creek area of Oregon to early Coniacian south of Yreka, Siskiyou, California (Fig. 1, locale 3), and in the area just south of Phoenix, the member is Turonian (Nilsen, 1993). In addition, this is low-relief country with low-dipping beds. Ranchers have canals for

water, and during the construction of these canals, workmen probably redistributed the fossils. Because of these problems associated with collecting, Matsumoto (1960, p. 77), working from ammonite collections, assigned two different ages (late Cenomanian and Turonian) for rocks at this locality. He questioned whether the Cenomanian ammonite *Calycoceras* Hyatt, 1900 was from the same locality as the Turonian ones. Considering that all the other ammonites from this locality are Turonian, the holotype of *A. roguensis* is considered to be most probably Turonian.

Yolo Formation.—It crops along Putah Creek and Thompson Canyon near Monticello Dam and Lake Berryessa in western Yolo County, northern California (Fig. 1, locale 10). Popenoe et al. (1960, p. 1525), on the basis of ammonites, assigned this formation to the Turonian.

Morro Redondo Formation.—It crops out in exposures of very limited areal extent on Cedros Island, off the west coast of Baja California, Mexico (Fig. 1, locale 13). Based on gastropods, bivalves, and planktonic foraminifera, Kilmer (1984) assigned this formation to the Turonian.

Guinda Sandstone Member of Rumsey Formation.—Three partial specimens of Paosia californica were collected from UCMP locality A-4856 in this member near Fruto, on the west side of Sacramento Valley in northern California (Fig. 1, locale 9). These specimens, which represent reworked material, are of Turonian age, on the basis of the Turonian bivalve Cucullaea melhaseana Anderson, 1958 found associated with them.

Nanaimo Group.—Two formations in the Nanaimo Group along the eastern side of Vancouver Island, British Columbia (Fig. 1, locale 1), have yielded specimens of *Paosia*. An unnamed formation that crops out on Sidney Island northeast of Victoria and west of San Juan Island (Haggart, 1991a) is of Turonian age (Popenoe et al., 1987; Haggart, 1991b) and contains *Paosia californica*. The Haslam Formation that crops out near Nanaimo is of late Santonian to earliest Campanian age, based on ammonites (Haggart, 1991a).

Williams Formation.—It crops out along the western flank of the Santa Ana Mountains, Orange County, southern California (Fig. 1, locale 12), and consists of the Schulz and the Pleasants Sandstone members. A specimen of *Paosia pentzensis* n. sp. was collected from LACMIP locality 27199. This locality equals locality F38 of Schoellhamer's et al. (1981), which is plotted, on their geologic map, in the basal part of the Schulz Member. Popenoe (personal commun.) believed that the fossils at this locality represent reworked material from the underlying upper part of the Holz Shale Member, and we concur. Although fossils in the upper Holz Shale and the Schulz Member were reported by Saul (1982, fig. 3) as being of middle Campanian age, this age assignment must be adjusted to late early Campanian because of revisions in the Late Cretaceous time scale by Gradstein et al. (1994).

Poorly preserved specimens of *P. pentzensis*? occur in the Pleasants Sandstone Member, which contains the ammonite *Metaplacenticeras pacificum* (Smith, 1900), indicative of the late middle Campanian to early late Campanian (Elder and Saul, 1996).

#### PALEOBIOGEOGRAPHY OF PAOSIA

The geologic occurrences of *Paosia* that we are aware of are listed in Table 1 and summarized graphically in Figure 2. References heavily utilized in our study were Nagao (1934), Delpey (1938), Pchelintsev (1951, 1953), Sohl (1971, 1987), and Kollmann (1992). These works focus mainly on Old World *Paosia* species. Sohl (1971, 1987) and Kollmann (1992) were the only ones of these workers to include any mention of "*Trajanella*" from California.

Paosia has been variously reported as ranging from Cenomanian to Late Cretaceous (Cossmann, 1909), Aptian to Late Cretaceous (Wenz, 1938), Albian to Late Cretaceous (Delpey, 1938), and Barremian to the end of the Maastrichtian (Sohl, 1987). Pchelintsev (1951, 1953, 1963), furthermore, reported the range to be Tithonian (latest Jurassic) to Santonian. Pchelintsev's Tithonian record is based on "Trajanella" vera Pchelintsev, 1927 from the Caucasus Mountains. To this Tithonian record, we add Poasia amygdaloides (Zittel, 1873; Wenz, 1938, p. 375, fig. 891 [as Oonia amygdaloides Zittel, 1873, an example of Oonia Gemmellaro, 1878]; Pchelintsev et al., 1960, pl. 16, figs. 9a, 9b [as O. amygdaloides, an example of Oonia]) from uppermost Tithonian (=Portlandian) strata in the Moravia area of the Czech Republic. Zittel's species is known from well preserved specimens that show the cylindrical last whorl, compressed spire, and prominently sinuous growth lines that are diagnostic of Paosia. It is unfortunate that Wenz (1938) used Zittel's species as a representative example of *Oonia*, rather than illustrating its type species, Melania abbreviata Terquem, 1855 [=Oonia hettangiensis Cossmann, 1909], from the Lower Jurassic (Hettangian). There are at least four homonyms of Melania abbreviata and Cossmann (1909, p. 86) listed them.

Crimea and southeastern France are the only known Neocomian occurrences of *Paosia* (Cossmann, 1907; Pchelintsev, 1931, 1963). The first moderately widespread species is "*Trajanella*" *fraasi* (Dietrich, 1914), of late Aptian to early Albian age in Honshu, Japan, and of Aptian age in Tanganyika, Africa (Kase, 1984). Other Aptian species are known from the vicinity of the Caucasus Mountains, southeastern France, and northeastern Spain (Pchelintsev, 1927; Delpey, 1942; Calzada, 1989).

During the Albian, Paosia was present not only in western Europe (Delpey, 1942; Kollmann, 1979), Crimea and the Caucasus Mountains (Pchelintsev, 1927), but also on the east coast of the Suez Canal (Douvillé, 1916), Madagascar (Delpey, 1949), and northern California. The first documentable record of Paosia on the Pacific Slope of North America is late early Albian P. acuminata in northern California. Its arrival coincided with both a global trend of rising sea level (Haq et al., 1987) and with warm and equable surface waters (Frakes, 1999). A likely dispersal route would have been by way of the easternmost Tethys (Japan) and the northern Pacific gyre. The evidence is that all the early occurrences (Albian and Cenomanian) of Paosia in North America are in southern Oregon and northern California. Earlier southward occurrences are lacking in Baja California, the mainland of Mexico, the Gulf Coast of the United States, and northern South America. In particular, *Paosia* is not present in the upper Aptian Alisitos Formation in Baja California, which has a Tethyan gastropod- and bivalve-rich fauna (Allison, 1955, 1974). If Paosia had arrived onto the Pacific Slope of North America via an equatorial route connected to the western Tethys, there should be some record of it in these low-latitude locales. This late early Albian occurrence, followed by the northern California occurrence of P. colusaensis in the late Albian, corroborates Saul's (1986) suggestion that there is a strong Tethyan component to the Albian faunas of the Pacific slope of North America.

Sohl (1987) reported "*Trajanella*" from the Albian of Angola, Africa. He cited no species, but it is very likely that he based this record on Darteville and Brebion's (1956, p. 41, pl. 3, figs. 4a, 4b) illustrations of *Pterodonta inflata* d'Orbigny (1842), which vaguely resembles a *Paosia*. The high spire with convex whorls, very swollen last whorl, and columellar callus, however, are like features found on the naticiform *Tylostoma* Sharpe, 1849.

During the Cenomanian, *Paosia* continued to be present in western Europe (Geinitz, 1874; Böhm, 1895; Popovici-Hatzeg, 1899; Rahman, 1967), the Caucasus Mountains (Pchelintsev,

TABLE 1-Stage and geographic distribution of species of Paosia.

Stage	Species	Location
Tithonian	P. amygdaloides (Zittel, 1873)	Czech Republic
	P. vera (Pchelinstev, 1927)	Caucasus Mountains
Valanginian	P. alsusensis (Pchelintsev, 1931)	Crimea
Barremian	P. allardi (Cossmann, 1907)	Southeastern France
	P. capduri (Cossmann, 1907)	Southeastern France
	P. glabra (Pchelintsev, 1931)	Crimea
	P. konobensis (Pchelintsev, 1963)	Crimea
Aptian	P. angusta (Pchelintsev, 1927)	Caucasus Mountains
	Possibly P. calafia (Stewart, 1927)	Northern California
	P. clansayesiensis (Delpey, 1942)	Southeastern France
	P. conoidea (Pchelintsev, 1927)	Caucasus Mountains
	P. cristobaldi (Verneuil and Lorière, 1868)	Northeastern Spain
	P. fraasi (Dietrich, 1914) $[= P. japonica$ (Nagao, 1934)]	Tanzania, Africa; Honshu, Japan
Albian	P. acuminata (Anderson, 1958)	Northern California
	P. boulei (Collignon, 1933)	Madagascar
	P. brevispira (Douvillé, 1916)	Egypt (Suez Canal)
	Possibly P. calafia (Stewart, 1927)	Northern California
	P. colusaensis (Anderson, 1958)	Northern California
	P. fraasi (Dietrich, 1914)	Honshu, Japan
	P. pontica (Pchelintsev, 1927)	Caucasus Mountains
	P. komarensis (Pchelintsev, 1927)	Caucasus Mountains
	P. kollmanni new name	Austria
Cenomanian	P. colusaensis (Anderson, 1958)	Northern California
	P. faldaltensis (Böhm, 1895)	Northern Italy
	P. munieri (Popovici-Hatzeg, 1899)	Romania
	P. ornata (Pchelintsev, 1951)	Caucasus Mountains
	P. romani (de Brun and Chatelet, 1926)	Southeastern France
	P. rovikensis (Djalilov, 1977)	Tajikistan
	P. subamphora (Pchelintsev, 1951)	Caucasus Mountains
	P. stoliczkai (Geinitz, 1874) [= P. laubeana (Geinitz, 1874)	Germany and Czech Republic
	and P. paosi (Böhm, 1895)]	
Turonian	P. amphora (d'Orbigny, 1842)	France
	P. californica (Gabb, 1864)	British Columbia to southern California and possibly Cedros Is.,
	1 ( <i>canjonnica</i> (Caco, 1001)	Baja California
	P. gigantea (Stoliczka, 1868)	Southern India; Lebanon
	P. godoganiensis (Pchelintsev, 1951)	Caucasus Mountains
	P. zitteli (Delpey, 1938)	Italy
Coniacian	P. kieslingswaldensis (Weinzettl, 1910)	Poland
	P. ursula (Anderson, 1958)	Northern California
	P.? texana (Roemer, 1852)	Central Texas
Santonian	P. dutoiti (Rennie, 1930)	Pondoland, South Africa
Santoman	P. jacobi (Delpey, 1938)	France
	P. pentzensis n. sp.	British Columbia to southern California
	P. subgigantea (Pchelinstev, 1951)	Caucasus Mountains
Campanian	P. dutoiti (Rennie, 1930)	Pondoland, South Africa
		British Columbia to southern California
	P. pentzensis n. sp. P. sp. Sohl, 1967, 1987	NW Jamaica
	<i>F</i> . sp. 30m, 1907, 1907	

1951, 1953), southwestern Oregon, and northern California. Occurrences in the latter two locales are rare. It also spread to Tajikistan (Djalilov, 1977).

Although Sohl (1987) reported that "*Trajanella*" reached its maximum diversity in Turonian time, our review of the available literature on worldwide occurrences of *Paosia* shows that its maximum diversity was reached during the Albian to Cenomanian. It must be pointed out, however, that it is difficult to determine the stages of some occurrences of *Paosia* because of imprecise stratigraphy and age dating. *Paosia* apparently reached its peak diversity (three species) on the Pacific slope of North America during the Albian, but the age of the type locality of *P. calafia* is poorly constrained.

During the Turonian, *Paosia* was still present in western Europe (Delpey, 1938), the Caucasus Mountains (Pchelintsev, 1951, 1953), and in northern California. It also occurred, for the first time, in Lebanon (Delpey, 1940), southern India (Stoliczka, 1868), southwestern Oregon, southern California, and southern British Columbia. Only a single Pacific Slope of North America Turonian species, *P. californica*, is known, but it was the most common and widespread of any species of *Paosia* from this area. It is found in the Nanaimo basin of Vancouver Island in southern

British Columbia to southern California, and possibly to Cedros Island, Baja California, Mexico.

Stoliczka (1868) reported "Trajanella" gigantea (Stoliczka, 1868, p. 289-290, pl. 21, figs. 3-5 [as Euchrysalis Laube, 1866]) from three localities in the Arrialoor group [Ariyalur Group] in the Cauvery Basin in southern India, and the age of the marine part of this group is Santonian to middle Maastrichtian (Acharyya and Lahiri, 1991; Govinidan et al., 1996; Tewari et al., 1996; Sundaram et al., 2001). Stoliczka's three localities are Anaipadi [Anapaudy], Alundanapooram [Alundalippur], and Comarapolliam. According to the maps and modern lithostratigraphic classification and geological information found in Sundaram et al. (2001), however, two of these localities plot in the Trichonopoly Group rocks that underlie the Ariyalur Group. Specifically, the Anaipadi locality plots in the Turonian, upper part of the Kulakkalnattam Formation, and the Alundanapooram locality plots in the lower Turonian, lower part of this formation. Although Bandel (2000) reported on newly collected gastropods from the Trichno-poly Group, "Trajanella" was not found by him. The Comarapolliam locality could not be found on any map available to us, but probably it too would plot in Turonian rocks.

We know of only three Coniacian occurrences of Paosia. One

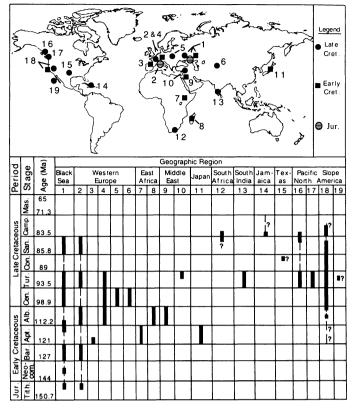


FIGURE 2—Global chronostratigraphic and geographic distribution of *Paosia*. Dashed vertical lines indicate presumed occurrence. 1 = "Black Sea area" = Crimea and Caucasus Mountains; 2 = southeastern France; 3 = northeastern Spain; 4 = Austria, Germany, Czech Republic, and northern Italy; 5 = Romania; 6 = Tajikistan; 7 = Tanzania; 8 = Madagascar; 9 = Suez Canal and Egypt; 10 = Lebanon; 11 = northern Honshu; 12 = Pondoland; 13 = Cauvery Basin; 14 = northwestern Jamaica; 15 = central Texas; 16 = south end of Vancouver Island, British Columbia; 17 = southwest Oregon; 18 = California; and 19 = Cedros Island.

is *P. kieslingswaldensis* (Weinzettl, 1910) from Poland (H. A. Kollmann, personal commun.). The second is *P. ursula* from northern California, and the other is a possible species from Texas. Unfortunately, the basis of this latter record, a single specimen from the Austin Chalk of Comal County, central Texas, is missing its anterior end. This specimen, originally described as *Eulima? texana* Roemer (1852, p. 40, pl. 4, fig. 2), strongly resembles a *"Trajanella,"* as noted by Nagao (1934, p. 241). We concur with Nagao's assessment and questionably assign the species to *Paosia*. Akers and Akers (1997, p. 167, fig. 163), who retained the *E.? texana* identification, also illustrated this specimen, summarized its salient morphologic features, and updated its stratigraphic occurrence.

Santonian occurrences of *Paosia* are limited to the Caucasus Mountains (Pchelintsev, 1951, 1953), France (Delpey, 1938), South Africa (Rennie, 1930), and *P.* sp. indet. from northern California. In addition, *P. pentzensis* n. sp. is known from upper Santonian to lowermost Campanian strata in the Nanaimo Group on the east coast of Vancouver Island, British Columbia.

The occurrence of *P. pentzensis* n. sp. in the Nanaimo Group on Vancouver Island, British Columbia, is the farthest north  $(48^{\circ}N)$  of any species of *Paosia*, but this occurrence must be corrected for post-Late Cretaceous tectonic transport. Ward et al. (1997) reported that, on the basis of paleomagnetic studies, the Nanaimo Group has undergone about 3500 km of northwardly movement from its original position near modern-day Baja California. Kodama and Ward (2001), reported, however, that, on the basis of paleomagnetic inclinations corrected for the effects of burial compaction, the Nanamio Group rocks were no farther south in the Late Cretaceous than northern California (40°N). Our study of *Paosia* helps support this latter work because most Pacific Slope populations of *Paosia* were located in northern California during the Turonian to Campanian, thus a position for Vancouver Island in close proximity to southern Oregon and northern California near these populations seems more parsimonious than a far-south location equivalent to that of modern-day Baja California.

In addition to Paosia pentzensis n. sp., we are aware of only two other Campanian records of Paosia. One is "Trajanella" dutoti Rennie (1930) from near the mouth of the Umzamba River in Pondoland, South Africa. This species is from strata reported as equivalent to the middle or upper Santonian to lower Campanian (Klinger and Kennedy, 1977). The other Campanian record of this genus is T. (Paosia) sp. Sohl (1987) from the Hanover Inlier of northwestern Jamaica. The Hanover Inlier is now referred to as the Lucea Inlier. Sohl gave no additional stratigraphic or chronostratigraphic details. This species is the same as "Trajanella" (Paosia) sp. Sohl (1967) from east of Lucea, Jamaica. The Hanover Inlier is composed of Santonian and Campanian strata (Lewis and Draper, 1990; Wiedmann and Schmidt, 1993) and Sohl's (1987) referral of his "Trajanella" (Paosia) sp. to the Campanian seems valid, but more biostratigraphic details are needed to confirm its geologic age.

Sohl (1987) reported that "*Trajanella*" ranges to the end of the Maastrichtian. He gave no detailed information, but he undoubtedly based the Maastrichtian record on "*Trajanella*" doncieuxi Vidal (1917, p. 11, pl. 4, figs. 3, 4), from the Lérida region of northeastern Spain. Bataller (1949, p. 78–79, fig. on p. 78) also illustrated this species. Vidal's species, which has numerous and very high spire whorls, is a *Pseudomelania* Pictet and Campiche, 1862. We know of no valid Maastrichtian records of *Paosia*.

Sohl (1987, p. 1097) reported that "*Trajanella*" occurs in Peru but cited no species. His reference was probably to *Pseudomelania simplex* Olsson (1944, p. 66–67, pl. 12, fig. 17) from Maastrichtian strata of northern Peru. The spire of this species, however, is much higher than that of *Paosia* and we do not consider Olsson's species to belong to *Paosia*.

*Paosia* is not known from the mainland of Mexico, South America, west Africa, Australia, or New Zealand.

Paosia has long been a gastropod dominantly indicative of tropical waters, because it had a preference for living within the circumequatorial Tethyan Realm biotic province (Sohl, 1971, 1987; Kollmann, 1992), whose approximate latitudinal limits were depicted by Sohl (1987, fig. 1). Some other organisms representative of this realm are larger foraminifera; algal-coral, coralrudist, or rudist-dominated organic framework builders; and actaeonellid and nerineid gastropods. Sohl (1987) placed "Trajanella" in his "Group Two"-type of Tethyan gastropods. According to him, these originated in the Early Cretaceous, became most diverse in the mid-Cretaceous, and declined in diversity and became extinct in the Late Cretaceous. "Group Two" gastropods show a wider latitudinal distribution than some other Tethyan gastropods and range beyond the limits of the framework-building coral and rudist facies into other environments, but rarely into the temperate-tropical transition areas.

The boundaries of the Tethyan Realm varied with time but were generally broadest during the Aptian to Turonian and the narrowest during the Coniacian to Maastrichtian (Sohl, 1987). Northward and southward of the boundary of these Tethyan core areas were transitional regions where mollusks of Tethyan affinities could occur as admixtures with faunas that preferred warm-temperate

conditions (Sohl, 1971, 1987). Sohl (1971, p. 1619) used the fauna from the Bald Hills Member fauna of the Budden Canyon Formation, located approximately 40 degrees north in northern California, as an example of these transitional faunas, with the Tethyan-affinity "Trajanella" (i.e., Paosia acuminata) being one of the key components of the fauna. This present paper adds many new occurrences of Paosia on the Pacific Slope and these occurrences range from Cenomanian to Campanian age. Most of these are between 38 degrees and 42 degrees north, in southern Oregon and northern California (Fig. 1, locales 2 to 11), and were unaffected by tectonic transport. These occurrences support Sohl's (1987) contention that "Trajanella" could go beyond tropical areas and live in temperate-tropical transition areas. Sohl, however, believed that these excursions of the genus into temperate-tropical waters were rare, but the Pacific Slope distribution of Paosia indicates that the genus's distribution was not as restricted as previously implied.

#### SYSTEMATIC PALEONTOLOGY

Phylum MOLLUSCA Linnaeus, 1758 Class GASTROPODA Cuvier, 1797 Superorder CAENOGASTROPODA Cox, 1959 Order NEOTAENIOGLOSSA Haller, 1882 Superfamily PSEUDOMELANIOIDEA Fischer, 1885 Family PSEUDOMELANIIDAE Fischer, 1885

Discussion.—Tracey et al. (1993) reported that this family is a poorly known and probably polyphyletic group of elongate, commonly rather featureless shells, and that its geologic range is late Middle Triassic to late early Miocene. Pseudomelaniid shells are anomphalous, bear sinuous growth lines, and are usually smooth with a flat-sided conical spire, a rounded body-whorl base, and a smooth inner lip without folds.

Pchelintsev (1951) introduced the family name Trajanellidae, consisting of *Paosia* Böhm (1895) and "*Trajanella*" Popovici-Hatzeg, 1899. Then, in a lengthy discussion of this family in Pchelinstev (1953), he inexplicably stated it be new therein. Tracey et al. (1993) included Trajanellidae in Pseudomelaniidae because of so few characters to distinguish between them, and we concur. Taylor and Sohl (1962) retained *Paosia* and "*Trajanella*" in the Pseudomelaniidae.

## Genus PAOSIA Böhm, 1895

*Type species.*—*Natica fadaltensis* Böhm, 1895, by original designation; Late Cretaceous (Cenomanian), northern Italy.

Other species.—See Table 1.

*Diagnosis.*—Elongate-conical (juveniles more ovate); spire high or low; whorls smooth (rarely with spiral grooves) and overlapping slightly; outer lip projected and incurved anteriorly; columella smooth and usually callused; growth lines sinuous.

Description.-Shell medium to moderately large-sized (up to 95 mm height), elongate-conical with possible ontogenetic and adult variation in shape. Pleural angle commonly variable between juvenile and adult stages. Spire high or low, moderately convex or slightly concave. Whorls overlap slightly. Suture slightly to moderately impressed. Sutural slope (=angle between suture and plane perpendicular to axis) on more mature whorls increases rapidly relative to earlier whorls, resulting in suture descending rapidly relative to earlier whorls and, hence, a proportionally taller penultimate whorl than seen on earlier whorls. Last whorl of juveniles ovate to moderately globose; last whorl of adults cylindrical, slightly inflated, and elongate. Whorls smooth, rarely with very fine and closely spaced spiral grooves on spire (juveniles) and adjacent to callus band. Anomphalous. Aperture elliptical, posteriorly constricted, anteriorly rounded; base of aperture Ushaped. Outer lip projected and incurved anteriorly. Columella smooth, very rarely with one low, but distinct protuberance near anterior end on late-stage adults. Columella usually callused. Callus band commonly present, and usually with well-delineated abaxial margin. Growth lines parasigmoidal (reverse S-shaped).

Discussion.—Eulima amphora d'Orbigny, 1842, the type species of "Trajanella" Popovici-Hatzeg, 1899 (by original designation; late Turonian, France), is a Paosia, albeit a tall, cylindrical one, and this shape is the main basis for recognizing Trajanella. In this present study, within large collections of individuals, juveniles are plump and mature specimens are tall and cylindrical. Given the wide range of morphology found within species of Paosia, we believe that Trajanella is a junior synonym. Nagao (1934, p. 240) had the type species of "Trajanella" as "T." munieri Popovici-Hatzeg, 1899, from the lower Cenomanian of Romania. Popovici-Hatzeg (1899, p. 9) clearly designated, however, the type species to be E. amphora d'Orbigny, 1842.

Wenz (1943, p. 1495–1496, fig. 4199) and Sohl (1967, 1987) used *Paosia* as a subgenus of "*Trajanella*," but they did not explain their reasons. Wenz, furthermore, indicated that *Paosia* is the same as *Alpagina* [Munier-Chalmas] Delpey, 1938. Delpey (1938) also used *Paosia* as a subgenus of "*Trajanella*." She differentiated them on the basis of a low swelling on the columella, but we believe that this is not a generic or subgeneric character. She also mentioned that *Paosia* is shorter and rounder than *Trajanella*, but she then stated that there is too much morphologic variation in *Trajanella* to make these characters reliable.

Possible variation in shell shape of *Paosia* during growth is a feature not reported by most workers. If a species of this genus is represented by plentiful specimens, including both juveniles and adults, the age-related variation should be detectable. Kase (1984), for example, reported that "*Trajanella*" fraasi (Dietrich, 1914), which is one of the most common gastropods from the Lower Cretaceous (upper Aptian and lower Albian) Miyako Group in Japan, shows variation in shape during growth, with coeloconoid shells in the early growth stage and cyrtoconoid shells in later growth stage. As will be discussed below, we found variation in the shell shape of the different growth stages of *Paosia californica*, *P. ursula*, and *P. pentzensis* n. sp.

Paosia is similar to the pseudomelaniid Oonia Gemmellaro, 1878, whose geologic range is late Middle Triassic (Ladinian) to Early Cretaceous (Barremian) (Cossmann, 1909; Wenz, 1938). Oonia was especially diverse during the Middle Jurassic (Bathonian) (see Morris and Lycett, 1850; Piette, 1855) and during the Late Jurassic (Kimmeridgian and Tithonian) (see Bigot, 1937; Cox, 1965). By the Early Cretaceous (Valanginian), Oonia was much reduced in diversity (see Choffat, 1886). The youngest species we know of is Barremian/earliest Aptian in age (see Cox, 1954). Based on comparison with Late Jurassic specimens of Oonia from the LACMIP collections, as well as on comparison with illustrations in the literature, Paosia differs from Oonia by having a projected and incurved anterior end of the outer lip, a maximum size that is larger, the spire whorls less elevated, slightly overlapping whorls, ontogenetic change of spire shape from low conical to elongate conical, ontogenetic change in shape of last whorl from subcylindrical to convex, and growth lines of greater sinuosity.

Various species of *Paosia* have been misassigned to somewhat similar genera. These genera are the Pennsylvanian to Late Jurassic (Zilch, 1959) acteonid *Acteonina* d'Orbigny, 1850; the Middle Triassic to Middle Jurassic (Wenz, 1938) subulitid *Euchrysalis* Laube, 1866; the Late Triassic to Cenomanian (Wenz, 1938) pseudomelaniid *Pseudomelania* Pictet and Campiche, 1862; the Eocene to Recent (Wenz, 1938) pyramidellid *Chemnitzia* d'Orbigny, 1839; and the Miocene to Recent (Wenz, 1938) phasianellid *Phasianella* Lamarck, 1804. *Paosia* differs from all of these genera by




FIGURE 3—Albian and Cenomanian species of Paosia from the Pacific Slope of North American. All figures natural size and arranged in increasing specimen size for each species. 1, 2, Paosia acuminata (Anderson, 1958), holotype, CAS 1345.03, CAS loc. 1345, apertural and abapertural views. 3–5, Paosia calafia (Stewart, 1927), North Fork of Cottonwood Creek near Ono, northern California. 3, 4, lectotype, ANSP 4287a, apertural and abapertural views. 5, paralectotype, UCMP 11967 of ?Acteonina pupoides Gabb, 1864, abpertural view of spire. 6–8, Paosia colusaensis (Anderson, 1958). 6, 7, holotype, CAS 1291.05, CAS loc. 1291, apertural and abapertural views. 8, hypotype, LACMIP 9823, LACMIP loc. 23474, apertural view.

having a projected and curved anterior end of the outer lip. Additional differences are listed below. *Paosia* differs from *Acteonina* by having much larger size, generally more inflated shape, rounded rather than tabulate whorls, much more sinuous growth lines, and no columellar fold(s). *Paosia* differs from *Euchrysalis* by having a much larger size and an overall elongate-conical shape rather than a spindle shape. *Paosia* differs from *Pseudomelania* by having much fewer and less convex spire whorls. *Paosia* differs from *Chemnitzia* by having a much larger size, a much less acuminate shell, a proportionally larger aperture, and absence of collabral ribs. *Paosia* differs from *Phasianella* by having sinuous growth lines, much less convex whorls, and an absence of spiral sculpture.

*Paosia* can resemble high-spired forms of *Tylostoma* Sharpe, 1849, whose geologic range is Late Jurassic (Kimmeridgian) (Cossmann, 1925) to early Paleocene (Danian) (Kollmann and Peel, 1983) and whose distribution is Tethyan and marginally Tethyan (Cossmann, 1925). *Paosia* differs from *Tylostoma* by having a less plump last whorl, no varices on the last whorl, a projected and incurved outer lip, usually more sinuous growth line, spire whorls that slightly overlap, less impressed sutures, and more common presence of a callus band. *Tylostoma* is an enigmatic naticiform genus that most workers, until recently, believed to be a naticid. Kase and Ishikawa (2003) reported *Tylostoma* to be an ampullospirid, but Squires and Saul (2004) reported it to be a tylostomatid.

*Paosia* is similar to the Late Cretaceous (Cenomanian to Late Cretaceous) (Cossmann, 1904) *Pterodonta* d'Orbigny, 1842. *Paosia* differs from the enigmatic and poorly defined *Pterodonta* by having a much less globose adult last whorl, lower spire, anterior end of outer lip projected and incurved, a more sinuous growth line, and in lacking an umbilicus. Kollmann (1985) placed *Pterodonta* in the stromboidean family Columbellinidae Fischer, 1884.

*Paosia* resembles the Jurassic to Miocene (Wenz, 1943) naticiform pseudamurid (see Bandel, 1999) *Ampullina* Bowdich, 1822, but differs by having a parasigmoidal growth line (rather than a prosocline one), a callus band, and a projected and curved anterior end of the outer lip. *Paosia* is somewhat similar to the smooth-shouldered species of the Cenomanian to Maastrichtian (Sohl and Kollmann, 1985) actaeonellid *Trochactaeon (Trochactaeon)* Meek, 1863, but differs by having a callus band, a projected and curved anterior end of the outer lip, and no columellar folds.

## PAOSIA ACUMINATA (Anderson, 1958) Figure 3.1, 3.2

Trajanella acuminata ANDERSON, 1958, p. 161–162, pl. 21, fig. 5. non Trajanella acuminata KOLLMANN, 1979, p. 44, pl. 6, figs. 72, 73 = Paosia kollmanni new name.

*Diagnosis.*—Large *Paosia* with subturreted and acuminate spire.

Description.—Shell large (estimated 100 mm in height), elongate conical. Protoconch unknown. Pleural angle approximately 29 degrees. Teleoconch whorls approximately eight, sides flattish to lowly convex. Suture weakly? impressed. Spire acuminate and subturreted. Last whorl cylindrical. Whorls smooth. Aperture and growth line unknown.

Type locality.—CAS loc. 1345 (exact location unknown).

Material examined.—Holotype, CAS 1345.03, only known specimen.

Occurrence.—Upper lower Albian (Brewericeras hulenense zone). Budden Canyon Formation, Chickabally Mudstone Member, Texas Springs, southwest of Redding, Shasta County, northern California.

Discussion.-The holotype is a weathered, incomplete adult

specimen 82 mm in height, 30 mm in diameter, and consisting of approximately seven whorls. Even though it is missing its aperture, Anderson described it as being elongate-ovate. The figure that accompanies his description also shows that the aperture is missing. Anderson (1958) described the growth lines as vertical, but what he observed are actually vertical lineations imparted by weathering on a patch of shell on the last whorl. The anterior parts of some of the upper spire whorls appear slightly concave, but this is likely due to weathering.

Kollmann (1979) named a *Trajanella acuminata* Kollmann (1979, p. 44–45, pl. 6, figs. 72, 73) from middle Albian to lower Cenomanian strata of northern Austria, but Kollmann's name is a junior homonym of Anderson's (1958) name. We change, therefore, the name *T. acuminata* Kollmann to *Paosia kollmanni* new name. *Paosia acuminata* differs from *P. kollmanni* n. name by having subturreted spire whorls and more distinct sutures.

#### PAOSIA CALAFIA (Stewart, 1927) Figure 3.3-3.5

?Acteonina pupoides GABB, 1864, p. 113, pl. 19, fig. 67.
Acteonina pupoides GABB, 1869, p. 173, pl. 28, fig. 57.
non Acteonina pupoides D'ORBIGNY, 1850, p. 176, pl. 288, figs. 1, 2.
"Acteonina" calafia STEWART, 1927, p. 432, pl. 21, fig. 12.
Acteonina calafia STEWART. ANDERSON, 1938, p. 136.
Acteonina califia STEWART. ANDERSON, 1958, p. 158.

Diagnosis.—Very small Paosia with an overall pupoid shape. Description.—Shell small (up to 21 mm in height), pupoidshaped. Protoconch unknown. Pleural angle 65 degrees. Teleoconch whorls approximately five. Suture slightly to moderately impressed; suture descends more rapidly on last whorl than elsewhere. Whorls smooth, overlapping slightly. Shell height/shell diameter ratio approximately 1.6. Spire low to moderately low, approximately 17 percent of shell height. Penultimate whorl swollen; last whorl flat-sided and cylindrical. Aperture crudely comma-shaped. Outer lip thin? Columella smooth with thin callus. Callus band weakly developed, abaxial margin well delineated. Growth line incompletely known, prosocline near suture with small abapertural bend immediately next to suture.

*Type locality.*—"North Fork of Cottonwood Creek, Shasta County," northern California (Gabb, 1864, p. 114) (location very poorly known, see "Stratigraphy").

*Material examined.*—Lectotype ANSP 4287a, designated here; paralectotype ANSP 4287b, designated here; and paralectotype UCMP 11967; all from the type locality.

Occurrence.—Possibly Aptian or Albian. North Fork of Cottonwood Creek, Bald Hills near Ono, Shasta County, northern California.

Discussion.—Even though Stewart (1927) did not state that calafia is a replacement name for the preoccupied name Acteonina pupoides d'Orbigny, 1850, he mentioned that Gabb's name was a homonym, chose a holotype from among Gabb's specimens, and put Gabb's name in synonymy without question. According to ICZN Article 72e (Ride et al., 1985), a replacement name must have the same type specimen as the name that is being replaced. Gabb, however, did not select a holotype for pupoides. We, therefore, select ANSP 4287a as the lectotype of pupoides, and this specimen is the same one that was picked by Stewart as the holotype of his calafia. Thus, the ICZN rule is followed.

Only three specimens of *P. calafia* are known. They are small in size and are probably juveniles. All were collected by Gabb and indicated to be from the North Fork of Cottonwood Creek, but the exact location of the type locality is not defined (see "Stratigraphy"). No additional specimens of this species have been collected since Gabb's original work in 1864.

One of Gabb's (1864) specimens (ANSP 4287a =lectotype of

Acteonina calafia) (Fig. 3.3, 3.4) served as the basis for a line drawing (Gabb, 1869, pl. 28, fig. 57) and this specimen is nearly complete. The curvature of its spire slightly to the right is probably the result of postburial compaction because the other specimens of this species have normal spires. Why Gabb did not initially include this particular specimen is unknown, but perhaps it was not cleaned of matrix until later. The second of Gabb's specimens (UCMP 11967) (Fig. 3.5) served as the basis for a line drawing (Gabb, 1864, pl. 19, fig. 67), but this specimen lacks most of the last whorl. The third specimen (ANSP 4287b) of Gabb's (1864) original material is missing the last whorl.

We considered the possibility that the specimens of *P. calafia* might be the tips of *P. acuminata* and *P. calafia*. However, the upper spire whorls of *P. calafia* are shorter than the corresponding ones on *P. acuminata*.

As mentioned under "Stratigraphy," the exact geologic age of *P. calafia* is unknown. In addition to the North Fork of Cottonwood Creek locale, Anderson (1958) reported this species from the Peterson Ranch area north of Sites, Colusa County, northern California, and from an area west of Phoenix, Jackson Creek, southwestern Oregon. No available material supports the occurrences of *P. calafia* at either of these localities. In the absence of such specimens, we consider that Anderson might have mistaken poorly preserved specimens of *P. californica* for *P. calafia*.

### PAOSIA COLUSAENSIS (Anderson, 1958) Figure 3.6–3.8

Acteonina colusaensis ANDERSON, 1958, p. 158, pl. 21, fig. 14. Trajanella californica (GABB). MURPHY AND RODDA, 1960, p. 839–841, pl. 101, fig. 30.

*Diagnosis.*—Small *Paosia*, both juveniles and adults tear-shaped with relatively high spire.

Description.-Shell small (up to 51.5 mm in height), tearshaped. Protoconch unknown. Pleural angle 68 degrees on juveniles (less than 40 mm in height), approximately 53 degrees on late juvenile or early adult. Teleoconch whorls approximately six. Suture impressed, descending more rapidly on last whorl than elsewhere. Whorls overlap slightly. Whorls smooth, except for occasional incised growth line. Shell height/shell diameter ratio approximately 1.6 on juveniles, approximately 2.1 on adults. Spire moderately low, approximately 22 to 25 percent of shell height; spire profile overall concave on juveniles, much less so on adults. Last whorl swollen in juveniles, becoming narrower and more elongate in adults. Aperture crudely comma-shaped, posteriorly constricted. Outer lip thin, long, with anterior end projected and incurved. Columella smooth with callus. Callus band well developed, abaxial margin well delineated. Growth lines parasigmoidal, with strongest deflections at medial part of last whorl and adjacent to callus-band margin.

*Type locality.*—CAS loc. 1291 (exact location unknown, see "Stratigraphy").

Material examined.—Holotype, CAS 1291.05; hypotype, LAC-MIP 9823, LACMIP loc. 23474; and two CAS specimens: 1291.07 (CAS loc. 1291) and 69111.03 (CAS loc. 69111).

Occurrence.—Upper Albian to Cenomanian. UPPER ALBIAN TO CENOMANIAN: Budden Canyon Formation, Bald Hills Member, North Fork of Cottonwood Creek, Bald Hills near Ono, Shasta County, northern California. PROBABLY UPPER AL-BIAN TO LOWER CENOMANIAN (UNDIFFERENTIATED): Great Valley Group, either in lower part of informal Antelope Shale, "Peterson Ranch," or in submarine-slump deposits containing reworked late Albian fossils in basal part of Venado Sandstone Member of informal Cortina Formation, north of Sites, Colusa County, northern California (type locality area).

Discussion.—The holotype is a nearly complete juvenile specimen 36 mm in height, 12.5 mm in diameter, and consisting of six whorls. Specimen CAS 1291.07 is also a juvenile and from the same locality. The other two studied specimens are early adults and both are from North Fork of Cottonwood Creek.

Compared to our description of *P. colusaensis*, Murphy and Rodda (1960, p. 841) likewise noted "a great deal of variation in the inflation of the spire height even in specimens from a single locality," and, furthermore, they commented that "the amount of variation between specimens from a single locality is as much as the variation among specimens of all localities."

Paosia colusaensis is similar to Paosia californica but differs by being smaller, having a more inflated last whorl, and having no spiral grooves on the last whorl.

# PAOSIA CALIFORNICA (Gabb, 1864) Figure 4.1-4.16

Acteonina californica GABB, 1864, p. 114, pl. 19, fig. 68; ANDERSON, 1958, p. 156-157, pl. 29, fig. 1.

'Acteonina'' californica GABB. STEWART, 1927, p. 433, pl. 24, fig. 21. Acteonina bellavistana ANDERSON, 1958, p. 157, pl. 29, fig. 2.

Acteonina berryessensis ANDERSON, 1958, p. 157, pl. 29, fig. 3. Acteonina yrekensis ANDERSON, 1958, p. 157–158, pl. 75, fig. 2.

Acteonina roguensis ANDERSON, 1958, p. 158, pl. 30, figs. 5, 5a.

Oonia? californica (GABB). JONES, SLITER, and POPENOE, 1978, pl. 1,

fig. 12. non "Trajanella" californica (GABB). MURPHY AND RODDA, 1960, p. 839-841, pl. 101, fig. 30 = P. colusaensis (ANDERSON, 1958).

Diagnosis.—Medium Paosia, both juveniles and adult relatively elongate with high spire and moderately convex cylindrical last whorl; some specimens with portions of shell covered by very fine spiral grooves and some adults with last whorl nearly parallel sided.

Description.-Shell medium, commonly no larger than 65 mm in height (rarely up to 85 mm in height, estimated), elongateconical to subcylindrical. Protoconch unknown. Pleural angle approximately 51 degrees on early juveniles (less than 50 mm height), 22 to 46 degrees on adults (rarely less than 35 degrees). Teleoconch whorls approximately seven. Suture moderately impressed to somewhat adpressed, descending more rapidly on last whorl than elsewhere. Whorls overlap slightly. Whorls commonly smooth, except for occasional growth rugae and incised growth lines. Whorls of late juvenile and early adult specimens occasionally with numerous, very fine, and closely spaced spiral grooves on spire whorls and posterior part of last whorl near aperture of specimens and on anterior part of last whorl adjacent to callus band. Shell height/shell diameter ratio approximately 2.0. Spire moderately high, approximately 27 to 32 percent of shell height. Spire whorls flattish to moderately convex, becoming more convex on more mature whorls. Last whorl slightly swollen to nearly parallel sided. Aperture crudely comma-shaped. Outer lip thin, interior smooth, anterior end projecting and curved. Columella smooth with moderately thin but distinct callus. Callus band weakly to moderately well developed, abaxial margin weakly to well delineated. Growth lines parasigmoidal, with strongest deflections at medial part of last whorl and adjacent to callusband margin.

Type locality.—Of californica, CAS loc. 31918; of roguensis, CAS loc. 61906; of bellavistana, CAS loc. 1293; of berryessensis, CAS loc. 31920; of yrekensis, CAS loc. 61847.

Material examined.-Lectotype, UCMP 11968, designated here; "neotype," CAS 31918.01 of californica; holotype, CAS 61906.01 of roguensis; holotype, CAS 1293.01 of bellavistana; holotype, CAS 31920.01 of berryessensis; holotype, CAS 61847.01 of yrekensis; hypotypes, LACMIP 8071-8075 (see caption of Fig. 4 for localities); and 124 uncatalogued specimens (most from LACMIP collection).

Occurrence.---Upper Cenomanian to Turonian. UPPER CEN-OMANIAN: Hornbrook Formation, Osburger Gulch Sandstone Member, Jackson County, southwestern Oregon; Great Valley Group, upper part of informal Antelope Shale, near Sites, Colusa County, northern California (new information). TURONIAN: Unnamed formation of Nanamio Group at Hamley Point, Sidney Island, one of the southernmost Gulf Islands, south of Nanaimo and north of Victoria, east coast of Vancouver Island, British Columbia (new information); possibly the Hornbrook Formation, Osburger Gulch Sandstone Member, "Forty-nine mine" near Phoenix, Jackson County, southwestern Oregon; Hornbrook Formation, Osburger Gulch Member, near Yreka, Siskiyou County, northern California; Redding Formation, Frazier Siltstone Member, east of Redding, Shasta County, northern California; Great Valley Group, reworked specimens in Rumsey Formation (informal), Guinda Sandstone Member near Fruto, Glenn County, northern California (new information); Cortina Formation (informal), Venado Sandstone Member, near Sites, Colusa County, and near Fruto, Glenn County, northern California; Yolo Formation, Thompson Canyon, Yolo County, northern California; Great Valley Group, near Martinez, Contra Costa County (lectotype locality area) and Benicia, Solano County, northern California; Ladd Formation, lower Holz Shale, Santa Ana Mountains, Orange County, southern California (new information); and possibly Morro Redondo Formation, Cedros Island, Baja California, Mexico.

Discussion.-Many of the studied specimens are incomplete and weathered. Those from British Columbia have been somewhat crushed. The most numerous ones are from east of Redding in northern California. Growth series of specimens occur in the Little Cow Creek area, east of Redding, at LACMIP localities 10735, 10738, and 15736.

As described above, there is considerable variation in shape between juvenile and adult specimens and there is variation in shape among adult specimens. Stewart (1927, p. 433) noticed a "considerable variation in the height of the spire" of the specimens comprising just the primary type material of P. californica.

Having ample specimens and growth series available for study enabled us to put the holotypes of Acteonina roguensis (Fig. 4.1, 4.2), Acteonina bellavistana (Fig. 4.7, 4.8), A. berryessensis (Fig. 4.9, 4.10), and A. yrekensis (Fig. 4.13, 4.14) into synonymy with P. californica. The holotype of A. berryessensis is an example of one of the more subcylindrical adult forms of P. californica.

There has been confusion regarding the primary type material of this species. Gabb (1864) reported that a total of six specimens were found by him at various localities in northern California: near Martinez in Contra Costa County, 3.2 km north of Benicia in Solano County, and a single specimen 12.8 km north of Yreka, Siskiyou County. He did not designate a holotype. Gabb's (1864, pl. 19, fig. 68) outline drawing was made from several fragmentary specimens and, according to Anderson (1958), from two or more localities. Stewart (1927) reported that two [actually there are three] of the six specimens are in the ANSP collection and contained in a box labelled "Benicia," and that five fragmentary specimens are at UCMP and are labeled in Gabb's handwriting, 'eight miles north of Yreka and Martinez." Anderson (1958) surmised that "eight miles north of Yreka" evidently referred to the Hagerdorn Ranch, 6.4 km north of Montagu, Siskiyou County, where Late Cretaceous mollusks are plentiful. The holotype of Acteonina yrekensis is from the Hagerdorn Ranch.

Anderson (1958, p. 156, pl. 29, fig. 1) choose a specimen from the Yolo Formation at Thompson Canyon, Yolo County (CAS 31918) as the "neotype" of *A. californica* (Fig. 4.16). Anderson's designation, however, is invalid because Gabb's original material




FIGURE 4—Turonian Paosia californica (Gabb, 1864) from the Pacific Slope of North America. All figures natural size and arranged in increasing specimen size for each species. 1, 2, holotype, CAS 61906.01 of Acteonina roguensis Anderson, 1958, CAS loc. 445, apertural and abapertural views. 3, 4, hypotype, LACMIP 8071, LACMIP loc. 17741, apertural and abapertural views. 5, hypotype, LACMIP 8072, LACMIP loc. 10735, longitudinal section showing columella. 6, hypotype, LACMIP 8073, LACMIP loc. 15839, apertural view. 7, 8, holotype, CAS 1293.01 of Acteonina bellavistana Anderson, 1958, CAS loc. 1293, apertural and abapertural views. 9, 10, holotype, CAS 31920.01 of Acteonina berryessensis Anderson, 1958, CAS loc. 31920, apertural and abapertural views. 11, hypotype, LACMIP 8074, LACMIP loc. 10728, apertural view. 12, hypotype, LACMIP 8075, LACMIP loc. 10726, apertural view. 13, 14, holotype, CAS 61847.01 of Acteonina yrekensis Anderson, 1958, Hagerdorn Ranch near Yreka, northern California, apertural and abapertural views. 15, lectotype, UCMP 11968, northeast of Martinez, northern California, left-lateral view. 16, "neotype," CAS 31918.01 of Acteonina californica Gabb, 1864, CAS loc. 31918, apertural view.

had not been lost. In addition, Anderson's proposed "neotype" is not from any of the localities listed by Gabb. Stewart did not select a lectotype from Gabb's material. We have studied Gabb's Martinez and Benicia specimens, and all are very poorly preserved. The best preserved one is from the Martinez material and we designate it (UCMP 11968) as the lectotype (Fig. 4.15).

Acteonina roguensis was originally based on a single, early juvenile specimen from the "Forty-nine mine" near Phoenix, Jackson County, southwestern Oregon. During this present study, we came across two other specimens from this same locality (CAS 445). These additional specimens are both late juveniles.

A tip of a specimen of *Paosia* sp. from the Morro Redondo Formation at the southeast corner of Cedros Island, Baja California, Mexico, was referred to as *Oonia*(?) sp. by Kilmer (1984, p. 32). This specimen is possibly *P. californica*.

Paosia californica is similar to "Trajanella" laubeana (Geinitz, 1874, pl. 53, fig. 1a, 1b [as Euchrysalis]) from Cenomanian strata of Germany, western Austria, Czech Republic, and northern Italy. For synonyms of "T." laubeana see Rahman (1967, p. 38-39) and Kollmann (1979, p. 45). Paosia californica differs from "T." laubeana by having a wider pleural angle, anterior end of outer lip projecting and incurved, and rarely occurring, faint spiral lirae on the spire whorls.

Paosia californica is also very similar to "Trajanella" dutoiti Rennie (1930, p. 210–211, pl. 24, figs. 16–18) from strata in Pondoland, South Africa, that are correlative (Klinger and Kennedy, 1977) to the upper Santonian to lower Campanian. Paosia californica differs from "T." dutoiti by having a less projecting anterior end of the outer lip, as well as having rarely occurring, faint spiral lirae on the spire whorls.

Paosia californica is similar to "Trajanella" (Paosia) sp. Sohl (1987, fig. 6, in part), from presumably the lower Campanian Lucea Inlier [formerly Hanover Inlier] of northwestern Jamaica. Paosia californica differs from the Jamaican species, whose upper spire is missing, by having a more distinct suture.

*Paosia californica* is the most widespread and abundant species of *Paosia* from the Pacific Slope of North America.

PAOSIA URSULA (Anderson, 1958) Figure 5.1–5.11

Acteonina ursula ANDERSON, 1958, p. 158, pl. 63, fig. 4. Acteonina ursulagorda ANDERSON, 1958, p. 159, pl. 63, fig. 5.

Diagnosis.—Medium Paosia, low spired; juveniles tear-shaped, adults moderately swollen cylindrical shape.

Description.—Shell medium (up to 64.7 mm in height), overall shape changing with growth stage, juveniles (less than 50 mm in height) moderately tear-shaped to broadly tear-shaped, adults moderately swollen cylindrical. Protoconch unknown. Pleural angle approximately 60 degrees on juveniles, approximately 70 degrees on adults. Teleoconch approximately seven whorls. Suture moderately impressed to somewhat adpressed; on some larger specimens suture descends more rapidly on last whorl than elsewhere. Whorls smooth, except for occasional incised growth line. Shell height/shell diameter approximately 1.7 on juveniles, approximately 1.8 on adults. Spire whorls slightly concave to flattish, becoming slightly convex with growth. Spire moderately low, approximately 20 percent of shell height on juveniles, approximately 17 percent on adults. Last whorl rather swollen on juveniles, becoming less so but more elongate on adults. Aperture crudely comma-shaped. Outer lip thin, interior smooth, anterior end projecting and incurved. Columella smooth with moderately thin but distinct callus. Callus band moderately to well developed, abaxial margin well delineated. Growth lines parasigmoidal, with strongest deflections at medial part of last whorl and adjacent to callus-band margin.

*Type locality.*—Of *ursula* and *ursulagorda*, both from CAS loc. 31210.

Material examined.—Of ursula, holotype, CAS 31210.01; of ursulagorda, holotype, CAS 31210.02; hypotypes, LACMIP 8076–8078 (see caption of Fig. 5 for localities); and 67 uncatalogued LACMIP specimens.

Occurrence.—Coniacian. Redding Formation, Bear Creek Sandstone Member of Haggart (1986) (=type locality area) and Member IV of Matsumoto and Popenoe *in* Matsumoto (1960), both east of Redding, Shasta County, northern California.

Discussion.—This species is most abundant at LACMIP locality 10816 in Member IV, where 30 specimens, which form a growth series, were collected. Seventeen specimens were collected from LACMIP locality 10758 in the Bear Creek Sandstone Member. Additional Bear Creek Sandstone Member specimens were collected from LACMIP localities 10821 and 15795.

The more globose specimens (e.g., holotype of *P. ursulagorda*) of *Paosia ursula* are similar to *Paosia fadaltensis* (Böhm, 1895, p. 146, pl. 15, figs. 1–4; Wenz, 1943, fig. 4199), the type species of *Paosia*, from Turonian strata of the southern Alps. These globose specimens of *P. ursula* differ from *P. fadaltensis* by having a much smaller size and a more distinct suture.

### PAOSIA PENTZENSIS new species Figure 5.12-5.17


Eoacteon cf. linteus CONRAD. LUDVIGSEN AND BEARD, 1994, p. 93-94, fig. 58, two views; 1997, p. 112-113, fig. 69, two views.

*Diagnosis.*—Large *Paosia*, high-spired; juveniles tear-shaped, adults very elongate-cylindrical shape.

Description.—Large (up to 97 mm in height). Protoconch apparently domal and smooth. Pleural angle approximately 63 degrees on juveniles (less than 65 mm in height), approximately 37 degrees on adults. Teleoconch whorls approximately seven. Suture moderately impressed; whorls slightly overlapping. Whorls smooth. Shell height/shell diameter approximately 1.9 in juveniles, approximately 2.5 in adults. Spire moderately high, approximately 27 percent of shell height on juveniles, approximately 27 percent on adults. Last whorl swollen-ovate in juveniles and early adults, elongate-cylindrical in adults with nearly parallel sides. Aperture crudely comma-shaped, posteriorly constricted. Outer lip thin, interior smooth; anterior end projecting and incurved.

FIGURE 5—Coniacian, Santonian, and Campanian species of *Paosia* from the Pacific Slope of North America. All figures natural size and arranged in increasing specimen size for each species. *1–11, Paosia ursula* (Anderson, 1958). *1,* 2, hypotype, LACMIP 8076, LACMIP loc. 24104, apertural and abapertural views. *3, 4,* hypotype, LACMIP 8077, LACMIP loc. 10816, apertural and abapertural views. *5, 6,* holotype, CAS 31210.02 of *Acteonina ursulagorda* Anderson, 1958, CAS loc. 31210, apertural and abapertural views. *7, 8,* holotype, CAS 31210.01 of *Acteonina ursula* Anderson, 1958, CAS loc. 31210, apertural and abapertural views. *9–11, Paosia ursula,* hypotype LACMIP 8078, LACMIP loc. 10816, apertural, right-lateral, and abapertural views. *12–17, Paosia pentzensis* n. sp. *12, 13,* paratype, RBCM.EH2003.005.0001, GSC loc. 103851, apertural and abapertural views. *14, 15,* paratype, LACMIP 7316, LACMIP loc. 17611, apertural and abapertural views. *16, 17,* holotype, LACMIP 7315, LACMIP loc. 17611, apertural and abapertural views.

SQUIRES AND SAUL—CRETACEOUS GASTROPOD PAOSIA



Columella smooth with small, distinct protuberance near anterior end on late-stage adults. Anterior of last whorl with callus band, abaxial margin well delineated. Growth lines parasigmoidal, with strongest deflection coincident with medial part of last whorl; adaxially bent adjacent to callus band.

*Etymology.*—The species is named for the Pentz area, Butte County, northern California.

*Types.*—Holotype, LACMIP 7315 (nearly complete adult of seven whorls, 94.6 mm in height, 37 mm in diameter); paratype, LACMIP 7316, LACMIP loc. 17611; paratype, RBCM.EH2003.005.0001 [=VIPM 045], GSC loc. 103851.

Other material examined.—Two uncatalogued LACMIP specimens (discussed below).

Occurrence.—Upper Santonian to lower Campanian, and possibly middle Campanian. UPPER SANTONIAN TO LOWER-MOST CAMPANIAN: Haslam Formation of Nanamio Group at Brannan Lake, west of Nanaimo, along east side of Vancouver Island, British Columbia. LOWER CAMPANIAN: Chico Formation, Pentz Road member (informal), at Pentz, Butte County, northern California (type locality area); Ladd Formation, upper Holz Shale Member, including fossils derived from this member and redeposited in upper lower Campanian basal conglomerate of Williams Formation, Schulz Member, Santa Ana Mountains, Orange County, southern California. POSSIBLY UPPER MID-DLE CAMPANIAN: Williams Formation, lower part of Pleasants Sandstone Member, Santa Ana Mountains, Orange County, southern California.

Discussion.—Paratype, RBCM.EH2003.005.0001 (Fig. 5.12, 5.13) is a juvenile from the Haslam Formation. It is the same specimen figured by Ludvigsen and Beard (1994, 1997) and identified by them as "*Eoacteon* cf. *linteus.*" *Eoacteon linteus* (Conrad, 1858, p. 334, pl. 35, fig. 10; Sohl, 1964, p. 289, pl. 47, figs. 5, 10–12) from upper Maastrichtian strata in Mississippi, however, is characterized by incised punctate spiral grooves, as well as a columella with one fold not visible at the aperture.

One of the uncatalogued specimens of *P. pentzensis* n. sp. is from the middle Holz Shale Member at LACMIP locality 10093 and is of early Campanian age. The other uncatalogued specimen is from LACMIP locality 27199 in the Schluz Member of the Williams Formation and probably represents material reworked from the underlying upper lower Campanian, upper Holz Shale Member. This latter specimen is the only confirmed specimen of the new species from southern California.

Two additional specimens might be the new species. Both are internal molds. One is from the upper Holz Shale Member at LACMIP locality 22949 and is of early Campanian age. This specimen is missing its spire, but its 45-mm-wide last whorl is the largest known for this species. The other internal mold is from LACMIP locality 10119 in the lower part of the Pleasants Sandstone Member, and this part of the formation is upper middle Campanian.

On the basis of the adult size, *P. pentzensis* n. sp. is most similar to *P. acuminata*, but the former commonly has a wider pleural angle, and the uppermost spire is not as acuminate nor subturreted. On the basis of overall shape, *P. pentzensis* n. sp. is most similar to *P. californica*, but the former differs by having a much larger size, wider pleural angle on juvenile specimens, and better-developed callus. In addition, on same-sized individuals about 60 to 70 mm in shell height (i.e., juveniles of *P. pentzensis* n. sp. and adults of *P. californica*), *P. pentzensis* n. sp. has a more convex last whorl. Early adult specimens (approximately 65 mm in height) of the new species are very similar to adult specimens (approximately 50 mm in height) of *Paosia colusaensis*, but older adults of the new species are much larger and have a very elongate and cylindrical last whorl, rather than a moderately swollen one.

The new species is very similar to "Trajanella" dutoiti Rennie

(1930, p. 210–211, pl. 14, figs. 16–18) from middle or upper Santonian to lower Campanian strata in Pondoland, South Africa. The new species differs from "T." *dutoiti* by having a narrower last whorl on adult specimens. Both species reach approximately the same large size, with the new species being slightly larger. In addition, the new species has a wider and more distinct callus and the anterior end of the outer lip is projected. On "T." *dutoiti*, the medial part of the extreme anterior part of the aperture is projected.

The new species is similar to "*Trajanella*" (*Paosia*) sp. Sohl (1987, fig. 6, in part; = "*Trajanella*" (*Paosia*) sp. Sohl, 1967, p. 5, pl. 1, fig. 8) from Campanian strata in the Lucea Inlier [=Hanover Inlier], east of Lucea, northwestern Jamaica. Sohl's (1967, 1987) referral of "*Trajanella*" (*Paosia*) sp. to the Campanian was based on the co-occurrence of the "*Trajanella*" with a species of *Turritella*, but more biostratigraphic details are needed to confirm the geologic age. *Paosia pentzensis* n. sp. has a narrower last whorl on adult specimens than does the Jamaican material. Both species reach approximately the same large size (i.e., 90 to 95 mm in height). The morphology of the upper spire of the Jamaican species is not known.

## PAOSIA species indeterminate

Discussion.—Early spire whorls of two Paosia specimens from LACMIP locs. 23623 and 23625 in the middle Santonian part of the Musty Buck Member of the Chico Formation do not have enough of the shell present to be assigned to species.

#### ACKNOWLEDGMENTS

Access to collections was provided by L. T. Groves (LACMIP), C. S. Hickman (UCMP), and P. Roopnarine (CAS). Loan of specimens was provided by L. T. Groves, D. Ewan (UCMP), J. DeMouthe (CAS), E. Benamy (ANSP), G. Beard (VIPM), J. Haggart (GSC), and E. Göhre (Oroville, California). Hard-to-find literature was obtained via interlibrary loans provided by M. S. Griffen (LACM Library). Hard-to-find literature was also provided from private libraries by R. E. Petit (North Myrtle Beach, South Carolina) and A. Mazaev (Paleontological Institute, Russian Academy of Sciences, Moscow). Additional aid in obtaining hard-to-find literature was provided by L. T. Groves and H. A. Kollmann (Natural History Museum of Vienna, Austria). Key input in recognizing that Paosia and Trajanella are synonymous was provided by H. A. Kollmann. Translation of Russian literature was provided by A. Oleinik (Florida Atlantic University, Boca Raton, Florida), G. Khanjian (Northridge, California), and S. and B. Papazyan (Northridge, California). Information about southern India localities was provided by G. V. R. Prasad (Department of Geology, University of Jammu, India). D. Fuller (Department of Geography, California State University, Northridge) gave valuable assistance in the preparation of Figure 2. The manuscript benefited from comments by T. Kase and H. A. Kollmann.

#### REFERENCES

- ACHARYYA, S. K., AND T. C. LAHIRI. 1991. Cretaceous paleogeography of the Indian subcontinent; a review. Cretaceous Research, 12:3–26.
- AKERS, R. E., AND T. J. AKERS. 1997. Texas Cretaceous gastropods. Houston Gem and Mineral Society, Paleontology Section, Texas Paleontology Series Publication, 6, 340 p.
- ALLISON, E. C. 1955. Middle Cretaceous Gastropoda from Punta China, Baja California, Mexico. Journal of Paleontology, 29:400-432.
- ALLISON, E. C. 1974. The type Alisitos Formation (Cretaceous, Aptian-Albian) of Baja California and its bivalve fauna, p. 21–59. *In* G. Gastil and J. Lillegraven (eds.), Geology of Peninsular California. Pacific Section, AAPG, SEPM, and SEG Guidebook. Los Angeles, California.
- ANDERSON, F. M. 1938. Lower Cretaceous deposits in California and Oregon. Geological Society of America Special Papers, 16, 339 p.
- ANDERSON, F. M. 1958. Upper Cretaceous of the Pacific coast. Geological Society of America Memoir, 71, 378 p.

- BANDEL, K. 1999. On the origin of the carnivorous gastropod group Naticoidea (Mollusca) in the Cretaceous with description of some convergent but unrelated groups. Greifswalder Geowissenschaftliche Beiträge, 6:143–175, pls. 1–4.
- BANDEL, K. 2000. Some gastropods from the Trichinopoly Group Tamil Nadu, India and their relation to those from the American Gulf Coast. Memoir Geological Society of India, 46:65-111.
- BATALLER, J. R. 1949. Sinopsis de las especies nuevas del Cretácio de España. Pars VIII-Mollusca, 2, Gasteropoda, p. 91-148. In Anales de la Escuela de Perito Agrícolas y de Especialidades Agropecuarias y de los Servicios Téchicos de Agricultura. Diputacion Provincial de Barcelona. Barcelona.
- BIGOT, A. 1937. Pseudomélaniadés des sables Séquaniens de Cordebugle (Calvados). Bulletin de la Société Géologique de France, série 5, 7: 425-431
- BÖHM, G. 1895. Beiträge zur Kenntniss der Kreide in den Südalpen. I. Die Schiosi- und Calloneghe-Fauna. Palaeontographica, 41:81-148.
- BOWDICH, T. E. 1822. Elements of Conchology, Including the Fossil Genera and Animals. 2 Volumes. J. Smith, Paris, 119 p.
- BROWN, R. D. JR., AND E. I. RICH. 1960. Early Cretaceous fossils in submarine slump deposits of Late Cretaceous age, northern Sacramento Valley, California. U.S. Geological Survey Professional Paper, 400-B: B318-B320.
- BROWN, R. D. JR., AND E. I. RICH. 1961. Geologic map of the Lodoga Quadrangle, Glenn and Colusa counties, California. U.S. Geological Survey Map, OM-210.
- CALZADA, S. 1989. Gasterópodes del Aptiense inferior de Forcall (Castelleon, España). Batalleria, 2:3-22
- CHOFFAT, P. 1886-1902. Recueil d'Études Paléontologiques sur la Fauna Crétacique du Portugal. Espèces Nouvelles ou Peu Connues, de la Fauna Crétacique du Portugal. Première Série. Portugal Commissão do Servio Geologico, 1, 171 p.
- COLLIGNON, M. 1933. Fossiles Cénomaniens d'Antsatramahvelona (province d'Analalava, Madagascar). Annales Géologiques de Service des Mines Madagascar, 3:1-59.
- CONRAD, T. A. 1858. Observations on a group of Cretaceous fossil shells, found in Tippah County, Mississippi, with descriptions of fifty-six new species. Journal of the Philadelphia Academy of Natural Sciences, series 2, 3:323-336.
- COSSMANN, M. 1904. Essais de Paléontologie Comparée. Privately published, Paris, tome 6, 151 p.
- COSSMANN, M. 1907. Description des gastropodes & pélécypodes, p. 6-42. In Le Barrêmien Supérieur à Faciès Urgonien de Brouzet-lez-Alais (Gard). Mémories de la Société Géologique de France, 37:6-42.
- COSSMANN, M. 1909. Essais de Paléoconchologie Comparée. Privately published, Paris, tome 8, 248 p.
- COSSMANN, M. 1925. Essais de Paléoconchologie Comparée. Les Presses Universitaires de France, Paris, tome 13, 345 p.
- Cox, L. R. 1954. Lower Cretaceous Mollusca from Pointe-à-Pierre, Trinidad. Journal of Paleontology, 28:622-636.
- Cox, L. R. 1959. Thoughts on the classification of the Gastropoda. Proceedings of the Malacological Society of London, 33:239-261.
- Cox, L. R. 1960. General characteristics of Gastropoda, p. 184-1169. In R. C. Moore (ed.), Treatise on Invertebrate Paleontology, Pt. I, Mollusca 1. Geological Society of America and University of Kansas Press, Lawrence.
- Cox, L. R. 1965. Jurassic Bivalvia and Gastropoda from Tanganyika and Kenya. Bulletin of the British Museum (Natural History) Geology Supplement, 1:1-231.
- CUVIER, G. L. C. 1797. Tableau Élémentaire de l'Histoire Naturelle des Animaux [des Mollusques]. Baudonin, Paris, 710 p.
- DARTEVILLE, E., AND P. BREBION. 1956. Mollusques fossiles du Crétacé de la Côte occidentale d'Afrique du Cameroun à l'Angola. I. Gasteropodes. Annales du Musée Royal du Congo Belge Tervuren, Sciences Géologiques, 15:1-128.
- DE BRUN, P., AND C. CHATELET. 1926. Le Cénomanien de Montfaucon (Gard). Travaux de Laboratoire Géologie de la Faculte des Sciences de Lyon, Fascicule 9, Mémoire 8, 117 p.
- DELPEY, G. 1938. Trajanella Popovici-Hatzeg genre méditerrranéen du Crétacé superieur. Bulletin de la Société Géologique de France, série 5, 8:297-303
- DELPEY, G. 1940. Les Gastéropodes Mésozoïques de la Région Libanaise, p. 5-292. In E. Gasse and seven others, Études Paléontologiques. Tome

III. Notes et Mémoires de la Section d'Études Géologiques, Haut-Commissariat de la République Française en Syrie et au Liban, Paris.

- DELPEY, G. 1942. Études sur les gastéropodes Albiens. Annales de l'Université de Grenoble, Section Sciences-Médecine, 18:35-58.
- DELPEY, G. 1949. Gastéropodes Mésozoïques de l'ouest de Madagascar. Annales Géologiques du Service des Mines, 15:1-35.
- DIETRICH, W. O. 1914. Die Gastropoden der Tendaguruschichten, der Aptstufe und der Oberkreide im südlichen Deutsch-Ostafrika. Archiv für Biontologie, Berlin, 3:97-153.
- DJALILOV, M. R. 1977. Cretaceous gastropods from southeastern central Asia. Akademia Nauk Tadzhik SSR, 202 p. (In Russian) D'ORBIGNY, A. 1839. Mollusques. *In* P. B. Webb and S. Berthelt (eds.),
- Histoire Naturelle des Ilses Canaries, tome 2, 152 p.
- D'ORBIGNY, A. 1842-1843. Paléontologie Française. Terrains Crétacés. Tome 2, Gastéropodes. Chez l-auteur et Arthus-Bertrand, Paris, 456 p.
- D'ORBIGNY, A. 1850. Prodrome de Paléontologie Stratigraphique Universelle des Animaux Mollusques et Rayonnés. Tomes 1 et 2. Masson, Paris.
- DOUVILLÉ, H. 1916. Les terrains secondaires dans le Massif du Moghara a l'est de l'Isthme de Suez. Mémoire Academie des Sciences, Paris, série 2, 54:1-184.
- ELDER, W. P., AND L. R. SAUL. 1996. Taxonomy and biostratigraphy of Coniacian through Maastrichtian Anchura (Gastropoda: Aporrhaidae) of the North American Pacific slope. Journal of Paleontology, 70:381-399.
- FISCHER, P. 1880-1887. Manuel de Conchyliologie et de Paléontologie Conchyliologique. F. Savy, Paris, 1369 p.
- FRAKES, L. A. 1999. Estimating the global thermal state from Cretaceous sea surface and continental temperature data, p. 49-57. In E. Barrera and C. C. Johnson (eds.), Evolution of the Cretaceous Ocean-Climate System. Geological Society of America Special Paper, 332.
- GABB, W. M. 1864. Description of the Cretaceous fossils. California Geological Survey, Palaeontology, 1:57-243.
- GABB, W. M. 1869. Cretaceous and Tertiary fossils. California Geological Survey, Palaeontology, 2:1-299.
- GEINITZ, H. B. 1874. Das Elbthalgebirge in Sachsen. Erster Theil. Der Untere Quaderersandstein. VII. Gasteropoden. Paleontographica, 20: 237-276, 67 pls.
- GEMMELLARO, G. G. 1878. Sui fossili del calcare cristallino delle Montagne del Casale e di Bellampo nella provincia di Palermo. Giornale di Scienze Naturali ed Economiche, Palermo, 13:116-212.
- GHOSH, B., AND D. R. LOWE. 1993. The architecture of deep-water channel complexes, Cretaceous Venado Sandstone Member, Sacramento Valley, California, p. 51-65. In S. G. Graham and D. R. Lowe (eds.), Advances in the Sedimentary Geology of the Great Valley Group, Sacramento Valley, California. Pacific Section, SEPM Book 73. Los Angeles, California.
- GOVINIDIAN, A., C. N. RAVINIDRAN, AND M. K. RANGARAJU. 1996. Cretaceous stratigraphy and planktonic foraminiferal zonation of Cauvery basin, south India. Memoir Geological Society of India, 37:155-187.
- GRADSTEIN, F. M., F. P. AGTERBERG, J. G. OGG, J. HARDENBOL, P. VAN VEEN, J. THIERRY, AND Z. HUANG. 1994. A Mesozoic time scale. Journal of Geophysical Research, series B, 99:24,051-24,074.
- HAGGART, J. W. 1986. Stratigraphy of the Redding Formation of northcentral California and its bearing on Late Cretaceous paleogeography, p. 161-178. In P. L. Abbott (ed.), Cretaceous Stratigraphy Western North America. Pacific Section, SEPM, Book 46. Los Angeles, California.
- HAGGART, J. W. 1991a. Biostratigraphy of the Upper Cretaceous Nanaimo Group, Gulf Islands, British Columbia, p. 223-256. In P. L. Smith (ed.), A Field Guide to the Paleontology of Southwestern Canada. University of British Columbia, Vancouver.
- HAGGART, J. W. 1991b. A new assessment of the ages of the basal Nanaimo Group, Gulf Islands, British Columbia. Geological Survey of Canada, Current Research Paper (part E), 91-1E:77-82.
- HALLER, B. 1882. Zur Kenntniss der Muriciden. Eine vergleichend-anatomische Studie, 1, Theil, Anatomie des Nervensystemes. Denkschriften der kaiserlichen Akademie der Wissenschaften, Wien. Mathematisch-Naturwissenschaftliche Klasse, 45:87-106.
- HAQ, B. U., J. HARDENBOL, AND P. R. VAIL. 1987. Chronology of fluctuating sea levels since the Triassic. Science, 235:1156-1167
- HYATT, A. 1900. Cephalopoda, p. 502-592. In K. A. Zittel (ed.), Textbook of Paleontology. Volume 1, Pt. 2. MacMillan, London.
- JONES, D. L., M. A. MURPHY, AND E. L. PACKARD. 1965. The Lower

Cretaceous (Albian) ammonite genera *Leconteites* and *Brewericeras*. U.S. Geological Survey Professional Paper, 503-F:F1-F21.

- JONES, D. L., W. V. SLITER, AND W. P. POPENOE. 1978. Mid-Cretaceous (Albian to Turonian) biostratigraphy of northern California. Annales du Muséum l'Histoire Naturelle de Nice, 4:xxii.1-xxii.13.
- KASE, T. 1984. Early Cretaceous marine and brackish-water Gastropoda from Japan. National Science Museum (Tokyo), 263 p.
- KASE, T., AND M. ISHIKAWA. 2003. Mystery of naticid predation history solved: evidence from a "living fossil" species. Geology, 31(5):403–406.
- KILMER, F. H. 1984. Geology of Cedros Island, Baja California, Mexico. Privately published, Arcata, California, 69 p.KLINGER, H. C., AND W. J. KENNEDY. 1977. Upper Cretaceous ammo-
- KLINGER, H. C., AND W. J. KENNEDY. 1977. Upper Cretaceous ammonites from a borehole near Richards Bay, South Africa. Annals of the South African Museum, 72:69–107.
- KODAMA, K. P., AND P. D. WARD. 2001. Compaction-corrected paleomagnetic paleolatitudes for Late Cretaceous rudists along the Cretaceous California margin: evidence for less than 1,500 km of post-Late Cretaceous offset for Baja British Columbia. Geological Society of America Bulletin, 113:1171–1178.
- KOLLMANN, H. A. 1979. Gastropoden aus den Losensteiner Schichten der Umgebung von Losenstein (Oberösterreich). Teil 3, Cerithacea (Mesogastropoda). Annalen des Naturhistorischen Museum Wien, 82: 11-51.
- KOLLMANN, H. A. 1985. Upper Cretaceous gastropods from excavations for the Highway A10 (Charente, France). Cretaceous Research, 6:85– 111.
- KOLLMANN, H. A. 1992. Distribution of gastropods within the Cretaceous Tethyan realm, p. 95–128. *In* New Aspects on Tethyan Cretaceous Fossil Assemblages. Band 9. Schriften reihe der Erdwissenschaftlichen Kommissionen der Österreichische Akademie der Wissenschaften, Austria.
- KOLLMANN, H. A., AND J. S. PEEL. 1983. Paleocene gastropods from N\u00fcgssuaq, west Greenland. Gronlands Geologiske Undersogelse Bulletin, 146:1-115, 259 figs.
- LAMARCK, J. B. 1804. Mémoires sur les fossiles des environs de Paris. Annales de Muséum National d'Histoire Naturelle Paris, tome 4, variously paged. Reprinted 1978, Paleontological Research Institution, Ithaca, New York.
- LAUBE, G. C. 1866. Die Fauna de Schichten von St. Cassian. Ein Beitrag zur Paläontologie der alpinen Trias. Denkschriften Akademie der Wissenschaften, Wien, Mathemathisch-Naturwissenschaftliche Klasse, 25: 1-76.
- LEWIS, J. F., AND G. DRAPER. 1990. Geology and tectonic evolution of the northern Caribbean margin, p. 77–140. *In* G. Dengo and J. E. Case (eds.), The Caribbean Region. The Geology of North America, Volume H. Geological Society of America, Boulder, Colorado.
- LINNAEUS, C. 1758. Systema Naturae per Regna Tria Naturae, Editio decima, reformata, Volume 1, Regnum Animale. Laurentii Salvii, Stockholm, 824 p.
- LOWE, D. R. 1972. Implications of three submarine mass-movement deposits, Cretaceous, Sacramento Valley, California. Journal of Sedimentary Petrology, 42:89-101.
- LUDVIGSEN, R., AND G. BEARD. 1994. West Coast Fossils. A Guide to the Ancient Life of Vancouver Island. Whitecap Books, Vancouver, 194 p.
- LUDVIGSEN, R., AND G. BEARD. 1997. West Coast Fossils. A Guide to the Ancient Life of Vancouver Island (second edition). Harbour Publishing, Madeira Park, British Columbia, 216 p.
- MATSUMOTO, T. 1960. Upper Cretaceous Ammonites of California, Pt. 3, Memoirs of the Faculty of Science, Kyushu University, series D, Geology, Special Volume 2, 204 p.
- MEEK, F. B. 1863. Remarks on the family Actaeonidae, with descriptions of some new genera and subgenera. American Journal of Science, series 2, 35:84–94.
- MERRIAM, C. W. 1941. Fossil turritellas from the Pacific coast region of North America. University of California Publications, Bulletin of the Department of Geological Sciences, 26:1–214.
- MORRIS, J., AND J. LYCETT. 1850. A monography of the Mollusca from the Great Oolitse, chiefly from Minchinhampton and the coast of Yorkshire, Pt. 1, Univalves. Paleontolographical Society (Monograph), London, 130 p.
- MURPHY, M. A., AND P. U. RODDA. 1960. Mollusca of the Cretaceous

Bald Hills Formation of California. Journal of Paleontology, 34:835-858.

- MURPHY, M. A., P. U. RODDA, AND D. M. MORTON. 1969. Geology of the Ono Quadrangle, Shasta and Tehama counties, California. California Division of Mines and Geology Bulletin, 192, 28 p.
- NAGAO, T. 1934. Cretaceous Mollusca from the Miyako District, Honshu, Japan. Journal of the Faculty of Science, The Hokkaido Imperial University, series 4, 2:177-277.
- NILSEN, T. H. 1993. Stratigraphy of the Cretaceous Hornbrook Formation, southern Oregon and northern California. U.S. Geological Survey Professional Paper, 1521:1–89.
- OLSSON, A. A. 1944. Contributions to the paleontology of northern Peru, Pt. VII, The Cretaceous of the Paita region. Bulletins of American Paleontology, 28:1–146.
- PCHELINTSEV, V. F. 1927. The Jurassic and Lower Cretaceous fauna of the Crimea and the Caucasus. Mémoires du Comité Géologique, n. s., 172:1–320.
- PCHELINTSEV, V. F. 1931. Gastropoda from the Upper Jurassic and Lower Cretaceous beds of the Crimea. Central Geological-Prospecting Research Institute, Geologic Map Sector, Leningrad, 252 p. (In Russian; n. spp. descriptions summarized in English)
- PCHELINTSEV, V. F. 1951. Families Tylostomidae, Trajanellidae in the Upper Cretaceous of the southern Caucasus and middle Asia, p. 255– 282. In Research Papers of the Institute of Geology of the Georgian SSR, Tbilisi. (In Russian)
- PCHELINTSEV, V. F. 1953. The gastropod fauna of the Upper Cretaceous deposits of the southern Caucasus and central Asia. Akademia Nauk SSSR, Geologicheskiy Muzey imeni A. P. Karpinskogo Monograph, series 1, 391 p. (In Russian)
- PCHELINTSEV, V. F. 1963. Mesozoic Gastropoda from the Crimean Mountains. Akademia Nauk SSSR, Geologicheskiy Muzey, 133 p. (In Russian)
- PCHELINTSEV, V. F., I. A. KOROBKOV, N. S. VOLKOVA, V. A. VOSTO-KOVA, L. V. MIRONOVA, N. K. OVECHKIN, AND A. I. SUKHOVA. 1960. Mollyuski-Bryukhonogie, Osnovy Paleontologii. Gosudarstvennoe Nauchno-tekhnicheskoe izdatel'stvo literatury po geologii i okhrane nedr. Moscov, Volume 4, 360 p.
- PICTET, F. J., AND G. CAMPICHE. 1862. Description des fossiles du terrain Crétacé des environs de Sainte-Croix, p. 237–548. In F. J. Pictet (eds.), Matériaux pour la Paléontologie Suisse ou Recueil de Monographies sur les Fossiles du Jura et des Alpes. Série 3, Partie 2, Livraisons 9– 10. H. Georg, Geneva, Switzerland.
- PIETTE, E. 1855. Observations sur les étages inférieurs du terrain Jurassique dans les départements des Ardennes et de l'Aisne. Bulletin de la Société Géologique de France, série 2, 12:1083-1112.
- PONDER, W. F., AND A. WARÉN. 1988. Appendix. Classification of the Caenogastropoda and Heterostropha—a list of the family-group names and higher taxa, p. 288–326. *In* W. F. Ponder (ed.), Prosobranch Phylogeny. Malacological Review, Supplement 4.
- POPENOE, W. P., R. W. IMLAY, AND M. A. MURPHY. 1960. Correlation of the Cretaceous formations of the Pacific coast (United States and northwestern Mexico). Bulletin of the Geological Society of America, 71:1491–1540.
- POPENOE, W. P., L. R. SAUL, AND T. SUSUKI. 1987. Gyrodiform gastropods from the Pacific coast Cretaceous and Paleocene. Journal of Paleontology, 61:70–100.
- POPOVICI-HATZEG, V. 1899. Contribution a l'étude de la faune du Crétacé supérieur de Roumanie, environs de Campulung et de Sinaia. Mémoires de la Société Géologique de France, 20, 20 p.
- RAHMAN, A. 1967. Die Gastropoden der Oberkreide (ober-Cenoman) von Hölzelsau bei Niederndorf in Tirol. Mitteilungen der Bayerischen Staatssammlungen für Paläontologie und hist. Geologie, 7:23–134.
- RENNIE, J. V. L. 1930. New Lamellibranchia and Gastropoda from the Upper Cretaceous of Pondoland (with an appendix on some species from the Cretaceous of Zululand). Annals of the South African Museum, 28:159–260.
- RIDE, W. D. L., C. W. SABROSKY, G. BERNARDO, R. V. MELVILLE, J. O. CORLISS, J. FOREST, K. H. L. KEY, AND C. W. WRIGHT. 1985. International Code of Zoological Nomenclature (third edition). International Trust for Zoological Nomenclature, London, 338 p.
- RODDA, P. U. 1959. Geology and paleontology of a portion of Shasta County, California. Unpublished Ph.D. dissertation, University of California, Los Angeles, 204 p.

This content downloaded from 69.167.109.125 on Fri, 19 Apr 2013 16:46:39 PM All use subject to JSTOR Terms and Conditions

- ROEMER, F. 1852. Die Kreidebildungen von Texas, und ihre Organischen Einschlusse. Adolph Marcus, Bonn, 100 p.
- SAUL, L. R. 1978. The north Pacific Cretaceous trigoniid genus Yaadia. University of California Publications in Geological Sciences, 119:1-65.
- SAUL, L. R. 1982. Water depth indications from Late Cretaceous mollusks, Santa Ana Mountains, California, p. 69-76. In D. L. Bottjer, I. P. Colburn, and J. D. Cooper (eds.), Late Cretaceous Depositional Environments and Paleogeography, Santa Ana Mountains, Southern California. Pacific Section, SEPM, Field Trip Volume and Guidebook, Los Angeles, California.
- SAUL, L. R. 1986. Pacific west coast Cretaceous molluscan faunas: time and aspect of changes, p. 131-135. In P. L. Abbott (ed.), Cretaceous Stratigraphy Western North America. Pacific Section, SEPM, Book 46, Los Angeles, California.
- SAUL, L. R., AND R. L. SQUIRES. 2003. New Late Cretaceous cerithiform gastropods from the Pacific slope of North America. Journal of Paleontology, 77(3):442-453.
- SCHOELLHAMER, J. E., J. G. VEDDER, R. F. YERKES, AND D. M. KINNEY. 1981. Geology of the northern Santa Ana Mountains, California. U.S. Geological Survey Professional Paper, 420-D, 109 p.
- SHARPE, D. 1849. On Tylostoma, a proposed genus of gasteropodous mollusks. Quarterly Journal of the Geological Society of London, 5: 376-380.
- SMITH, J. P. 1900. The development and phylogeny of Placenticeras. Proceedings of the California Academy of Sciences, series 3, 1:180-240.
- SOHL, N. F. 1964. Neogastropoda, Opistobranchia and Basommatophora from the Ripley, Owl Creek, and Prairie Bluff formations. U.S. Geological Survey Professional Paper, 331-B, 344 p.
- SOHL, N. F. 1967. On the Trechmann-Chubb controversy regarding the age of the "Carboniferous Shale" of Jamaica. Journal of the Geological Society of Jamaica, 9:1-10.
- SOHL, N. F. 1971. North American Cretaceous biotic provinces delineated by gastropods. Proceedings of the North American Paleontological Convention, 50:1610-1638.
- SOHL, N. F. 1987. Cretaceous gastropods: contrasts between Tethys and the temperate provinces. Journal of Paleontology, 61:1085-1111
- SOHL, N. F., AND H. A. KOLLMANN. 1985. Cretaceous actaeonellid gastropods from the Western Hemisphere. U.S. Geological Survey Professional Paper, 1304, 104 p.
- SQUIRES, R. L., AND L. R. SAUL. 1997. Late Cretaceous occurrences on the Pacific slope of North America of the melanopsid gastropod genus Boggsia Olsson, 1929. The Veliger, 40:193-202.
- SQUIRES, R. L., AND L. R. SAUL. 2001. New Late Cretaceous gastropods from the Pacific slope of North America. Journal of Paleontology, 75: 46-55.
- SQUIRES, R. L., AND L. R. SAUL. 2003a. New Late Cretaceous epitoniid and zygopleurid gastropods from the Pacific slope of North America. The Veliger, 46:20-49.
- SQUIRES, R. L., AND L. R. SAUL. 2003b. Additions to Late Cretaceous shallow-marine gastropods from California. The Veliger, 46:145-161.
- SQUIRES, R. L., AND L. R. SAUL. 2004. Uncommon Cretaceous naticiform gastropods from the Pacific Slope of North America. The Veliger. 47: 21 - 37
- STEWART, R. B. 1927. Gabb's California fossil type gastropods. Proceedings of the Academy of Natural Sciences of Philadelphia, 78(for 1926): 287 - 447
- STOLICZKA, F. 1867-1868. Cretaceous fauna of southern India. Volume 2. The Gastropoda. Memoirs of the Geological Survey of India, Palaeontologia Indica, series 5, 497 p.
- SUNDARAM, R., R. A. HENDERSON, K. AYYASAMI, AND J. D. STILWELL. 2001. A lithostratigraphic revision and palaeoenvironmental assessment of the Cretaceous System exposed in the onshore Cauvery basin, southern India. Cretaceous Research, 22:743-762
- TAYLOR, D. W., AND N. F. SOHL. 1962. An outline of gastropod classification. Malacologia, 1:7-32.
- TERQUEM, M. O. 1855. Paléontologie de l'étage inférieur de la formation liasique de la province de Luxembourg, Grand-Duché (Hollande) et de Hettange, du département de la Moselle. Mémories de la Société de France, série 2, 5:219-342.
- TEWARI, A., M. B. HART, AND M. P. WATKINSON. 1996. A revised lithostratigraphic classification of the Cretaceous rocks of the Trichinopoly district, Cauvery basin, southeast India, p. 789-800. In J. Pandey, R.

J. Azmi, A. Bhandari, and A. Dave (eds.), Contributions to the XV Indian Colloquium on Micropalaeontologic Stratigraphy. Palaeontological Society of India, Dehra Dun.

- TRACEY, S., J. A. TODD, AND D. H. ERWIN. 1993. Mollusca: Gastropoda, p. 131-167. In M. J. Benton (ed.), The Fossil Record 2. Chapman and Hall, London.
- VERNEUIL, E., AND G. LORIÈRE. 1868. Descriptions des fossiles du Néocomien supérieur de Utrillas et ses environs (Province de Teruel). Monnoyer, Le Mans, 30 p.
- VIDAL, L. M. 1917. Nota paleontológica sobre el Cretáceo de Cataluña. Asociacion Espana para el Progresso de la Ciencias, Congreso de Sevilla, 19 p.
- WARD, P. D., J. M. HURTADO, J. L. KIRSCHVINK, AND K. L. VEROSUB. 1997. Measurements of the Cretaceous paleolatitude of Vancouver Island: consistent with the Baja-British Columbia hypothesis. Science, 227:1642-1645.
- WEINZETTL, V. 1910. Gastropoda Ceského Krídového útvaru. Palaeontographica Bohemiae, 8:1-56.
- WENZ, W. 1938-1944. Gastropoda. Teil 1: Allgemeiner Teil und Prosobranchia, p. 1-1639. In O. H. Schindewolf (ed.), Handbuch de Paläozoologie, Band 6. Gebrüder Borntraeger, Berlin. Reprinted 1960-1961.
- WIEDMANN, J., AND W. SCHMIDT. 1993. Upper Cretaceous ammonites from Jamaica and their stratigraphic and paleogeographic implications, p. 77-91. In R. M. Wright and E. Rodinson (eds.), Biostratigraphy of Jamaica. Geological Society of America Memoir, 182.
- ZILCH, A. 1959-1960. Gastropoda. Teil 2: Euthyneura, p. 1-834. In O. H. Schindewolf (ed.), Handbuch de Paläozoologie, Band 6. Gebrüder Borntraeger, Berlin.
- ZITTEL, K. A. 1873. Palaeontologische Studien über de Grenzschichten der Jura- u. Kreideformation im Gebiete der Karpathen, Alpen und Appeninen. Abteilung 3, Die Gastropoden der Stramberger Schichten. Palaeontologische Mitteilungeu Museum des Bayerischen Staates, 2: 311-491.
- ACCEPTED 4 SEPTEMBER 2003

#### APPENDIX

Localities Cited.

Localities are LACMIP, unless otherwise stated. All the quadrangle maps listed below are U.S. Geological Survey maps

CAS 445. [=CAS 61906].—At the old "Forty-nine mine" 3.2 km south of Phoenix, Jackson County, southwest Oregon. Turonian. Collectors: Unknown.

CAS 1291.-Peterson ranch, 6.4 km north of Sites, west side of Sacramento Valley, Colusa County, northern California. "Locality" probably along west section line of sec. 33, T18N, R4W, Lodoga Quadrangle (15 minute, 1943). Great Valley Group, Cenomanian fossiliferous strata with lenses containing reworked late Albian fossils. Collectors: Unknown.

CAS 1293.-1.6 km north of Fraziers Corners (Bella Vista), Shasta County, northern California. Redding Formation, Frazier Siltstone Member. Turonian. Collector: B. L. Cunningham.

CAS 1345.-In sandstone on southwest side of road leading to Centerville, SE1/4 of SW1/4 of sec. 30, T31N, R5W, Redding Quadrangle (7.5 minute, 1969), at Texas Springs, 3.2 km southeast of Centerville, southeast of Ono, Shasta County, northern California. Budden Canyon Formation, Chickabally Mudstone Member. Age: Late early Albian. Collector: F. M. Anderson.

CAS 31210.-Bear Creek, a little below mouth of Snow Creek, above Inwood, Whitmore Quadrangle (15 minute, 1956), Tehama County, northern California. Redding Formation, Bear Creek Sandstone Member. Coniacian. Collectors: W. B. Aldrich and S. McKoy.

CAS 31918. [=CAS 31920].-Nodular body of fossiliferous sandstone in Thompson Canyon, a small tributary of Putah Creek, 0.8 km west of the Napa-Yolo County line, and about same distance north of main stream, 183 m west and 366 m north from southeast corner of sec. 20, T8N, R2W, Monticello Dam Quadrangle (7.5 minute, 1959), Yolo County, northern California. Yolo Formation. Turonian. Collector: W. E. Kennett, July 1943.

CAS 31920.—See CAS 31918. CAS 61847.—Hagerdorn Ranch, 6.4 km north of Montague, Siskiyou County, northern California. Hornbrook Formation, Osburger Gulch Member. Turonian. Collector: unknown.

CAS 61906 .--- See CAS 445.

CAS 69111.—North Fork of Cottonwood Creek, Shasta County, northern California.

GSC 103851.—Lower shale quarry, Dumont Road, southwest of Brannan Lake, just west of Nanaimo, British Columbia, Canada (approximate coordinates latitude 49°11'45", longitude 124°06'00"W). Haslam Formation. Age: Late Santonian to earliest Campanian. Collector: G. Beard, 5 November 1982.

10019. [=CIT 89].—Sandstone above basal conglomerate, 259 m south and 472 m east of northwest corner of sec. 29, T5S, R7W, El Toro Quadrangle (7.5 minute, 1949), Orange County, Santa Ana Mountains, southern California. Williams Formation, lower part of Pleasants Sandstone Member. Age: Late middle Campanian. Collector: B. N. Moore, 1928.

10093. [=CIT 1035]. Pebbly lens near top of shale series below crest of ridge on first prominent NE-SW spur north of Santiago Creek near its junction with Harding Creek. Approximately 914 m straight west of the dam in Harding Canyon, El Toro Quadrangle (7.5 minute, 1968), Santa Ana Mountains, Orange County, southern California. Middle Holz Shale Member. Ladd Formation, middle Holz Shale Member. Age: Early Campanian. Collector: W. P. Popenoe, 9 April 1934.

10726.  $[=CIT \ 1032]$ .—Shales exposed in left bank of Dry Creek, to the east of the road and 2.1 km north of Bellavista [=Fraziers Corners], NW1/4 of SW1/4 of sec. 5, T32N, R3W, Millville quadrangle (15 minute, 1953), Shasta County, northern California. Redding Formation, Frazier Siltstone Member. Turonian. Collectors: W. P. Popenoe and W. Findlay, 30 August 1933.

10728. [=CIT 1190].—553 m N16°20' east of southeast corner of sec. 6, T32N, R3W, Millville quadrangle (15 minute, 1953), Shasta County, northern California. Redding Formation, Frazier Siltstone Member. Turonian. Collectors: W. P. Popenoe and C. Ahlroth, 19 June 1936.

10735. [=CIT 1212].—Hard sandy concretions in shale banks of gullies in pasture, about 1.2 km west of Alturas-Redding Highway bridge over Salt Creek, and 0.4 km south of highway, approximately 3.2 km northeast of Bellavista [=Frazier's Corners], SE1/4 of NE1/4 of sec. 4, T32N, R3W, Millville Quadrangle (15 minute, 1953), Shasta County, northern California. Redding Formation, Frazier Siltstone Member. Age: Turonian. Collectors: W. P. Popenoe and C. Ahlroth, 7 July 1936.

10738. [=CIT 1221].—About 0.4 km north of the Alturas-Redding Highway U.S. 299 and 2.6 km by road northeast of Bellavista [=Fraziers Corners], south-facing shale bank along small stream, NW1/4 of NW1/4 of sec. 9, or NE1/4 of NE1/4 of sec. 8, T32N, R3W, Millville quadrangle (15 minute, 1953), Shasta County, northern California. Redding Formation, Frazier Siltstone Member. Turonian. Collectors: W. P. Popenoe and C. Ahlroth, 29 June 1936.

10758. [=CIT 1596].—Float boulder in creek bed at forks of Snow and North Bear creeks, 381 m east and 838 m south of the northwest corner of sec. 7, T31N, R1E, Whitmore Quadrangle (15 minute, 1956), Shasta County, northern California. Redding Formation, Member V. Age: Late Coniacian. Collectors: W. P. Popenoe and W. M. Tovell, 10 September 1941.

10816.  $[=CIT \ 1007]$ .—Hard limey sandstone outcropping on lower slope of hills north of Oak Run, approximately 0.4 km S26°E of northwest corner of sec. 16, T32N, R2W, Millville Quadrangle (15 minute, 1953), Shasta County, northern California. Redding Formation, Member IV. Age: Coniacian. Collector: W. P. Popenoe and D. W. Scharf, 9 August 1931.

10821.—Float boulder in stream bed of Pine Timber Gulch at 341 m elevation, approximately in center of southeast quarter of sec. 8, T31N, R1W, Whitmore Quadrangle (15 minute, 1956), Shasta County, northern California. Redding Formation, Member V. Age: Probably late Coniacian. Collectors: W. P. Popenoe and V. Church, 11 August 1936.

15736.—Little Cow Creek, Millville Quadrangle (15 minute, 1958), Shasta County, northern California. Redding Formation, Frazier Siltstone Member. Age: Turonian. Collectors: Humble Oil Company employees, circa 1953–1954.

15795.—North Fork of Bear Creek, NW1/4 of SW1/4 of sec. 7, T31N, R1E, Whitmore Quadrangle (15 minute, 1956), Shasta County, northern California. Redding Formation, Member V. Age: Late Coniacian. Collector: Unknown.

15839.—Bed of Swede Creek, 549 m north and 137 m east of southwest corner of sec. 4, T32N, R2W, Millville quadrangle (15 minute, 1953), Shasta County, northern California. Redding Formation, Frazier Siltstone Member. Turonian. Collectors: W. P. Popenoe and M. A. Murphy, 1 June 1951.

17611.—Outcrop in streambed of Dry Creek, 472 m south and 152 m east of northwest corner of sec. 36, T21N, R3E, Cherokee Quadrangle (7.5 minute, 1970), Pentz area, Butte County, northern California. Chico Formation, Pentz Road member (informal). Age: Early Campanian. Collector: E. Göhre, 2000–2002.

17741. [=USGS M-174].—In contorted, deformed mudstone 640 m north, 137 m west of southeast corner of sec. 8, T18N, R4W, north side of Hunter Creek gorge through Logan Ridge, Lodoga quadrangle (15 minute, 1943), Glenn County, northern California. Cortina Formation (informal), Venado Sandstone Member (stratigraphic unit 8a and approximately 15 m above base). Turonian. Collectors: R. D. Brown and E. I. Rich, 1958.

22949.—Massive fossiliferous limey sandstones on left bank of Williams Canyon, approximately 30 m from stream bed, 122 m nearly due south of northwest corner of sec. 20, T5S, R7W, El Toro Quadrangle (7.5 minute, 1949), Santa Ana Mountains, Orange County, southern California. Ladd Formation, near top of upper Holz Shale Member, just below contact with Schulz Conglomerate Member. Age: Early Campanian. Collectors: W. P. Popenoe and students, January 1953.

23474.—Thick, massive graywacke bed on south side of Coyote Creek, 610 m south of northwest corner of sec. 30, T30N, R6W, Ono Quadrangle (15 minute, 1952), Shasta County, northern California. Budden Canyon Formation, Bald Hills Member. Cenomanian. Collectors: P. U. Rodda and M. A. Murphy, August 1955.

23623.—Fossils in coarse, gray, well-cemented, poorly sorted sandstone with many stringers of sub- to well-rounded pebbles, on east bank of Big Chico Creek about 2 km south of Mickey's house, 747 m north and 366 m east of southwest corner of sec. 12, T23N, R2E. Paradise quadrangle (7.5 minute, 1953), Butte County, northern California. Chico Formation, Musty Buck Member. Age: Late early Santonian. Collectors: L. R. Saul and R. B. Saul, August 1952.

23625.—On E bank of Big Chico Creek, 610 m north and 290 m east of southwest corner of sec. 12, T23N, R2E, Paradise quadrangle (7.5 minute, 1953), Butte County, northern California. Chico Formation, Musty Buck Member. Age: Early Santonian. Collectors: L. R. Saul and R. B. Saul, August 1952.

24104.  $[=LACMIP\ 8133] = LACMIP\ 10869] = CIT\ 1034].$ —Hardcemented sandstone slabs weathering out of siltstone about 183 m east and 457 m south of northwest corner of sec. 16, T32N, R2W, Millville quadrangle (15 minute, 1953), Shasta County, northern California. Redding Formation, Member IV. Coniacian. Collector: W. P. Popenoe, 18 August 1959.

27199.—Between Fremont Canyon and Oak Flat along a south fork of Fremont Canyon at about 567 m elevation, 107 m north and 320 m east of southwest corner of sec. 7, T4S, R7W, Black Star Canyon Quadrangle (7.5 minute, 1949), northern Santa Ana Mountains, Orange County, southern California. Williams Formation, Schulz Member. Age: Late early Campanian. Collectors: W. P. Popenoe and J. E. Schoelhamer. 28 November 1951. [=loc. F38 in Schoellhamer et al., 1981].

UCMP A-4856.—Center of south line of northwest quarter of sec. 8, T19N, R4W, on south side of small hill approximately 0.4 km east of Bench Mark 289, Fruto Quadrangle (15 minute, 1958), Glenn County, northern California. Reworked Turonian-age material in Rumsey formation (informal), Guinda Sandstone Member. Collector: I. Valov, 1948.

USGS M-176.—In pebbly deformed mudstone, on Logan Ridge, 640 m north of northwest corner of sec. 33, T18N, R4W, on west line of sec. 33, 1,341 m southeast of point "1,009 ft" on Logan Ridge, Lodoga Quadrangle (15 minute, 1943), Colusa County, northern California. Upper part of Antelope Shale, stratigraphic unit 7c of Brown and Rich (1961) and approximately 12 m below base of Venado Sandstone Member of Cortina Formation (informal). Cenomanian. Collectors: R. D. Brown, Jr. and E. I. Rich, 1958.

USGS M-177.—In concretionary silty sandstone bed (approximately 1 m thick), 366 m north, 61 m east of southwest corner of sec. 33, T18N, R4W, 1,920 m south-southeast of point "1,009 ft" on Logan Ridge, Lodoga Quadrangle (15 minute, 1943), Colusa County, northern California. Upper part of Antelope Shale, stratigraphic unit 7c of Brown and Rich (1961) and approximately 23 to 30 m below base of Venado Sandstone Member of Cortina Formation (informal). Cenomanian. Collectors: R. D. Brown, Jr. and E. I. Rich, 1958.