Chapter 13 References

Printed References

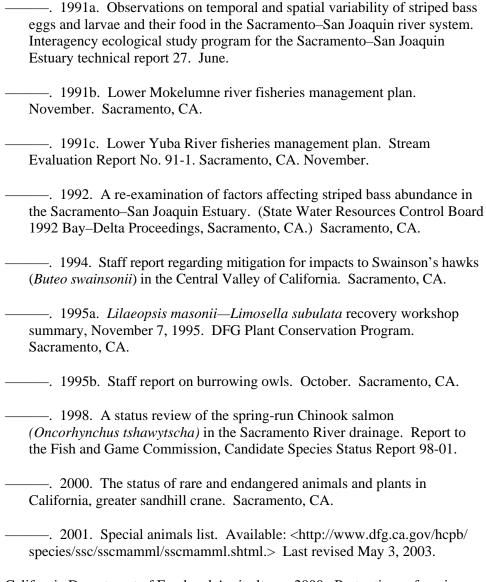
- Adams, P. B., C. B. Grimes, J. E. Hightower, S. T. Lindley, M. L. Moser. 2002. *Status Review for North American Green Sturgeon*, Acipenser medirostris. June. Prepared for: National Marine Fisheries Service and North Carolina Cooperative Fish and Wildlife Research Unit.
- Alameda County Community Development Agency. 1994. Noise element of the Alameda County General Plan. Oakland, CA.
- Alderdice, D. F., and F. P. J. Velson. 1978. Relation between temperature and incubation time for eggs of Chinook salmon (*Oncorhynchus tshawytscha*). *Journal of the Fisheries Research Board of Canada*. 35:69–75.
- Anonymous. 1890. Map of the west side of the San Joaquin Valley, from Merced County to Suisun Bay. On file at California History Room, California State Library, Sacramento, CA.
- Archeo-Tec. 1989. Cultural resources evaluation of the proposed Mountain House planned community, Alameda and San Joaquin Counties, California. Prepared by Archeo-Tec, Oakland, CA. Prepared for EIP Associates, San Francisco, CA. On file at Central California Information Center, California State University, Stanislaus (Study CCIC-711). Turlock, CA.
- ——. 1990. Cultural resources evaluation of the proposed Mountain House planned community, San Joaquin County, California. Prepared by Archeo-Tec, Oakland, CA. Prepared for EIP Associates, San Francisco, CA. On file at Central California Information Center, California State University, Stanislaus (Study CCIC-712). Turlock, CA.
- Arizona Game and Fish Department. 2002. *Population trends, distribution, and monitoring protocols for the California black rail*. January. Arizona Game and Fish Department Heritage Program 2002. Prepared by Arizona Cooperative Fish and Wildlife Research Unit and the Bureau of Reclamation.

- Armour, C. L. 1991. *Guidance for evaluating and recommending temperature regimes to protect fish.* Instream flow information Paper 28. U.S. Fish and Wildlife Service Report 90(22). 13 pp. Washington, D.C.
- Arthur, J. F., and M. D. Ball. 1980. The significance of the entrapment zone location to the phytoplankton standing crop in the San Francisco Bay–Delta Estuary. U.S. Department of the Interior, Water and Power Resources Service. Sacramento, CA.
- Association of Bay Area Governments. 2001. The real dirt on liquefaction: A guide to the liquefaction hazard in future earthquakes affecting the San Francisco Bay area. Oakland, CA.
- Baker P. F., Morhardt J. E. 2001. Survival of Chinook salmon smolts in the Sacramento–San Joaquin Delta and Pacific Ocean. In Brown, R., editor, *Contributions to the biology of Central Valley salmonids, volume 2.* Fish Bulletin 179. Sacramento (CA): California Department of Fish and Game, pp. 163–182.
- Baker, P. T., T. P. Speed, and F. K. Ligon. 1995. Estimating the influence of temperature on the survival of Chinook salmon smolts migrating through the Sacramento–San Joaquin River Delta of California. *Canadian Journal of Fisheries and Aquatic Science* 52:855–863.
- Baker, S., and L. H. Shoup. 1991. *Technical report: Cultural resource investigations of the proposed Mountain House New Town Project, San Joaquin County, California*. Prepared by Archaeological/Historical Consultants, Oakland, CA. Prepared for Baseline Environmental Consulting, Emeryville, CA. On file at Central California Information Center, California State University, Stanislaus (Study CCIC-715). Turlock, CA.
- Barnhart, R. A. 1986. Species profiles: Life histories and environmental requirements of coastal fishes and invertebrates (Pacific Southwest)—steelhead. June. (Biological Report 82 [11.60], TREL-82-4.) U.S. Fish and Wildlife Service, U.S. Army Corps of Engineers, Coastal Ecology Group, Waterways Experiment Station. Slidell, LA.
- Barr, C. B. 1991. *The distribution, habitat, and status of the valley elderberry longhorn beetle* (Desmocerus californicus dimorphus). U.S. Fish and Wildlife Service. Sacramento, CA.
- Baxter, R. D. 2003. Splittail abundance 2003. *Interagency Ecological Program Newsletter* 16(2):41–44.
- Baxter, R. D., W. Harrell, and L. Grimaldo. 1996. 1995 Splittail spawning investigations. *Interagency Ecological Program Newsletter* 9(4):27-31.

- Bay Area Air Quality Management District. 1999. BAAQMD CEQA Guidelines. Planning and Research Division of the Bay Area Air Quality Management District. December. San Francisco, CA.
- Bean, W., and J. J. Rawls. 1993. *California: An interpretive history*. 4th edition. New York, NY: McGraw Hill.
- Beardsley, R. K. 1948. Cultural sequences in central California archaeology. *American Antiquity* 14:1–28.
- Beedy, E. C., and W. J. Hamilton, III. 1997. *Tricolored blackbird status update and management guidelines*. Prepared for U.S. Fish and Wildlife Service, Migratory Birds and Habitat Programs, and California Department of Fish and Game, Bird and Mammal Conservation Program. Sacramento, CA.
- ——. 1999. Tricolored blackbird (*Agelaius tricolor*). In A. Poole and F. Gill (eds.), *The birds of North America*. No. 423. Philadelphia, PA: The Academy of Natural Sciences and Washington, D.C.: The American Ornithologists' Union.
- Behler, J. L., and F. W. King. 1998. *National Audubon Society field guide to North American reptiles and amphibians*. New York, NY: Alfred A. Knopf.
- Bennett, B. and L. Howard. 1999. Climate change and the decline of striped bass. *Interagency Ecological Program for the Sacramento–San Joaquin Estuary (IEP) Newsletter* 12(2). Fall. Sacramento, CA.
- Bjornn, T.C. 1968. Survival and emergence of trout and salmon in various gravel-sand mixtures. In *Proceedings of forum on the relation between logging and salmon*, pp. 80–88. American Institute of Fishery Research Biologists and Alaska Department of Fish and Game. Juneau.
- Bjornn, T. C., and D. W. Reiser. 1991. Habitat requirements of salmonids in streams, pp. 83–138. In Meehan, W. R. (ed.), *Influences of forest and rangeland management on salmonid fishes and their habitats*. American Fisheries Society Special Publication 19. Bethesda, Maryland: American Fisheries Society. 751 pp.
- Brandes, P. L., and J. S. McLain. 2001. *Juvenile Chinook salmon abundance, distribution, and survival in the Sacramento–San Joaquin Estuary*. Fish Bulletin 179, Contributions to the Biology of Central Valley Salmonids, Volume 2. Edited by R. L. Brown. California Department of Fish and Game, Sacramento, CA.
- Brown, L., and D. Amadon. 1968. *Eagles, hawks, and falcons of the world*. Country Life Books, London. 945 pp.

- Budd, H. 1926. Map of San Joaquin County, California. Budd & Widdows, Civil Engineers, Stockton, CA. On file at California History Room, California State Library, Sacramento. CA.
- Bureau of Reclamation. See U.S. Department of the Interior, Bureau of Reclamation.
- CALFED Bay-Delta Program. 1996. Affected environment technical report, cultural resources in the Delta region. Draft. September. Sacramento, CA
- ——. 2000a. Programmatic record of decision. August. Sacramento, CA.
- ——. 2000b. Final programmatic environmental impact statement/environmental impact report, CALFED Bay–Delta program. Prepared for the U.S. Bureau of Reclamation, U.S. Fish and Wildlife Service, National Marine Fisheries Service, U.S. Environmental Protection Agency, Natural Resources Conservation Service, U.S. Army Corps of Engineers, and California Resources Agency. July. Sacramento, CA.
- ——. 2000c. Levee system integrity program plan, final programmatic EIS/EIR technical appendix. July. Sacramento, CA.
- ——. 2000d. Ecosystem restoration program plan, strategic plan for ecosystem restoration. Programmatic environmental impact statement/environmental impact report technical appendix. Prepared for the United States Bureau of Reclamation, United States Fish and Wildlife Service, National Marine Fisheries Service, United States Environmental Protection Agency, Natural Resources Conservation Service, United States Army Corps of Engineers, and California Resources Agency. California Air Resources Board. 2002. Mobile Source Emissions Inventory Program. Available: http://www.arb.ca.gov/msei/msei.htm.
- ———. 2000e. Multi-species conservation strategy for the CALFED Bay–Delta program. July. Sacramento, CA. Prepared by Jones & Stokes. Sacramento, CA.
- California Air Resources Board. 2002. Mobile source emissions inventory program. Available: http://www.arb.ca.gov/msei/msei.htm.
- California Bay–Delta Authority. 2001. Guide to regulatory compliance for implementing CALFED actions, volume 2: Environmental regulatory processes. June. Sacramento, CA.
- . 2003. California Bay–Delta Authority Act. Available: http://www.calwater.ca.gov/AboutCalfed/AboutCALFED.shtml. Accessed: 2003.
- ——. 2004. Los Vaqueros reservoir expansion studies. Available: www.lvstudies.com. Accessed: December 29, 2004.

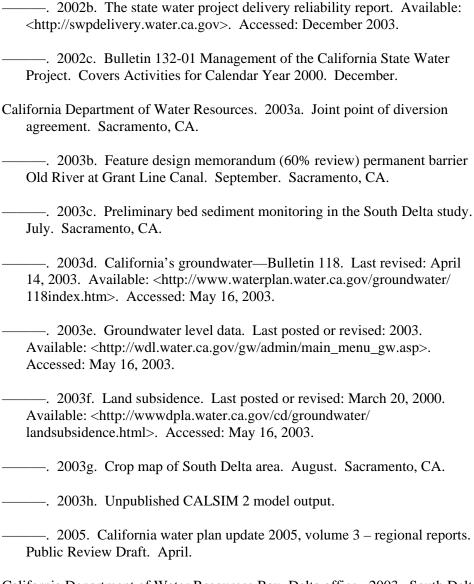
- California Bay–Delta Authority Science Program. 2003. A strategic review of CALSIM II and its use for water planning, management, and operations in Central California. December.
- California Delta Chambers and Visitors Bureau. Available:
 - http://www.californiadelta.org/deltamarina.htm and
 - http://www.californiadelta.org/deltanavigationaltips.htm. Accessed: September 17, 2003.
- California Department of Boating and Waterways. 2000. Draft Environmental Impact Report for the *Egeria densa* control program. Sacramento, CA.
- ——. 2001. Biological assessment, water hyacinth control program. Sacramento, CA.
- ——. 2002. California boating safety report. Last revised: 2002. Available: http://www.dbw.ca.gov/PDF/AccReport/2002_Cal_mk.pdf. Accessed: August 20, 2003.
- California Department of Conservation. 2000. Farmland mapping and monitoring program. Unpublished digital information for San Joaquin County. Sacramento, CA.
- ——. 2002a. California farmland conversion report 1998–2000. December. Sacramento, CA.
- ——. 2002b. Pace of urbanization increases in San Joaquin County, new doc map shows. News Room. February 14. Sacramento, CA.
- ——. 2002c. The California Land Conservation (Williamson) Act 2002 status report. August. Sacramento, CA.
- California Department of Finance, Economics Research Unit. 2002. California statistical abstract. December. Sacramento, CA.
- ——. 2003a. E-1 city/county population estimates, with annual percent change, January 1, 2002 and 2003. Sacramento, CA. May.
- ——. 2003b. E-5 city/county population and housing estimates, 2003, revised 2002 and revised 2001, with 2000 DRU benchmark. Sacramento, CA. May.
- California Department of Fish and Game. 1987. Factors affecting striped bass abundance in the Sacramento–San Joaquin River system. (California Department of Fish and Game Exhibit 25, Bay–Delta Hearing.) Sacramento, CA.



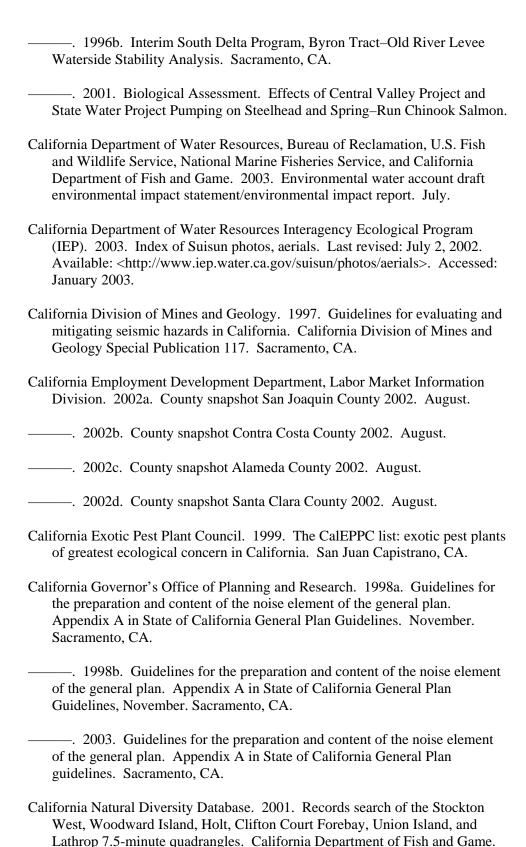
- California Department of Food and Agriculture. 2000. Pest ratings of noxious weed species and noxious weed seed (list and update). Last revised: February 22, 2001. Available: http://pi.cdfa.ca.gov/weedinfo/ Index.html>.
- California Department of Health Services. 2003. State health director warns that virus-bearing mosquitoes have been found in California. Last Revised: July 28, 2003. Available: http://www.applications.dhs.ca.gov/pressreleases/store/PressReleases/03-54.html>. Accessed: August 20, 2003.
- California Department of Parks and Recreation. 1997. Sacramento—San Joaquin Delta recreation survey (includes the boating survey results and the fishing survey results). Prepared for the Delta Protection Commission and the California Department of Boating and Waterways. September. Sacramento, CA.

California Department of Transportation. 1996. Guidelines for the official designation of scenic highways. March. Sacramento, CA. California Department of Water Resources. 1982a. Delta levees investigation. Bulletin 192-82. December. Sacramento, CA. —. 1982b. Sacramento River recreation survey 1980. Resource Agency, Northern District. August. Red Bluff, CA. —. 1989. The Delta as a source of drinking water: Monitoring results, 1983 to 1987. August. Sacramento, CA. Prepared for Interagency Delta Health Aspects Monitoring Program. Sacramento, CA. —. 1990a. Delta island drainage investigation report of the interagency Delta health aspects monitoring program: A summary of observations during consecutive dry-year conditions—water years 1987 and 1988. Draft Report. June 1990. Division of Local Assistance. Sacramento, CA. —. 1990b. Monitoring plan, Mason's lilaeopsis transplanting project, Barker Slough, Solano County, California. Sacramento, CA. ——. 1993. Sacramento–San Joaquin Delta atlas. Sacramento, CA. ——. 1994a. Five-year report of the municipal water quality investigations program. Division of Local Assistance. November. Sacramento, CA. —. 1994b. Historic sediment loads in the Sacramento–San Joaquin Delta. October. Sacramento, CA. —. 1994c. Summary of sensitive plant and wildlife resources in Suisun Marsh during water years 1984–1994. Sacramento, CA. -. 1995a. Sacramento–San Joaquin Delta atlas. Last revised: August 8, 1995. Available: http://rubicon.water.ca.gov/delta atlas.fdr/daindex.html>. Accessed: November 11, 2002. —. 1995b. Water and sediment quality study for the interim South Delta program. May. Sacramento, CA. —. 1995c. Suisun Marsh monitoring program data summary report: 1993 water year. Environmental Services Office. 58 pp. + appendices. —. 1997. Memorandum report: Environmental study of dredged materials in Old River; interim South Delta program. April 10. —. 1998a. Bulletin 160-98: California water plan update. November. Sacramento, CA.

memorandum report. July. Sacramento, CA.
. 1998c. Bulletin 132-97: Management of the California State Water Project. December. Sacramento, CA.
. 1999a. California State Water Project atlas. December. Sacramento, CA.
. 1999b. Results and recommendations from 1997–1998 Yolo bypass studies. Draft report for CALFED. April. Sacramento, CA.
. 1999c. South Delta temporary barriers project; 1998 fishery, water quality, and vegetation monitoring report. Memorandum Report, Environmental Services Office, Sacramento, CA.
California Department of Water Resources. 1999d. Bulletin 132-98: Management of the California State Water Project. November.
2000a. Environmental study of dredged materials, Grant Line Canal. January. Division of Planning and Local Assistance. Sacramento, CA.
2000b. Preparing for California's next drought, changes since 1987–1992. July 2000, Chapter 3. Available: http://watersupplyconditions.water.ca.gov/Text/Chapter_3.html >. Accessed: December 2003.
——. 2000c. Temporary barriers project 2001–2007. November. Office of State Water Project Planning.
——. 2001a. Evaluation of water supply benefits of 8,500 cfs Banks Pumping Plant using CALSIM model. Office of State Water Project Planning. August.
2001b. South Delta temporary barriers project, 1999 fishery, water quality, and vegetation monitoring report. Sacramento, CA.
——. 2001c. Bulletin 132-00: Management of the California State Water Project. December.
——. 2001d. Bulletin 132-99: Management of the California State Water Project. March.
———. 2002a. Bay–Delta office modeling support branch. CALSIM II Benchmark Study. Last revised: September 30, 2002. Available: http://modeling.water.ca.gov/delta/studies/validation2000/ . Accessed: January 2004.



- California Department of Water Resources Bay–Delta office. 2003. South Delta improvements program web site. Available: http://sdelta.water.ca.gov>.
- California Department of Water Resources and Bureau of Reclamation. 1994. Effects of the Central Valley project and state water project on Delta smelt and Sacramento splittail. Biological Assessment. Prepared for U.S. Fish and Wildlife Service, Ecological Services, Sacramento Field Office, Sacramento, California.
- California Department of Water Resources and Bureau of Reclamation. 1996a. Draft environmental impact report/environmental impact statement, interim South Delta program. July. Sacramento, CA. Prepared by Entrix, Inc. Sacramento, CA.



Sacramento, CA.

- ———. 2004. Records search of the Woodward Island, Holt, Clifton Court Forebay, Union Island, Lathrop, Stockton West and Vernalis 7.5-minute quadrangles. California Department of Fish and Game. Updated November. Sacramento, CA.
- California Regional Water Quality Control Board, San Francisco Region. 1995. Water Quality Control Plan (Basin Plan) for the San Francisco Bay Basin. June 21. Oakland, CA.
- California State Lands Commission. 1991. Delta–Estuary: California's inland coast, a public trust report.
- California State Parks. 2001. Gold Fields District. Quarterly visitor attendance records.
- California State Water Resources Control Board. 1975. Central Valley regional basin plan water quality control plan report. Division of Planning and Research. Sacramento, CA.
- ——. 1978. Water Right Decision 1485 for the Sacramento–San Joaquin Delta and Suisun Marsh. Sacramento, CA.
- ——. 1988. SWRCB opportunity thresholds for the Lower American River. Sacramento, CA.
- ——. 1989. Information pertaining to water rights in California. Sacramento, CA.
- . 1995a. Environmental report appendix to the water quality control plan for the San Francisco Bay/Sacramento—San Joaquin Delta Estuary. Sacramento, CA.
- ——. 1995b. Water Quality Control Plan for the San Francisco Bay/Sacramento–San Joaquin Delta Estuary. Sacramento, CA.
- ——. 1999. A guide to water transfers. Division of Water Rights. Sacramento, CA.
- ——. 2000. D-1641. Available: http://www.waterrights.ca.gov/baydelta/d1641.htm.
- California State Water Resources Control Board and California Environmental Protection Agency. 1999. Final environmental impact report for implementation of the 1995 Bay/Delta Water Quality Control Plan. November. Sacramento, CA.
- California State Water Resources Control Board and U.S. Army Corps of Engineers. 1995. Delta wetlands project draft EIR/EIS. September. Prepared by Jones & Stokes, Sacramento, CA.

- ——. 2000. Revised draft environmental impact report and environmental impact statement for the Delta wetlands project. May. Prepared by Jones & Stokes, Sacramento, CA.
- Central Valley Regional Water Quality Control Board. 2002. Delta dredging and reuse strategy. June.
- Central Valley Regional Water Quality Control Board. 2003. Total maximum daily load for low dissolved oxygen in the San Jaoquin River. California Environmental Protection Agency Staff Report. June.
- Clark A. L., and W. D. Pearson. 1978. Early piscivory in postlarvae of the white bass. *Proceedings of the Annual Conference of the Southeastern Association of Fish and Wildlife Agencies* 32:409–414.
- ——. 1996. Contra Costa County general plan 1995–2010. Adopted July. Martinez, CA. Last posted or revised: 1996. Available: http://elib.cs.berkeley.edu/cgi-bin/doc_home?elib_id=1792. Accessed: October 22, 2002.
- Contra Costa County Title Company. 1928. Industrial and agricultural map of Contra Costa, the county of greatest diversified industry. Contra Costa Title Company, Martinez, CA. On file at California History Room, California State Library, Sacramento, CA.
- Contra Costa Water District and U.S. Department of the Interior, Bureau of Reclamation, Mid-Pacific Region. 1993. Stage 2 environmental impact report/environmental impact statement for the Los Vaqueros project, Contra Costa County, California. Final. September 8, 1993. Concord and Sacramento, CA. Technical assistance provided by Jones & Stokes Associates, Inc. (JSA 90-211); Montgomery Watson Americas; Woodward-Clyde Consultants; and Sonoma State University, Sacramento, CA.
- Cook, S. F., and A. B. Elsasser. 1956. Burials in sand mounds in the Delta region of the Sacramento–San Joaquin river system. *University of California Archaeological Survey Reports* 35:26–46.
- County of Sacramento. 1997. County of Sacramento general plan. Planning and Community Development Department General and Advance Planning Section. June 25.
- County of Sacramento and U.S. Bureau of Reclamation. 1997. Draft environmental impact report/environmental impact statement. Central Valley Project Water Supply Contracts under Public Law 101-514 (Section 206).

- Cramer, S. P. 1996. The status of late-fall and spring Chinook salmon in the Sacramento River Basin in regards to the Endangered Species Act.
 S. P. Cramer & Associates. 39 pp. (Available from S. P. Cramer & Associates, Inc., 300 S.E. Arrow Creek Lane, Gresham, OR 97080.)
- Daniels, R. A., and P. B. Moyle. 1983. Life history of the splittail (Cyprinidae: *Pogonichthys macrolepidotus*) in the Sacramento–San Joaquin Estuary. *Fish Bulletin* 84:105–117.
- DeHaven, R. W., F. T. Crase, and P. D. Woronecki. 1975. Movements of tricolored blackbirds banded in the Central Valley of California. *Bird Banding* 46:220–229.
- Delta Protection Commission. 1995. Land use and resource management plan for the primary zone of the Delta. Adopted February 23, 1995. Available: http://www.delta.ca.gov/plan.html.
- ——. 1997. Summary of the "Sacramento–San Joaquin Delta Recreation Survey, prepared by the Department of Parks and Recreation for the Delta Protection Commission and the Department of Boating and Waterways." Available at: http://www.delta.ca.gov/recsur.html#_chapI. Accessed September 30, 2002.
- EDAW and Surface Water Resources. 1999. *Draft environmental impact report* for the water forum proposal. City of Sacramento and County of Sacramento, Office of Metropolitan Water Planning. January.
- EIP Associates. 2004. Water front. August. Available: http://www.eipassociates.com/EIP_Water_Group_Website/index.htm#>. Accessed: 2004
- Environmental Data Resources, Inc. 2003a. *Environmental data report: GLC/OR*. Last revised: June 2003. Available: http://www.edrnet.com. Accessed: July 24, 2003.
- ——. 2003b. *Environmental data report: head of Old River (fish barrier)*. Last revised: June 2003. Available: http://www.edrnet.com. Accessed: July 24, 2003.
- ——. 2003c. *Environmental data report: Middle River*. Last revised: June 2003. Available: http://www.edrnet.com. Accessed: July 24, 2003.
- Environmental Science Associates. 2004. Port of Stockton west complex development plan draft environmental impact report. Sacramento, CA.
- Environmental Water Account. 2003. *Draft environmental impact statement/environmental impact report*. July 2003. Available. http://calwater.ca.gov/Programs/EnvironmentalWaterAccount/EIS_EIR_20">http://calwater.ca.gov/Programs/EnvironmentalWaterAccount/EIS_EIR_20">http://calwater.ca.gov/Programs/EnvironmentalWaterAccount/EIS_EIR_20">http://calwater.ca.gov/Programs/EnvironmentalWaterAccount/EIS_EIR_20">http://calwater.ca.gov/Programs/EnvironmentalWaterAccount/EIS_EIR_20">http://calwater.ca.gov/Programs/EnvironmentalWaterAccount/EIS_EIR_20">http://calwater.ca.gov/Programs/EnvironmentalWaterAccount/EIS_EIR_20">http://calwater.ca.gov/Programs/EnvironmentalWaterAccount/EIS_EIR_20">http://calwater.ca.gov/Programs/EnvironmentalWaterAccount/EIS_EIR_20">http://calwater.ca.gov/Programs/EnvironmentalWaterAccount/EIS_EIR_20">http://calwater.ca.gov/Programs/EnvironmentalWaterAccount/EIS_EIR_20">http://calwater.ca.gov/Programs/EnvironmentalWaterAccount/EIS_EIR_20">http://calwater.ca.gov/Programs/EnvironmentalWaterAccount/EIS_EIR_20">http://calwater.ca.gov/Programs/EnvironmentalWaterAccount/EIS_EIR_20">http://calwater.ca.gov/Programs/EnvironmentalWaterAccount/EIS_EIR_20">http://calwater.ca.gov/Programs/EnvironmentalWaterAccount/EIS_EIR_20">http://calwater.ca.gov/Programs/EnvironmentalWaterAccount/EIS_EIR_20">http://calwater.ca.gov/Programs/EnvironmentalWaterAccount/EIS_EIR_20">http://calwaterAccount/EIS_EIR_20">http://calwaterAccount/EIS_EIR_20">http://calwaterAccount/EIS_EIR_20">http://calwaterAccount/EIS_EIR_20">http://calwaterAccount/EIS_EIR_20">http://calwaterAccount/EIS_EIR_20">http://calwaterAccount/EIS_EIR_20">http://calwaterAccount/EIS_EIR_20">http://calwaterAccount/EIS_EIR_20">http://calwaterAccount/EIS_EIR_20">http://calwaterAccount/EIS_EIR_20">http://calwaterAccount/EIS_EIR_20">http://calwaterAccount/EIS_EIR_20">http://calwaterAccount/EIS_EIR_20">http://calwaterAccount/EIS_EIR_20">http://calwaterAccount/EIS_EIR_20">http://calwaterAccount

- Everest, F. H., and D. W. Chapman. 1972. Habitat selection and spatial interaction by juvenile Chinook salmon and steelhead trout in two Idaho streams. *Journal of the Fisheries Resource Board of Canada* 29(1):91–100.
- Federal Highway Administration. 1983. Visual impact assessment for highway projects. (Contract DOT-FH-11-9694.) Washington, D.C.
- Federal Transit Administration. 1995. Transit noise and vibration impact assessment. Washington, D.C.
- Feyrer, F. 2001. Fish assemblage structure and associations with environmental variables in the southern Sacramento–San Joaquin Delta. Interagency Ecological Program for the San Francisco Estuary, California Department of Water Resources, Sacramento, CA. Summer 2001. *IEP Newsletter* 14(3):42–45.
- Fiedler, P.L., and R.K. Zebell. 1993. *Final report, restoration and recovery of Mason's lilaeopsis: Phase 1.* San Francisco State University, Biology Department. San Francisco, CA.
- Flosi, G., S. Downie, J. Hopelain, M. Bird, R. Coey, and B. Collins. 1998. *California Salmonid Stream Habitat Restoration Manual*. January. Sacramento, CA.
- Foss, S., and L. Miller. 2001. Growth of larval striped bass in the San Francisco Estuary. Article in *Interagency Ecological Program for the San Francisco Estuary* 14(4).
- Fredrickson, D. A. 1973. *Early cultures of the North Coast ranges, California*. Ph.D. dissertation. University of California, Davis. Davis, CA.
- Ganssle, D. 1966. Fishes and decapods of San Pablo and Suisun Bays, in Ecological studies of the Sacramento–San Joaquin Estuary, Part I, (D. W. Kelley, comp.), pp. 64–94. California Department of Fish Game Fish Bulletin 133.
- Garman, G., and R. Baxter. 1999. Splittail investigations. *Interagency Ecological Program Newsletter* 12(4):7.
- Geier & Geier Consulting. 1997. Noise measurements of a clamshell dredge taken on September 23, 1997, to support the Oakland Harbor navigation improvement project EIS.
- Gerow, B. A. 1974. Comments on Fredrickson's "Cultural Diversity." *The Journal of California Anthropology* 1:239–246.
- Gilbert, G. K. 1917. *Hydraulic mining debris in the Sierra Nevada*. U.S. Geological Survey Professional Paper 105.

- Giulianotti, J., P. Giovannini, and S. P. Hayes. 2003. The fall 2002 Stockton Ship Channel DO special study. Interagency Ecological Program for the San Francisco Estuary, Department of Water Resources, Sacramento, CA. *IEP Newsletter* 16(2):3–5.
- Golden, M.L., and P.L. Fiedler. 1991. *Final report: Characterization of the habitat for* Lilaeopsis masonii (Umbelliferae): *A California state-listed rare plant species*. California Department of Fish and Game Endangered Plant Program, Sacramento, CA.
- Grimaldo, L., C. Peregrin, and R. Miller. 2000. Examining the relative predation risks of juvenile Chinook salmon in shallow water habitat: the effect of submerged aquatic vegetation. Interagency Ecological Program for the San Francisco Estuary, California Department of Water Resources, Sacramento, CA. Winter 2000. *IEP Newsletter* 13(1):57–61.
- Grinnell, J., and A. H. Miller. 1944. *The distribution of the birds of California*. Pacific Coast Avifauna No. 27: Copper Ornithological Club. Berkeley, CA. Reprinted in 1986. Artemisia Press. Lee Vining, CA.
- Hall, F. A., Jr. 1980. Evaluation of downstream migrant Chinook salmon, Oncorhynchus tshawytscha, losses in Clifton Court Forebay, Contra Costa County, California. California Department of Fish and Game. Anadromous Fisheries Branch Administrative Report Number 80-4.
- Hallock, R. J. 1989. *Upper Sacramento River steelhead* Oncorynchus mykiss, 1952–1988. A report to the U.S. Fish and Wildlife Service. September 15.
- Hallock, R. J., R. T. Elwell, and D. H. Fry. 1970. *Migrations of adult King Salmon* (Oncorhynchus tshawytscha) *in the San Joaquin Delta as demonstrated by the use of sonic tags*. California Department of Fish and Game, Fish Bulletin 151:1-192.
- Hallock, Richard, J., Robert A. Iselin, and Donald H. Fry, Jr. 1968. *Efficiency tests of the primary louver system, Tracy fish screen, 1966–67.* California Department of Fish and Game, Marine Resources Branch Administrative Report No. 68-7 (October 1968). 36 pp.
- Hallock, R. J., and F. W. Fisher. 1985. *Status of the winter-run Chinook salmon* (Oncorhynchus tshawytscha) *in the Sacramento River*. (Anadromous Fisheries Branch Office Report.) Sacramento: California Department of Fish and Game.
- Hamilton, III, W. J., L. Cook, and R. Grey. 1995. Tricolored blackbird project 1994. Unpublished report prepared for United States Fish and Wildlife Service, Portland, OR.

- Hampton, M. 1988. Development of habitat preference criteria for anadromous salmonids of the Trinity River. U.S. Fish and Wildlife Service. Sacramento, CA.
- Hansen, E. C. 2002. Evaluation of giant garter snake (Thamnophis gigas) habitat within the California Department of Boating and Waterways Aquatic Weed Control Division's water hyacinth and Egeria densa control program service areas. Prepared for California Department of Boating and Waterways Aquatic Pest Control Division, June 1, 2002. Contract No. 01-105-062. 8 pp. + appendices.
- Hansen, G. E., and J. M. Brode. 1980. *Status of the giant garter snake, Thamnophis couchi gigas (Fitch)*. California Department of Fish and Game,
 Inland Fishery Endangered Species Program special publication 80-5.

 Sacramento, CA.
- Hart, E. W., and W. A. Bryant. 1997. Fault-rupture hazard zones in California: Alquist-Priolo Earthquake Fault Zoning Act with index to earthquake fault zone maps. Special Publication. Sacramento, CA.
- Hayes, S. 1995. *Dissolved oxygen conditions in the Stockton Ship Channel*. Newsletter. Interagency Ecological Program for the Sacramento-San Joaquin Estuary. Winter 1995: 8-9.
- Hayes, S. P., and J. S. Lee. 2000. A comparison of fall Stockton Ship Channel DO levels in years with low, moderate, and high inflows. Interagency Ecological Program for the San Francisco Estuary, Department of Water Resources, Sacramento, CA. *IEP Newsletter* 13(1):51–56.
- Hayes et al. 2000. Sediment resuspension during cutterhead dredging operations. *Journal of Waterway, Port, Coastal, and Ocean Engineering*. May/June 2000.
- Healey, M. C. 1991. Life history of Chinook salmon (Oncorhynchus tshawytscha). Pages 311–393 in C. Groot and L. Margolis (eds.), Pacific Salmon Life Histories. Vancouver, British Columbia: University of British Columbia Press.
- Heizer and F. Fenenga. 1939. Archaeological horizons in California. *American Anthropologist* 41:378–399.
- Heizer, R. F. 1949. The archaeology of Central California, I: The early horizon. *University of California Anthropological Records* 12:1–84.
- Hillman, T.W., and D.W. Chapman. 1989. Abundance, growth, and movement of juvenile Chinook salmon and steelhead. Summer and winter ecology of juvenile Chinook salmon and steelhead trout in the Wenatchee River, Washington. Final report. Chelan County PUD, Washington.

- Hoffman, O. 1862. Reports of land cases determined in the United States District Court for the Northern District of California. Volume I. Numa Hubert, publisher.
- Hoover, R. M., and R. H. Keith. 1996. *Noise control for buildings, manufacturing plants, equipment, and products.* Houston, TX: Hoover & Keith, Inc.
- Hotchkiss, W. R., and G. O. Balding. 1971. *Geology, hydrology, and water quality of the Tracy–Dos Palos area, San Joaquin Valley, California*. Open-File Report, U.S.
- Interagency Ecological Program (IEP). 2005. *Bay Delta and Tributaries Project*. Available at: http://www.iep.ca.gov/>. Accessed: September 2005.
- International Conference of Building Officials. 1995. *Uniform Building Code*. Whittier, CA.
- Jackson, T. A. 1992. Microhabitat utilization by juvenile Chinook salmon (*Oncorhynchus tshawytscha*) in relation to stream discharges in the lower American River of California. M.S. thesis, Oregon State University. 118 pp.
- Jennings, C. W. 1994. Fault activity map of California and adjacent areas. California Geologic Data Map Series. California Division of Mines and Geology. Sacramento, CA.
- Jennings, M. R., and M. P. Hayes. 1994. *Amphibian and reptile species of special concern in California*. California Department of Fish and Game. Sacramento, CA.
- Johnson, D. L., and R. A. Stein. 1979. Response of fish to habitat structure in standing water. American Fisheries Society, North Central Division, Special Publication 6, Bethesda, MD.
- Johnson, D. L., R. A. Beaumier, and W. E. Lynch, Jr. 1988. Selection of habitat structure interstice size by bluegills and largemouth bass in ponds. *Transactions of the American Fisheries Society* 117:171–179.
- Jones & Stokes Associates, Inc. 1993. Sutter Bypass fisheries technical memorandum II: potential entrapment of juvenile Chinook salmon in the proposed gravel mining pond. May 27, 1993. (JSA 91-272.) Sacramento, CA. Prepared for Teichert Aggregates, Sacramento, CA.
- ——. 1994. Central Valley Project Improvement Act programmatic environmental impact statement, working paper #3—impact assessment methodology for fish. Prepared for U.S. Bureau of Reclamation, Sacramento, CA.

- ——. 1999. Use of floodplain habitat of the Sacramento and American Rivers by juvenile Chinook salmon and other fish species. Prepared for the Sacramento Area Flood Control Agency, Sacramento, CA.
- Jones & Stokes. 2001. *American River Watershed, California*. Long-term study. Draft Supplemental Plan Formulation Report EIS/EIR. September. Sacramento, CA.
- . 2004a. *South Delta improvements program action-specific implementation plan*. June. 2nd draft: Not for Public Release. (J&S 02-053.) Sacramento, CA.
- ——. 2004b. Cultural resource inventory and evaluation report for the South Delta improvements program, Contra Costa and San Joaquin Counties, California. December. Sacramento, CA. Prepared for Bureau of Reclamation, Sacramento, CA.
- Kimmerer, W.J., J.H. Cowan, Jr., L. W. Miller, and K. A. Rose. 2001. Analysis of an estuarine striped bass population: effects of environmental conditions during early life. *Estuaries* 24(4):557–575.
- Kroeber, A. L. 1976. *Handbook of the Indians of California*. New York, New York: Dover Publications. Reprint of 1925 edition, Bulletin 18, Bureau of American Ethnology, Smithsonian Institution, Washington, D.C.
- Leidy, R. A., and G. R. Leidy. 1984. *Life stage periodicities of anadromous salmonids in the Klamath River Basin, northwestern California*. U.S. Fish and Wildlife Service, Division of Ecological Services. Sacramento, CA.
- Lillard, J. B., R. F. Heizer, and F. Fenenga. 1939. *An introduction to the archeology of Central California*. Sacramento, CA: Bulletin No. 2, Department of Anthropology, Sacramento Junior College.
- LSA Associates, Inc. 2003. *Technical report: evaluation of water supply and growth planning in Southern California*. August. Riverside, CA.
- Markham, C. 1986. *Benthic monitoring in the Sacramento–San Joaquin Delta, results from 1975 through 1981.* (Technical Report 12, WQ/BIO-4 ATR/87-12.) Interagency Ecological Study Program for the Sacramento–San Joaquin Estuary, California Department of Water Resources. Sacramento, CA.
- Marvin Jung & Associates, Inc. 1999. A trail experiment on studying short-term water quality changes in flooded peat soil environments. July. Sacramento. Prepared for California Urban Water Agencies and the Municipal Water Quality Investigations Program of the Department of Water Resources. Sacramento, CA.

- McCullough, D.A. 1999. A review and synthesis of effects of alterations to the water temperature regime on freshwater life stages of salmonids, with special reference to Chinook salmon. Prepared for the U.S. Environmental Protection Agency, Region 10, Seattle, WA. Published as EPA 910-R-99-010. July 1999. 291 pp.
- McElhiney, M.A. 1992. *Soil survey of San Joaquin County, California*. USDA Soil Conservation Service in cooperation with the Regents of the University of California (Agricultural Experiment Station) and the California Department of Conservation. Washington, D.C.
- McEwan, D., and Jackson, T. A. 1994. *Steelhead management plan for California*. California Department Fish and Game. (Available Environmental and Technical Services Division, NMFS, 911 N.E. 11th Avenue, Room 620, Portland, OR 97232.)
- McMahon, T. A., and W. Minto. 1885. Map of Contra Costa County, California. San Francisco, CA. On file at California History Room, California State Library, Sacramento, CA.
- Meng, L., and P. B. Moyle. 1995. Status of splittail in the Sacramento—San Joaquin Estuary. *Transactions of the American Fisheries Society* 124:538–549.
- Metropolitan Transportation Commission. 2001. The 2001 regional transportation plan equity analysis and environmental justice report.
- Metropolitan Water District of Southern California. 2000. The regional water management plan for the Metropolitan Water District of Southern California.
- ——. 2003a. Member agencies. Available: http://www.mwd.dst.ca.us/>. Accessed: November 26.
- 2003b. Report on Metropolitan's water supplies. Last revised: March 25, 2003. Available: http://www.mwd.dst.ca.us/mwdh2o/pages/yourwater/ywater01.html. Accessed: December 2003.
- Metsker, C. F. 1940. Metsker's map of San Joaquin County, California. San Francisco, CA: Charles F. Metsker. On file at California History Room, California State Library, Sacramento, CA.
- Midwest Research Institute. 1996. *Improvement of specific emission factors* (BACM Project No. 1). Prepared for the South Coast Air Quality Management District. Kansas City, MO.
- Monosmith, S. 1993. *A note on the physical significance of X2*. Interagency Ecological Studies Program for the Sacramento–San Joaquin Estuary Newsletter, Summer 1993. California Department of Water Resources, Sacramento, CA.

- Moratto, M. J. 1984. *California archaeology*. Orlando, FL: Academic Press.
- Moyle, P. B. 2002. *Inland fishes of California*. 2nd edition. Davis, CA: University of California Press.
- Moyle, P. B., B. Herbold, D. E. Stevens, and L. W. Miller. 1992a. Life history and status of Delta smelt in the Sacramento–San Joaquin Estuary, California. *Transactions of the American Fisheries Society* 121:67–77.
- Moyle, P. B., P. J. Foley, and R. M. Yoshiyama. 1992b. Status of green sturgeon, *Acipenser medirostris*, in California. Final Report submitted to National Marine Fisheries Service. 11p. University of California, Davis.
- Moyle, P. B., R. Pine, L. R. Brown, C. H. Hanson, B. Herbold, K. M. Lentz, L. Meng, J. J. Smith, D. A. Sweetnam, and L. Winternitz. 1996. *Recovery plan for the Sacramento–San Joaquin Delta native fishes*. U.S. Department of the Interior Fish and Wildlife Service, pp. 15–46.
- Moyle, P. B., J. E. Williams, and E. D. Wikramanayoke. 1989. *Fish species of special concern of California*. California Department of Fish and Game. Rancho Cordova, CA.
- Moyle, P. B., R. D. Baxter, T. Sommer, T. C. Foin, and R. Abbott. 2001. Sacramento splittail white paper. Unpublished draft report.
- Murray, Burns & Kienlen. 1998. *CALFED levee rehabilitation study*. September 4. Sacramento, CA.
- Myrick, C. A. and J. J. Cech,. Jr. 2001. *Temperature effects on Chinook salmon and steelhead: A review focusing on California's Central Valley populations*. White paper.
- National Marine Fisheries Service. 1993. Biological opinion for the operation of the federal Central Valley project and the California State Water Project. Long Beach, CA.
- . 1995. Winter-run Chinook salmon biological opinion for CVP/SWP operations issued in 1992 and amended in 1993, 1994, and 1995.
- ———. 1996a. Factors for decline: A supplement to the notice of determination for West Coast steelhead under the Endangered Species Act. Portland, OR.
- ——. 1996b. Recommendations for the recovery of the Sacramento River winter-run Chinook salmon.
- ——. 1998. A primer for federal agencies—essential fish habitat: New marine fish habitat conservation mandate for federal agencies.

- ——. 2001. Biological opinion on the south Delta temporary barriers project. Long Beach, CA. April 5.
- ——. 2003. Biological opinion on the south Delta diversion dredging. Long Beach, CA. October 27.
- National Marine Fisheries Service, Southwest Region. 2003. Biological Opinion on the South Delta Diversions Dredging and Modification Project. Long Beach, CA
- 2004. Biological opinion on the long-term Central Valley project and state water project operations criteria and plan. October. Available:
 http://swr.nmfs.noaa.gov/sac/myweb8/BiOpFiles/2004/Biological_Opinion_Long-Term_Central_Valley_Project_and_State_Water_Project_Operation_Criteria_and_Plan.pdf>. Accessed: January 17, 2005.
- National Oceanic and Atmospheric Administration, National Ocean Service. 2003. Coast survey. Nautical chart 18661, California Sacramento and San Joaquin Rivers. 27th edition.
- Neff, J. A. 1937. Nesting distribution of the tricolored red-wing. *Condor* 39:61–81.
- Newman, K., and J. Rice. 1997. Statistical model for survival of Chinook salmon smolts out-migrating through the lower Sacramento–San Joaquin system. Technical Report 59. Interagency Ecological Program for the San Francisco Bay/Delta Estuary. California Department of Water Resources, Sacramento, CA.
- New York State Department of Environmental Conservation, Division of Hazardous Waste Remediation. 1989. Technical and administrative guidance memorandum #4031, fugitive dust suppression and particulate monitoring program at inactive hazardous waste sites. October.
- Nobriega, M., and P. Cadrett. 2001. Differences among hatchery and wild steelhead: evidence from Delta fish monitoring programs. Interagency Ecological Program for the San Francisco Estuary, Sacramento, CA. IEP Newsletter 14(3):30–38.
- Norton, Gale A. U.S. Secretary, Department of the Interior. 2001. Statement before the Subcommittee on Water and Power, Committee on Energy and Natural Resources, United States Senate, Concerning S. 976, the "California Ecosystem, Water Supply, and Water Quality Enhancement Act of 2001." July 19.

- Office of Emergency Services. 2005. Official Site for the County of San Joaquin, Office of Emergency Services, Main Page. Last Revised: August 12, 2005. Available at: http://www.sigov.org%2foes. Accessed: August 17, 2005.
- Orians, G. H. 1961. The ecology of blackbird (*Agelaius*) social systems. *Ecological Monographs* 31:285–312.
- Owens, K. N. 1991. Sacramento—San Joaquin Delta, California, historical resources overview. Prepared by Public History Research Institute, California State University, Sacramento. Prepared for U.S. Army Corps of Engineers, Sacramento, CA.
- Pacific Flyway Council. 1997. *Pacific Flyway management plan for the Central Valley population of greater sandhill cranes*. Pacific Flyway Study Commission [c/o Pacific Flyway Representative U.S. Fish and Wildlife Service], Portland, OR.
- Paterson, A., R. F. Herbert, and S. Wee. 1978. *Historical evaluation of the Delta waterways*. Final report. Prepared for the State Lands Commission, Sacramento, CA.
- Peak & Associates, Inc. 1997. Cultural resources assessment within Reclamation Districts 544/524, San Joaquin County, California (SJ5). For: Cultural resource inventory and evaluation for the U.S. Army Corps of Engineers Sacramento District PL 84-99 levee rehabilitation on the Feather, Bear, Sacramento and San Joaquin River systems. On file at Central California Information Center, California State University, Stanislaus (Study CCIC-3251). Turlock, CA.
- Peterson, M. D., W. A. Bryant, C. H. Cramer, T. Cao, and M. Reichle. 1996. *Probabilistic seismic hazard assessment for the State of California*.

 U.S. Geological Survey Open-File Report 96-706. U.S. Washington, D.C.
- Pickard, A., A. Grover, and F. A. Hall. 1982. An evaluation of predator composition at three locations on the Sacramento River. Interagency Ecological Study Program for the Sacramento–San Joaquin Estuary. Technical Report 2, September 1982.
- Pogson, T. H., and S. M. Lindstedt. 1991. Distribution and abundance of large sandhill cranes (*Grus canadensis tabida*) wintering in California's Central Valley. *Condor* 93:266–278.
- Ragir, S. 1972. *The early horizon in Central California prehistory*. Contributions of the University of California Archaeological Research Facility No. 10. Berkeley, CA.

- Radtke, L. D. 1966. Distribution of smelt, juvenile sturgeon, and starry flounder in the Sacramento–San Joaquin Delta with observations on food of sturgeon, in Ecological studies of the Sacramento–San Joaquin Delta, Part II. (J. L. Turner and D. W. Kelley, comp.), pp. 115–129. California Department of Fish and Game Fish Bulletin 136.
- Raleigh, R. F., T. Hickman, R. C. Soloman, and P. C. Nelson. 1984. *Habitat suitability information: Rainbow trout.* (Biological Report 82 [10.60].) U.S. Fish and Wildlife Service. Washington, D.C. (FWS/OBS-82/10.60 64 pp.)
- Raleigh, R. F., W. J. Miller, and P. C. Nelson. 1986. *Habitat suitability index models and instream flow suitability curves: Chinook salmon*. U.S. Fish and Wildlife Service Biological Report 82(10.122). 64 pp.
- Remsen, J. V., Jr. 1978. *Bird species of special concern in California*. California Department of Fish and Game, Wildlife Management Branch. Sacramento, CA.
- Reynolds, F. L., T. Mills, R. Benthin, and A. Low. 1993. *Central Valley anadromous fisheries and associated riparian and wetlands areas protection and restoration action plan*. Draft. California Department of Fish and Game, Inland Fisheries Division. Sacramento, CA.
- Rich, A. A. 1987. Report on studies conducted by Sacramento County to determine temperatures which optimize growth and survival in juvenile Chinook salmon (Oncorhynchus tshawytscha). Sacramento: Prepared by McDonough, Holland, and Allen, Sacramento, CA.
- ——. 1997. Testimony of Alice A. Rich, Ph.D., regarding water rights applications for the Delta wetlands project, proposed by Delta wetlands properties for water storage on Webb Tract, Bacon Island, Bouldin Island, and Holland Tract in Contra Costa and San Joaquin Counties. July 1997. California Department of Fish and Game Exhibit DFG-7. Submitted to State Water Resources Control Board.
- Rooks, Heidi, chief. 2003. Environmental Assessment Section. California Department of Water Resources. Packet of miscellaneous unpublished data. January.
- Sacramento Area Flood Control Agency and U.S. Bureau of Reclamation. 1994. Interim reoperation of Folsom Dam and Reservoir—draft EIR/draft EA. Prepared by SAFCA, David R Schuster, Water Resources Management, Inc., Beak Consultants, Inc. August.
- San Francisco Estuary Project. 1993. Managing freshwater discharge to the San Francisco Bay/Sacramento—San Joaquin Delta Estuary: the scientific basis for an estuarine standard. Oakland, CA.

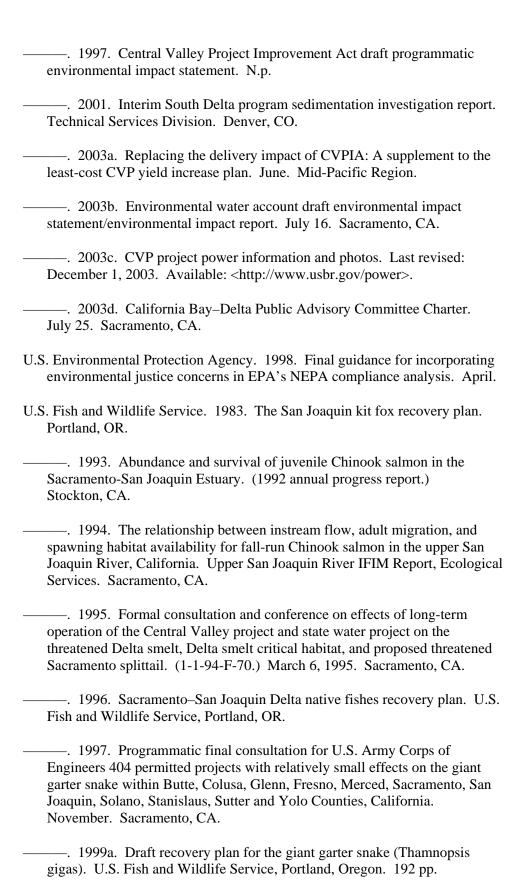
- San Joaquin Board of Supervisors. 1912. Official map of San Joaquin County. San Francisco, CA: Britton & Rey. On file at California History Room, California State Library, Sacramento, CA.
- San Joaquin County. 1992. San Joaquin County general plan 2010: volume 1: policies/implementation. Community Development Department. Stockton, CA. Last revised: 1992. Available: http://elib.cs.berkeley.edu/cgibin/doc_home?elib_id=928>. Accessed: October 22, 2002.
- ——. 2000. General plan 2010 review. March. Stockton, CA.
- ——. 2003. Community Development Department web site. Available: http://www.co.san-joaquin.ca.us/commdev/cgi-bin/cdd.exe. Accessed: October 6. Stockton, CA.
- San Joaquin Regional Transit District (SMART). 2004. Available: http://sj-smart.com/SmartTransitServices.htm. Accessed: 2004.
- San Joaquin River Group. 1999. Meeting flow objectives for the San Joaquin River Agreement 1999–2010 environmental impact statement and environmental impact report, pp. 3-114 to 3-125.
- San Joaquin River Group Authority. 2003. 2002 annual technical report on implementation and monitoring of the San Joaquin River Agreement and the Vernalis adaptive management plan. Sacramento, CA. Prepared for California State Water Resources Control Board, Sacramento, CA.
- San Joaquin Valley Unified Air Pollution Control District. 2002. Guide for assessing and mitigating air quality impacts. January. Mobile Source/CEQA Section of the Planning Division of the San Joaquin Valley Unified Air Pollution Control District. January 10. Fresno, CA.
- Schell, Hal. Hal Schell's Delta maps. 1,000-Mile Inland Waterway, San Joaquin River—Sacramento River California Delta. Stockton, CA.
- Schenck, W. E. 1926. Historical aboriginal groups of the California Delta region. University of California Publications in *American Archaeology and Ethnology* 23:123 145.
- Schulz, P. D. 1970. Solar burial orientation and paleodemography in the Central California Windmiller Tradition. *Center for Archaeological Research at Davis Publication* 2:185–198. Davis, CA: University of California, Davis.

- Shapiro, W. 1997. An archaeological assessment within Reclamation Districts 2058 & 2095 in San Joaquin County, California: Part of the cultural resources inventory and evaluation for U.S. Army Corps of Engineers, Sacramento District, PL 84-99 levee rehabilitation on the Feather, Bear, Sacramento and San Joaquin Rivers system. Prepared by Pacific Legacy, Inc., Woodland, CA. Prepared for the U.S. Army Corps of Engineers, Sacramento District Planning Division, Sacramento, CA. On file at Central California Information Center, California State University, Stanislaus (Study CCIC-3049). Turlock, CA.
- Shapiro, W., and K. Syda. 1997a. Addendum report II, an archaeological assessment within Reclamation Districts 2058 & 2095 in San Joaquin County, California: part of the cultural resources inventory and evaluation for U.S. Army Corps of Engineers, Sacramento District, PL 84-99 levee rehabilitation on the Feather, Bear, Sacramento and San Joaquin Rivers system COE water basin system designation SJ 08. Prepared by Pacific Legacy, Inc., Woodland, CA. On file at Central California Information Center, California State University, Stanislaus (Study CCIC-3157). Turlock, CA.
- Shapiro, W., and K. Syda. 1997b. An archeological assessment within Reclamation District 2089 in San Joaquin County, California: part of the cultural resources inventory and evaluation for U.S. Army Corps of Engineers, Sacramento District, PL 84-99 levee rehabilitation on the Feather, Bear, Sacramento and San Joaquin Rivers system COE water basin system designation SJ 08. Prepared by Pacific Legacy, Inc., Woodland, CA. On file at Central California Information Center, California State University, Stanislaus (Study CCIC-3159). Turlock, CA.
- —. 1997c. Addendum report for an archaeological assessment within Reclamation Districts 2058 & 2095 in San Joaquin County, California: part of the cultural resources inventory and evaluation for U.S. Army Corps of Engineers, Sacramento District, PL 84-99 levee rehabilitation on the Feather, Bear, Sacramento and San Joaquin Rivers system COE water basin system designation SJ 08. Prepared by Pacific Legacy, Inc., Woodland, CA. On file at Central California Information Center, California State University, Stanislaus (Study CCIC-3156). Turlock, CA.
- Shirvell, C. S. 1990. Role of instream rootwads as juvenile coho salmon (*Oncorhynchus kisutch*) and steelhead trout (*Oncorhynchus mykiss*) cover habitat under varying stream flows. *Canadian Journal of Fisheries and Aquatic Sciences* 47:852–861.
- Shlemon, R. J., and E. L. Begg. 1975. Late Quaternary evolution of the Sacramento–San Joaquin Delta, California, pp. 259–266 in Suggate, R. P., and M. M. Cresswell (eds.), *Quaternary Studies*. Wellington, New Zealand: The Royal Society of New Zealand.

- Silverstein, M. 1978. Yokuts: Introduction, pp. 446–447 in R. F. Heizer (ed.), *California*. Handbook of North American Indians, volume 8, W. C. Sturtevant (gen. ed.). Washington, D.C.: Smithsonian Institution.
- Smardon, R. C., J. F. Palmer, and J. P. Felleman. 1986. *Foundations for visual project analysis*. New York, NY: John Wiley & Sons Inc.
- Sommer, T., R. Baxter, and B. Herbold. 1997. Resilience of splittail in the Sacramento–San Joaquin Estuary. *Transactions of the American Fisheries Society* 126:961–976.
- Sommer, T., B. Harrell, M. Nobriga, R. Brown, P. Moyle, W. Kimmerer, and L. Schemel. 2001. California's Yolo Bypass: Evidence that flood control can be compatible with fisheries, wetlands, wildlife, and agriculture. *Fisheries* 26(8):6-16.
- Sommer, T. R., M. L. Nobriga, W. C. Harrell, W. Batham, and W. J. Kimmerer. 2001. Floodplain rearing of juvenile Chinook salmon: Evidence of enhanced growth and survival. *Canadian Journal of Fisheries and Aquatic Sciences* 58(2):325–333.
- Sommer, T., L. Conrad, G. O'Leary, F. Feyrer, and W. C. Harrell. 2002. Spawning and rearing of splittail in a model floodplain wetland. *Transactions of the American Fisheries Society* 131:966–974.
- Sorenson, S. K. 1981. *Chemical quality of groundwater in San Joaquin and part of Contra Costa Counties, California.* Water-Resources Investigation 81-26, U.S. Department of the Interior. Geological Survey.
- Stevens, D. E. 1989. When do winter-run Chinook salmon smolts migrate through the Sacramento-San Joaquin Delta? Memorandum: June 19, 1989. California Department of Fish and Game. Stockton, CA.
- Strauss, Alexis. 2003a. *Review of California's 2002 Section 303(d) water body List*. U.S. Environmental Protection Agency, Region 9. Second enclosure to letter from Alexis Strauss to Celeste Cantú, State Water Resources Control Board. June 18.
- ——. 2003b. Waters added to 303(d) list for California. U.S. Environmental Protection Agency, Region 9. First enclosure to letter from Alexis Strauss to Celeste Cantú, State Water Resources Control Board. July 25.
- Sullivan, K., D. J. Martin, R. D. Cardwell, J. E. Toll, and S. Duke. 2000. *An analysis of the effects of temperature on salmonids of the Pacific Northwest with implications for selecting criteria*. Sustainable Ecosystems Institute, Portland, OR.

- Swales, S., R. B. Lauzier, and C. D. Levings. 1986. Winter habitat preferences of juvenile salmonids in two interior rivers in British Columbia. *Canadian Journal of Zoology* 64:1506-1514.
- Swanson, C., and J. J Cech. 1995. *Environmental tolerances and requirements of Delta smelt*, hypomesus transpacifus. Final Report, Department of Water Resources. 77 pp.
- Sweetnam, D. A. 1999. *Status of Delta smelt in the Sacramento–San Joaquin Estuary*. California Department of Fish and Game 85:22–27.
- Thomas Brothers. 1920. California, central. San Francisco, CA: Thomas Brothers. On file at California History Room, California State Library, Sacramento, CA.
- Thompson, J. 1957. The settlement geography of the Sacramento–San Joaquin Delta, California. Ph.D. dissertation, Stanford University. On file at California History Room, California State Library, Sacramento, CA.
- Tokimatsu, K., and H. B. Seed. 1984. *Simplified procedures for the evaluation of settlements in clean sands*. Report No. UCB/BT-84/16. Earthquake Engineering Research Center. University of California, Berkeley, CA.
- Transportation Research Board. 1997. Dynamic effects of pile installations on adjacent structures. A synthesis of highway practice. Washington, D.C.
- True, D. L., P. Bouey, and M. Basgall. 1981. Archaeological survey of the proposed San Luis drain project: Kesterson Reservoir to the Sacramento—San Joaquin Delta, California. Submitted to Bureau of Reclamation, U.S. Department of the Interior, Sacramento, CA. On file at Central California Information Center, California State University, Stanislaus (Study CCIC-1733). Turlock, CA.
- Unger, P. A. 1994. *Quantifying salinity habitat of estuarine species*. Newsletter. Interagency Ecological Program for the Sacramento–San Joaquin Estuary. Autumn 1994:7-10.
- U.S. Army Corps of Engineers. 1982. Sacramento–San Joaquin Delta California documentation report.
- ——. 1992. Sacramento–San Joaquin Delta, California special study, office report, basis of design and cost estimates. November. Sacramento, CA.
- ——. 1994. Engineering and design, engineer manual No. 1110-2-1601, hydraulic design of flood control channels. June 30. Washington, D.C.
- ——. 2000. Engineering and design, engineer manual No. 1110-2-1913, design and construction of levees. April 30. Washington, D.C.

- U.S. Army Corps of Engineers, Sacramento District. 2003. List of Sacramento District navigable waters of the U.S. subject to the requirements of the River and Harbors Appropriation Act. Obtained from Corps Sacramento District Regulatory Branch web site. Available: http://www.spk.usace.army.mil/organizations/cespk-co/regulatory/ca_waterways.html.
- U.S. Army Corps of Engineers and California Department of Water Resources. 1993. Sacramento–San Joaquin Delta, California special study. March. Sacramento, CA.
- U.S. Army Engineer District. 1986. Cultural resources survey report, Lower San Joaquin River and tributaries channel clearing (1986). Prepared by U.S. Army Engineer District, Sacramento, CA. On file at Central California Information Center, California State University, Stanislaus (Study CCIC-839). Turlock, CA.
- U.S. Department of Agriculture, National Agricultural Statistics Service (NASS). 2001. California Agricultural Statistics, Agricultural Overview 2001.
- U.S. Department of Commerce, Bureau of Census. 2000. Demographic profiles. Available: http://censtats.census.gov/pub/Profiles.shtml. Accessed: July 24, 2003.
- ———. 2003a. Table DP-1: profile of general demographic characteristics. Data accessed for California, Alameda County, Contra Costa County, Imperial County, Kern County, Kings County, Los Angeles County, Orange County, Riverside County, San Bernardino County, San Diego County, San Joaquin County, San Luis Obispo County, Santa Barbara County, Santa Clara County, and Ventura County.
- 2003b. State and county quick facts, Hispanic origin. Available: http://quickfacts.census.gov/qfd/meta/long_68188.htm. Accessed February 7, 2003.
- 2003c. Table DP-3: profile of selected economic characteristics. Data accessed for California, Alameda County, Contra Costa County, Imperial County, Kern County, Kings County, Los Angeles County, Orange County, Riverside County, San Bernardino County, San Diego County, San Joaquin County, San Luis Obispo County, Santa Barbara County, Santa Clara County, and Ventura County.
- U.S. Department of the Interior. 2000. Trinity River mainstem fishery restoration record of decision. Available: http://www.ccfwo.r1.fws.gov/treis/reports/tr-rod.pdf>. Accessed: December 5, 2003.
- U.S. Department of the Interior, Bureau of Reclamation. 1983. Central Valley fish and wildlife management study: predation of anadromous fish in the Sacramento River, California. Special Report, March 1983.



—. 1999b. Conservation guidelines for the valley elderberry longhorn beetle. July. U.S. Fish and Wildlife Service, Sacramento, California. —. 1999c. San Joaquin kit fox survey protocol for the northern range. June. Sacramento, California. —. 2001. Formal Section 7 Consultation on the South Delta Temporary Barriers Project in San Joaquin County, California. March 30. Sacramento, CA. —. 2004a. Formal and early Section 7 endangered species consultation on the coordinated operations of the Central Valley project and state water project and the operational criteria and plan. Biological Opinion. July. Sacramento, CA. —. 2004b. Species list for South Delta improvement project, Contra Costa and San Joaquin Counties, California. December 22, 2004. Sacramento Fish and Wildlife Service Office. Sacramento, CA. Available: http://sacramento.fws.gov/es/spp_lists/auto_list.cfm. U.S. Fish and Wildlife Service, Hoopa Valley Tribe, Trinity County, and U.S. Bureau of Reclamation. 1999. Public draft environmental impact report/environmental impact statement Trinity River mainstem fishery restoration. October. U.S. Forest Service. 1974. National forest landscape management volume 2, chapter 1: The visual management system (Agriculture Handbook Number 462). Washington, D.C.

U.S. Geological Survey. 1914. Union Island, California quadrangle. 15-minute topographic series. On file at California Geological Survey Library, Sacramento, CA.

2001. Shasta–Trinity National Forest. Boat ramps at Shasta Lake.

—. 2000. Shasta Lake watershed analysis. Prepared for Ecosystem

Recovery Efforts in the Shasta Lake West Watershed. October.

Brochure. July.

- U.S. Soil Conservation Service. 1978. Procedure to establish priorities in landscape architecture. (Technical Release No. 65.) Washington, D.C.
- Van Nieuwenhuyse, E. 2002. Statistical model of dissolved oxygen concentration in the San Joaquin River, Stockton deepwater channel at Rough and Ready Island, 1983–2001. Draft Technical Memorandum. March. Sacramento, CA.

- Vayssieres, M., and H. Peterson. 2003. Cross-channel variability in benthic habitat. Spring 2003. Interagency Ecological Program for the San Francisco Estuary, California Department of Water Resources, Sacramento, CA. *IEP Newsletter* 16(2):51–56.
- Wagner, D.L., E. J. Bortugno, and R. D. McJunkin. 1990. Geologic map of the San Francisco–San Jose Quadrangle. California Division of Mines and Geology. Sacramento, CA.
- Wallace, W. J. 1978. Northern Valley Yokuts, pp. 462–470 in R. F. Heizer, *California*. Handbook of North American Indians, volume 8, W. C. Sturtevant (gen. ed.) Washington, D.C.: Smithsonian Institution.
- Wang, J. C. S. 1986. Fishes of the Sacramento–San Joaquin Estuary and adjacent waters, California: A guide to the early life histories. (FS/10-4ATR86-9.) California Department of Water Resources. Sacramento, CA. Prepared for Interagency Ecological Study Program for the Sacramento–San Joaquin Estuary, Sacramento, CA.
- Wang, J. C. S., and R. L. Brown. 1993. Observations of early life stages of Delta smelt, Hypomesus transpacificus, in the Sacramento–San Joaquin Estuary in 1991, with a review of its ecological status in 1988 to 1990. Technical Report 35. November.
- Waters, T.F. 1995. Sediment in streams—sources, biological effects and control. *American Fisheries Society Monograph* 7. Bethesda, MD. 251 pp.
- Welch, L.E. 1977. *Soil survey of Contra Costa County, California*. USDA Soil Conservation Service in cooperation with the University of California Agricultural Experiment Station. Washington, D.C.
- West, G. J. 1991. Archeological survey of temporary barrier across Old River, San Joaquin County, California: South Delta water management program. Prepared by Bureau of Reclamation, Sacramento, CA. On file at Central California Information Center, California State University, Stanislaus (Study CCIC-1730). Turlock, CA.
- ——. 1994. A Class III archeological survey of the South Delta water management program area, San Joaquin and Contra Costa Counties, California. Prepared by Bureau of Reclamation, Sacramento, CA. On file at Central California Information Center, California State University, Stanislaus (Study CCIC-2391). Turlock, CA.
- West, G. J., and B. G. Scott. 1990. A Class II archeological survey of the South Delta water management program area, San Joaquin and Contra Costa Counties, California. Prepared by Bureau of Reclamation, Sacramento, CA. On file at Central California Information Center, California State University, Stanislaus (Study CCIC-1732). Turlock, CA.

- Wilson, G. D. F. 1998. A post-impact monitoring study of benthic fauna in areas dredged for the third parallel runway in Botany Bay. May. Prepared for: The Federal Airports Corporation.
- Windmiller, R., and D. Osanna. 2000. *Cultural resources inventory of the storm drainage master plan supplement No. 1, City of Tracy, San Joaquin County, California*. Prepared by Ric Windmiller, Consulting Archaeologist, Elk Grove, CA. Prepared for Pacific Municipal Consultants, Sacramento, CA. On file at Central California Information Center, California State University, Stanislaus (Study CCIC-3860). Turlock, CA.
- Young, P. S., and J. Cech., Jr. 1996. Environmental tolerances and requirements of splittail. *Transactions of the American Fisheries Society* 125:664–678.
- Zebell, R., and P. Fiedler. 1996. Final report, restoration and recovery of Mason's lilaeopsis: Phase 2. San Francisco State University, Biology Department, San Francisco, CA.
- Zeiner, D. C., W. F. Laudenslayer, and K. E. Mayer. 1988. *California's wildlife: Volume 1: Amphibian and reptiles*. California Department of Fish and Game, Sacramento, CA.
- Zeiner, D. C., W. F. Laudenslayer, K. E. Mayer, and M. White. 1990. *California's wildlife: Volume 2: Birds.* California Department of Fish and Game, Sacramento.
- Zeiner, D. C., W. F. Laudenslayer, K. E. Mayer, and M. White. 1990a. *California's wildlife: volume 3: mammals.* California Department of Fish and Game, Sacramento.

Personal Communications

- Ballard, Julie. American Medical Response. July 21, 2003—personal communication with Karen Whiteside, CH2M HILL.
- Barrera, Susan. Foothill Landfill. July 21, 2003—personal communication with Karen Whiteside, CH2M HILL.
- Bradbury, Mike. Environmental resource coordinator. California Department of Water Resources. July 30, 2003—email.
- Doty, Steve. U.S. Coast Guard, Rio Vista Station. July 24, 2003—phone conversation with Jennifer Ames.
- Guerra, Hector, senior air quality planner, San Joaquin Valley Unified Air Pollution Control District. September 26, 2003—telephone conversation

- regarding health risk assessment procedures for diesel exhaust from construction equipment in the San Joaquin Valley Air Basin.
- Haley, Nancy, U.S. Army Corps of Engineers Sacramento District. July 10, 2001—phone conversation with Harry Spangles, California Department of Water Resources Environmental Monitoring and Compliance Branch.
- Hein, Larry. East Contra Costa Fire Department. July 21, 2003—personal communication with Karen Whiteside, CH2M HILL.
- Kaufman, Debra. Alameda County Waste Management Authority, Alameda County Source Reduction and Recycling Board. July 21, 2003—personal communication with Karen Whiteside, CH2M HILL.
- Lawton, Annette. Stockton Highway Patrol. July 18, 2003—personal communication with Karen Whiteside, CH2M HILL.
- Ohmstead, Captain. Tracy Fire Department. July 18, 2003—personal communication with Karen Whiteside, CH2M HILL.
- Pedlar, Bob. Department of Water Resources, Sacramento, CA. September 17, 2003—phone conversation with Jennifer Ames.
- Rooks, Heidi. Chief, Environmental Assessment Section. California Department of Water Resources. January 2003—packet of miscellaneous unpublished data.
- Smith, Jim. Project leader. U.S. Fish and Wildlife Service, Red Bluff, CA. June 2 and August 8, 1989—telephone conversations.
- Spanglet, Harry. Biologist. Department of Water Resources, Sacramento, CA. June 16, 2003—telephone conversation with Harry Oakes, Jones & Stokes.
- Williamson, Sue. San Joaquin County Agricultural Department. September 2, 2003—telephone conversation with Jennifer Ames, Jones & Stokes.