2013 Sturgeon Fishing Report Card: Preliminary Data Report

Jason DuBois, Mike D. Harris, and Jared Mauldin

California Department of Fish and Wildlife Bay Delta Region 2109 Arch-Airport Road, Suite 100 Stockton, CA 95206

8 May 2014

Summary

The 2013 Sturgeon Fishing Report Card (Card) was issued to anglers for a fee of \$8.13 through the Automated License Data System (ALDS), whereas Cards for the years 2007-2012 were issued free of charge. Approximately 50,990 Cards were issued for 2013. As of 2-May-2014, 10,242 Cards were submitted to the Department (3,792 via the Internet and 6,450 via mail) and 2,257 of those Cards had data on sturgeon catch.

Anglers reported the release of 168 green sturgeon, retention of 2,008 white sturgeon, and release of 4,394 white sturgeon. Anglers reported fork length measurements for 54 green sturgeon (range 8-74 inches, average 32 inches). Of the white sturgeon retained, anglers reported fork length measurements for 1,993¹ (range 40-60 inches, average 50 inches). Of the white sturgeon released, anglers reported a length measurement for 1,442 fish (range 3-117 inches, average 41 inches).

Catch of green sturgeon was greatest in the Sacramento River from Rio Vista to Chipps Island and in Suisun Bay. Catch of white sturgeon was greatest in Suisun Bay and in the Sacramento River from Rio Vista to Chipps Island.

Introduction

This report summarizes data from the 2013 California Sturgeon Fishing Report Card (Card). The Card is part of a suite of sport fishing regulations that are intended to protect California's year-round white sturgeon fishery while increasing protections for the federally-threatened green sturgeon population and adding resiliency to the conservation-dependent white sturgeon population.

The 2013 Card was distributed to any angler for a fee of \$8.13 exclusively through the Automated License Data System (ALDS) and was required of every angler — including minors, anglers fishing only from piers, and anglers fishing on 'free fishing' days — to fish for or retain a sturgeon in California. Because Cards for the years 2007-2012 were issued free of charge, we anticipated issuing fewer Cards than in recent years.

Cards included fields for contact information, retained white sturgeon, and released white sturgeon (Appendix 1). To aid the Department's efforts to reduce illegal commercialization of sturgeon and to enforce the daily and annual bag limits on white sturgeon, the Cards also included detachable single-use serially-numbered Card-specific tags to be placed on white sturgeon retained by anglers.

Information on catch of sturgeon from 2013 Cards is complementary to on-going research and monitoring conducted by the Department (including application of disk-tags to wild fish) and others and will be used in planned articles and technical reports.

Card Distribution and Return

Approximately 50,990 Cards were issued to anglers. Anglers began returning Cards (on-line or via mail) almost immediately after distribution. Cards returned after preparation of this report began were not described here (cutoff date 2-May-2014). Ten thousand two hundred forty-two (10,242) Cards were returned of which 4,963 had no data (effort but no catch), 3,022 indicated no fishing effort (did not fish), and 2,257 had data on sturgeon catch.

Angler Data

The Card included fields for general, personal, and contact information (Appendix 1), but those data are not summarized here.

-

¹ See note 1 in 'Length Data' section

Because ALDS has been completely implemented for two years, it is feasible for the first time to calculate and report the following statistics about submission of Cards across years:

- (1) Thirty-three thousand eight (33,008) anglers had Cards in both 2012 and 2013. Twenty-two thousand six hundred forty-two (22,642) of those 33,008 anglers did not return their 2012 Card and did not return their 2013 Card.
- (2) Two thousand one hundred ninety (2,190) anglers returned their 2012 Card but not their 2013 Card.
- (3) Three thousand eight hundred three (3,803) anglers returned their 2013 Card but not their 2012 Card.
- (4) Four thousand three hundred seventy-three (4,373) anglers returned their 2012 Card and their 2013 Card.

Catch Data

The Card contained three sections for reporting sturgeon catch: (1) Sturgeon Retained, (2) Sturgeon Released (no reward disk present), and (3) Sturgeon Released (reward disk present). These sections included fields to report month, day, location, and reward disk number. The 'Sturgeon Retained' section also contained a field for reporting length and reminded anglers that only white sturgeon 40–60 inches fork length may be retained. The 'Sturgeon Released (no reward disk present)' section also contained check boxes for species identification that some anglers used to report fish length.

Recaptures — Twenty-six (26) anglers each caught one disk-tagged white sturgeon or unidentified sturgeon, one angler caught two disk-tagged white sturgeon, and one angler caught three disk-tagged white sturgeon (Table 1). No disk-tagged green sturgeon were reported.

Table 1. Angler-reported tag recaptures from 2013 Card with corresponding CDFW tagging data; table sorted by date tagged

	Angler-reported Tag I	CDFV	Data						
Date (2013)	Location	Species	Retained	Fork Length (inches)	Tag Number	Date Tagged	Species	Fork Length (inches)	Days at large
7-Dec	Sacramento River: Knights Landing to Rio Vista	Unknown	No	NA	FF370	28-Oct-98	White	46	5,519
27-Apr	Sacramento River: Hwy 32 bridge to Colusa	White	Yes	59	ST11836	11-Oct-02	White	54	3,851
15-Jun	Carquinez Strait	Unknown	No	NA	ST11989	8-Aug-06	White	31	2,503
19-Feb	Sacramento River: Knights Landing to Rio Vista	White	Yes	57	ST11998	14-Aug-06	White	39	2,381
5-Oct	San Francisco Bay: North of HWY 80	White	Yes	51	HH1001	15-Aug-06	White	44	2,608
10-May	Sacramento River: Rio Vista to Chipps Island	Unknown	No	NA	ST12153	21-Sep-06	White	43	2,423
25-Jan	Suisun Bay	White	Yes	52	ST12540	18-Sep-07	White	45	1,956
2-Feb	San Pablo Bay	White	Yes	60	HH1577	17-Oct-07	White	52	1,935
10-Feb	Suisun Bay	White	Yes	50	ST12681	18-Sep-08	White	37	1,606
2-Feb	San Pablo Bay	Unknown	No	NA	FF1289	27-Aug-09	White	41	1,255
6-Apr	Montezuma Slough	White	Yes	50	ST12294	1-Sep-09	White	41	1,313
7-Apr	Napa River	White	Yes	50	FF1740	8-Sep-09	White	40	1,307
17-Mar	Sacramento River: Knights Landing to Rio Vista	Unknown	No	NA	FF1793	6-Oct-09	White	50	1,258
18-Jan	Sacramento River: Rio Vista to Chipps Island	White	Yes	59	HH1791	6-Oct-09	White	49	1,200
4-Feb	Sacramento River: Rio Vista to Chipps Island	White	Yes	44	FF1906	21-Sep-10	White	36	867
19-Apr	Suisun Bay	White	Yes	44	FF2014	16-Aug-11		41	612
2-Jan	Sacramento River: Rio Vista to Chipps Island	White	Yes	55	FF2026	25-Aug-11		42	496
17-Mar	Napa River	White	Yes	54	ST13056	12-Sep-11	White	53	552
13-Aug	Sacramento River: Rio Vista to Chipps Island	Unknown	No	NA	ST13156	27-Sep-11	White	41	686
30-Jan	Grizzly Bay	White	Yes	51	HH2073	27-Sep-11	White	52	491
9-Nov	Sacramento River: Rio Vista to Chipps Island	White	Yes	41	HH2183	9-Aug-12	White	38	457
7-Mar	Carquinez Strait	Unknown	No	NA	HH2187	15-Aug-12	White	53	204
30-Dec	Suisun Bay	White	Yes	40	FF2203	29-Aug-12		37	488
10-Feb	Sacramento River: Rio Vista to Chipps Island	White	Yes	50	HH2209	12-Sep-12		52	151
16-Nov	Sacramento River: Rio Vista to Chipps Island	White	Yes	51	FF1943	9-Sep-13	White	49	68
30-Mar	Suisun Bay	White	Yes	45	001		-	-	-
16-Feb	Suisun Bay	Unknown	No	NA	1926	-	-	-	-
31-Dec	Sacramento River: Knights Landing to Rio Vista	Unknown	No	NA	00224	-	-	-	-
30-Dec	Sacramento River: Knights Landing to Rio Vista	Unknown	No	NA	1937	-	-	-	-
8-Sep	Montezuma Slough	White	Yes	56	1860	-	-	-	-
6-Apr	Montezuma Slough	White	Yes	52	2042	-	-	-	-

^{- =} Cannot determine with partial tag number supplied

NA = not available

Catch — Anglers reported releasing 168 green sturgeon, releasing 4,394 white sturgeon, and keeping 2,008 white sturgeon (Table 2). Twenty-three (23) sturgeon were not identified to species.

Table 2. White sturgeon and green sturgeon catch reported on 2013 Cards

		White Sturgeon	Green Sturgeon	Unidentified Sturgeon	Overall Total
	Measured	1,993	NA	0	1,993
Retained	Not Measured	15	NA	0	15
	Total	2,008	NA	0	2,008
	Measured	1,442	54	1	1,497
Released	Not Measured	2,952	114	22	3,088
	Total	4,394	168	23	4,585
	Overall Total	6,402	168	23	6,593

One thousand four hundred ninety-four (1,494) anglers reported retaining white sturgeon (Table 3; average of 1.3 sturgeon). Ninety-five (95) anglers retained the limit of three white sturgeon.

One thousand two hundred sixty-four (1,264) anglers reported releasing white sturgeon (Table 3). Of these anglers, 98 each released 10-50 fish, and one released 84 fish.

One hundred twenty (120) anglers reported releasing green sturgeon (Table 3; average of 1.4 sturgeon). Of these anglers, 21 each released 2-5 fish, and one angler reported releasing seven fish.

Table 3. Summary statistics for per-angler catch from 2013 Cards with catch data

	Number of Anglers	Number of Sturgeon	Maximum Number of Sturgeon per Angler	Average Number of Sturgeon per Angler
Retained White Sturgeon	1,494	2,008	3	1.3
Released White Sturgeon	1,264	4,394	84	3.5
Green Sturgeon	120	168	7	1.4
Unidentified Sturgeon	16	23	3	1.4

Of the 2,219 anglers who caught white sturgeon, 252^2 anglers retained and released white sturgeon on the same day. Of those 252 anglers, one released 13 on the same day. Because the length of sturgeon released was not a required field on the Card, the number of white sturgeon voluntarily conserved could not be calculated.

Seventy-one (71) percent of anglers who reported catching white sturgeon (N = 1,574), caught 1-2 fish each (Figure 1).

Page 5 of 14

² Seven individual anglers retained and released white sturgeon on three separate days, 33 individual anglers retained and released white sturgeon on two separate days, and 212 individual anglers retained and released white sturgeon on one day.

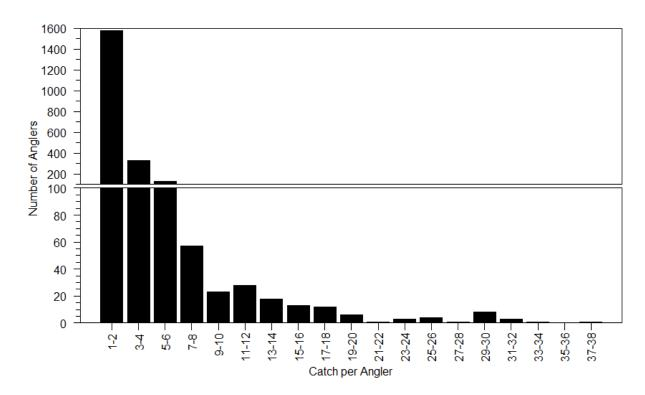


Figure 1. Frequency distribution of white sturgeon catch per angler as reported on 2013 Cards; not shown are 1 angler's catch of 51 fish, 1 angler's catch of 53 fish, and 1 angler's catch of 84 fish; y-axis break at 100 for ease of display

Lengths — Green sturgeon length ranged 8-74 inches and averaged 32 inches (Figure 2). Retained white sturgeon length ranged 40-60 inches (see Note 1 below) and averaged 50 inches (Figure 3). Released white sturgeon length³ ranged 3-117 inches and averaged 41 inches (Figure 4).

Lengths of most retained white sturgeon were towards the upper end of the slot limit (40-60 inches fork length; Figure 3). Of the released white sturgeon for which a length measurement was reported, 296 were within the slot limit (Figure 4), the majority was below the slot limit (N = 904), and 242 were above the slot limit.

Note 1: For 15 retained white sturgeon, length was not recorded, illegible, or reported as greater than 60 inches.

Page 6 of 14

³ Length of released fish is not a required field, but many anglers volunteered the information.

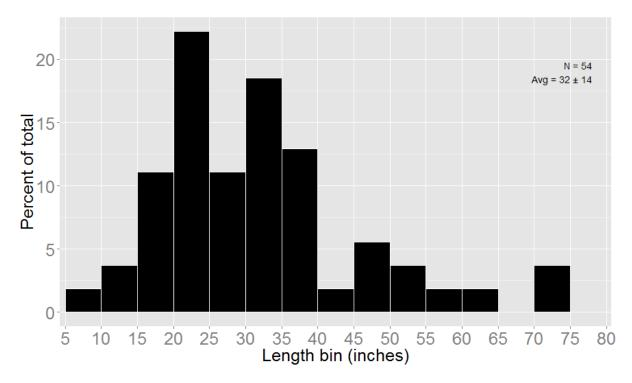


Figure 2. Length frequency distribution of green sturgeon released as reported on 2013 Cards

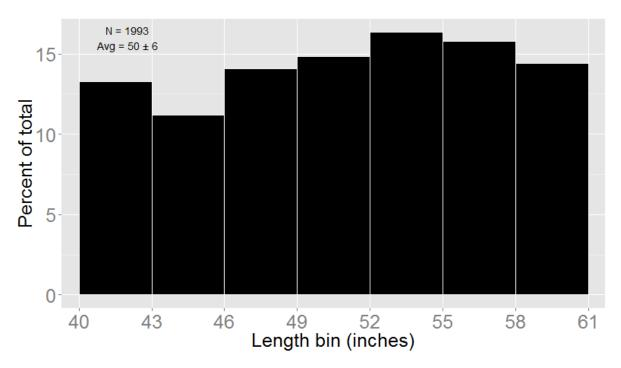


Figure 3. Length frequency distribution of white sturgeon retained as reported on 2013 Cards

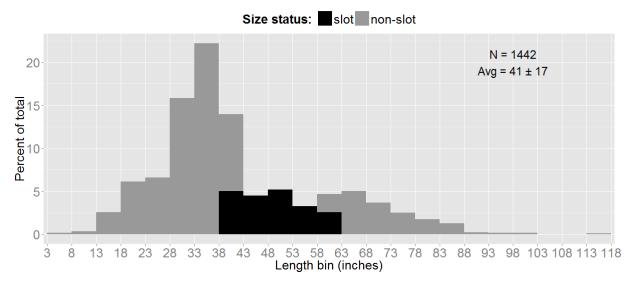


Figure 4. Length frequency distribution of white sturgeon released as reported on 2013 Cards (dark bars denote slot limit of 40–60 inches FL). Because these data are not collected randomly or systematically (e.g., many slot-sized fish are not released), this is not the population's actual distribution and is likely biased towards relatively small fish.

Seasonality — Catch per month ranged from approximately 10-18% of the total sturgeon catch (N = 6,593) for each of the following months: January; February; March; April; November; and December (Table 4). For all other months, catch was $\leq 7.6\%$ of total.

Table 4. Green sturgeon and white sturgeon catch per month for 2013

Month	White Sturgeon	Green Sturgeon	Unknown Sturgeon	Catch Total	Percent of Total
Not given	5	0	0	5	0.08%
January	651	3	8	662	10.0%
February	957	3	13	973	14.8%
March	1,141	4	21	1,166	17.7%
April	707	3	21	731	11.1%
May	306	3	7	316	4.8%
June	210	1	5	216	3.3%
July	98	0	1	99	1.5%
August	83	1	6	90	1.4%
September	113	0	3	116	1.8%
October	478	1	24	503	7.6%
November	807	0	30	837	12.7%
December	846	4	29	879	13.3%
Totals	6,402	23	168	6,593	

Locations — Sturgeon were caught in 24 of the 28 locations listed on the Card (Figure 5; see note below). For the present purposes, locations where 1-50 sturgeon were collected were grouped as 'All Other Locations' (N = 15). Location codes were either not specified or were illegible (grouped as 'Unknown') for

19 retained white sturgeon, 18 released white sturgeon, two green sturgeon, and one unidentified sturgeon.

Note: For 40 entries (by 21 anglers), Location was not reported. Of the 21 anglers not recording location, only five reported fishing in another location (three reported Carquinez Strait, one reported Suisun Bay, and one reported Grizzly Bay and Montezuma Slough.

Catch of green sturgeon was greatest in Suisun Bay and in the Sacramento River from Rio Vista to Chipps Island (Table 5). Catch of white sturgeon was greatest in Suisun Bay and in the Sacramento River from Rio Vista to Chipps Island (Tables 6 and 7).

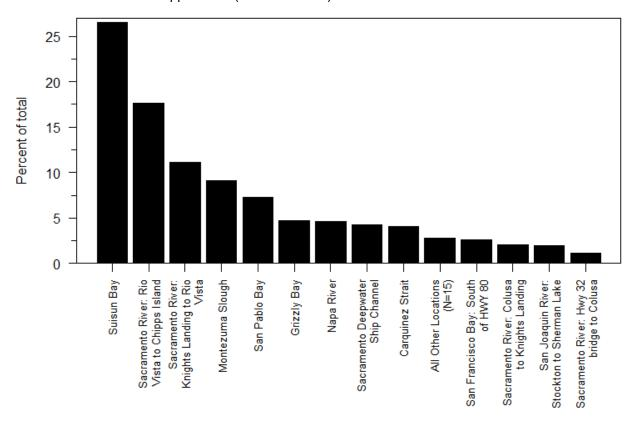


Figure 5. Percent of total catch of all sturgeon by location as reported on 2013 Cards

Table 5. Green sturgeon catch and length statistics by location and season as provided on 2013 Cards. The five locations where total catch was highest were ranked. Seasons were defined as follows: Winter=December-February, Spring= March-May, Summer=June-August, Fall=September-November.

Location Code	Location Name	Rank of Catch	Number of Anglers	No Date of Capture	Winter Catch	Spring Catch	Summer Catch	Fall Catch	Total Catch	Number Measured	Minimum Length (inches)	Maximum Length (inches)	Average Length (inches)
	Unknown		2	0	0	1	0	1	2	0	NA	NA	NA
01A	Sacramento River: Upstream of Red Bluff		-	-	-	-		-	-	-	-	-	-
01B	Sacramento River: Red Bluff to Hwy 32 bridge		-	-	-	-	-	-	-	-	-	-	-
01C	Sacramento River: Hwy 32 bridge to Colusa		3	0	0	4	0	0	4	0	NA	NA	NA
2	Sacramento River: Colusa to Knights Landing		3	0	1	2	2 0	0	3	0	NA	NA	NA
3	Sacramento River: Knights Landing to Rio Vista	3	12	0	7	5	0	7	19	12	14	74	32.7
4	Sacramento River: Rio Vista to Chipps Island	1	28	0	10	4	5	25	44	18	12	57	31.2
5	Feather River		-	-	-	-		-	-	-	-	-	-
6	American River		1	0	0	0	0	1	1	0	NA	NA	NA
7	Sacramento Deepwater Ship Channel		8	0	1	2	! 1	4	8	1	46	46	46.0
8	Yolo Bypass		-	-	-	-	-	-	-	-	-	-	-
9	Montezuma Slough		6	0	1	4	0	2	7	3	24	28	25.3
10	Napa River		1	0	0	3	0	0	3	0	NA	NA	NA
11	Petaluma River		1	0	1	0	0	0	1	1	60	60	60.0
12	San Joaquin River: Upstream of HWY 140 bridge		1	0	0	0	0	1	1	0	-	-	-
13	San Joaquin River: HWY 140 bridge to Stockton		-	-	-	-		-	-	-	-	-	-
14	San Joaquin River: Stockton to Sherman Lake		3	0	0	1	1	1	3	2	22	50	36.0
15	Old River		-	-	-	-		-	-	-	-	-	-
16	San Pablo Bay	4	10	0	11	2	2 0	2	15	5	19	36	28.6
17	Carquinez Strait	5	9	0	9	1	2	1	13	1	30	30	30.0
18	Suisun Bay	2	31	0	8	17	2	11	38	11	8	48	29.5
19	Grizzly Bay		6	0	1	3	1	1	6	0	NA	NA	NA
20	San Francisco Bay: North of HWY 80		-	-	-	-	-	-	-	-	-	-	-
21	San Francisco Bay: South of HWY 80		-	-	-	-	-	-	-	-	-	-	-
22	Pacific Ocean: North of Golden Gate Bridge		-	-	-	-	-	-	-	-	-	-	-
23	Pacific Ocean: Golden Gate Bridge to Point Sur		-	-	-	-	-	-	-	-	-	-	-
24	Pacific Ocean: Point Sur to San Diego		-	-	-	-	-	-	-	-	-	-	-
25	Any reservoir or lake		-	-	-	-	-	-	-	-	-	-	-
26	Klamath River		-	-	-	-	-	-	-	-	-	-	-

^{* = 1} angler fished and caught a green sturgeon at 3 different locations, 3 anglers fished and caught a green sturgeon at 2 different locations, and 116 anglers fished and caught green sturgeon at 1 location

Table 6. Retained white sturgeon catch and length statistics by location and season as provided on 2013 Cards. The five locations where total catch was highest were ranked. Seasons were defined as follows: Winter=December-February, Spring= March-May, Summer=June-August, Fall=September-November.

Location Code	Location Name	Rank of Catch	Number of Anglers	No Date of Capture	Winter Catch	Spring Catch	Summer Catch	Fall Catch	Total Catch	Number Measured	Minimum Length (inches)	Maximum Length (inches)	Average Length (inches)
	Unknown		15	0	4	8	1	6	19	18	40	59	50.5
01A	Sacramento River: Upstream of Red Bluff		10	0	0	8	0	2	10	10	43	59	51.2
01B	Sacramento River: Red Bluff to Hwy 32 bridge		2	0	0	3	0	0	3	3	49	57	52.0
01C	Sacramento River: Hwy 32 bridge to Colusa		23	0	4	28	0	0	32	32	45	59	52.3
2	Sacramento River: Colusa to Knights Landing		64	0	26	56	0	0	82	82	43	60	53.6
3	Sacramento River: Knights Landing to Rio Vista	2	277	0	118	191	3	42	354	353	40	60	51.7
4	Sacramento River: Rio Vista to Chipps Island	3	280	0	108	87	10	147	352	349	40	60	49.8
5	Feather River		4	0	3	1	0	0	4	4	42	58	47.5
6	American River		-	-	-	-	-	-	-	-	-	-	-
7	Sacramento Deepwater Ship Channel	5	78	0	33	38	0	28	99	99	40	60	50.0
8	Yolo Bypass		9	0	2	4	0	3	9	9	43	58	51.3
9	Montezuma Slough	4	122	0	39	67	18	22	146	146	40	60	50.0
10	Napa River		59	0	16	42	8	4	70	70	40	60	50.7
11	Petaluma River		6	0	2	3	0	1	6	5	44	53	48.4
12	San Joaquin River: Upstream of HWY 140 bridge		3	0	3	0	0	1	4	4	40	59	45.5
13	San Joaquin River: HWY 140 bridge to Stockton		4	0	2	1	0	1	4	4	40	49	45.0
14	San Joaquin River: Stockton to Sherman Lake		42	0	19	17	1	13	50	50	40	60	48.8
15	Old River		3	0	1	0	0	3	4	3	40	53	44.7
16	San Pablo Bay		67	0	39	37	2	6	84	83	41	60	50.1
17	Carquinez Strait		46	0	17	23	13	3	56	52	40	60	48.7
18	Suisun Bay	1	343	1	133	138	46	126	444	441	40	60	49.7
19	Grizzly Bay		58	0	24	23	7	14	68	68	40	60	50.4
20	San Francisco Bay: North of HWY 80		6	0	6	0	0	1	7	7	40	56	49.1
21	San Francisco Bay: South of HWY 80		73	0	82	7	0	10	99	99	41	60	51.9
22	Pacific Ocean: North of Golden Gate Bridge		-	-	-	-	-	-	-	-	-	-	-
23	Pacific Ocean: Golden Gate Bridge to Point Sur		-	-	-	-	-	-	-	-	-	-	-
24	Pacific Ocean: Point Sur to San Diego		-	-	-	-	-	-	-	-	-	-	-
25	Any reservoir or lake		2	0	0	0	2	0	2	2	58	58	58.0
26	Klamath River		-	-	-	-	-	-	-	-	-	-	-

^{* = 3} anglers caught and retained a white sturgeon at 3 different locations, 96 anglers caught and retained a white sturgeon at 2 different locations, and

^{1,395} anglers caught and retained white sturgeon at 1 location

Table 7. Released white sturgeon catch and length statistics by location and season as provided on 2013 Cards. The five locations where total catch was highest were ranked. Seasons were defined as follows: Winter=December-February, Spring= March-May, Summer=June-August, Fall=September-November

Location Code	Location Name	Rank of Catch	Number of Anglers	No Date of Capture	Winter Catch	Spring Catch	Summer Catch	Fall Catch	Total Catch	Number Measured	Minimum Length (inches)	Maximum Length (inches)	Average Length (inches)
	Unknown		7	3	4	0	0	11	18	5	31	87	57.2
01A	Sacramento River: Upstream of Red Bluff		2	0	1	4	0	1	6	0	NA	NA	NA
01B	Sacramento River: Red Bluff to Hwy 32 bridge		-	-	-	-	-	-	-	-	-	-	-
01C	Sacramento River: Hwy 32 bridge to Colusa		12	0	9	29	0	0	38	11	36	88	65.9
2	Sacramento River: Colusa to Knights Landing		31	1	13	37	0	1	52	17	31	85	60.6
3	Sacramento River: Knights Landing to Rio Vista	5	166	0	137	153	0	62	352	85	15	84	42.6
4	Sacramento River: Rio Vista to Chipps Island	2	257	0	263	126	43	326	758	240	15	89	37.9
5	Feather River		-	-	-	-	-	-	-	-	-	-	-
6	American River		-	-	-	-	-	-	-	-	-	-	-
7	Sacramento Deepwater Ship Channel		73	0	68	57	2	50	177	37	17	74	39.3
8	Yolo Bypass		5	0	13	7	0	11	31	28	30	70	50.0
9	Montezuma Slough	3	131	0	122	227	45	54	448	223	12	117	46.2
10	Napa River		96	0	71	130	11	21	233	85	15	98	41.1
11	Petaluma River		12	0	5	10	1	2	18	11	24	80	48.0
12	San Joaquin River: Upstream of HWY 140 bridge		5	0	5	3	0	2	10	3	22	35	28.0
13	San Joaquin River: HWY 140 bridge to Stockton		4	0	1	2	0	3	6	1	32	32	32.0
14	San Joaquin River: Stockton to Sherman Lake		33	0	39	17	5	21	82	31	12	84	39.4
15	Old River		5	0	1	0	0	4	5	3	32	36	33.7
16	San Pablo Bay	4	111	0	254	75	11	34	374	82	22	85	45.8
17	Carquinez Strait		87	0	85	76	19	21	201	48	15	77	36.8
18	Suisun Bay	1	348	0	557	309	128	271	1265	422	3	89	37.0
19	Grizzly Bay		96	0	68	98	12	60	238	72	21	96	42.2
20	San Francisco Bay: North of HWY 80		3	0	8	0	0	3	11	3	24	70	43.3
21	San Francisco Bay: South of HWY 80		45	0	49	12	1	7	69	34	29	73	50.7
22	Pacific Ocean: North of Golden Gate Bridge		-	-	-	-	-	-	-	-	-	-	-
23	Pacific Ocean: Golden Gate Bridge to Point Sur		-	-	-	-	-	-	-	-	-	-	-
24	Pacific Ocean: Point Sur to San Diego		-	-	-	-	-	-	-	-	-	-	-
25	Any reservoir or lake		2	0	0	0	2	0	2	1	63	63	63.0
26	Klamath River		-	-	-	-	-	-	-	-	-	-	-

^{* = 1} angler caught and released a white sturgeon at 8 different locations, 2 anglers caught and released a white sturgeon at 5 different locations, 9 anglers caught and released white sturgeon at 4 different locations, 27 anglers caught and released white sturgeon at 3 different locations,

¹⁷¹ anglers caught and released white sturgeon at 2 different locations, and 1,054 anglers caught and released white sturgeon at 1 location

Discussion

Information from 2013 Cards includes the following highlights:

- (1) About 45% of the anglers who fished for sturgeon were not successful and successful anglers retained on average less than half the annual bag limit of three white sturgeon.
- (2) We received 2013 Cards (or data) from approximately 20% of sturgeon anglers, which is approximately double the rate from 2012 Card holders. The increase is likely attributable mostly to issuance of roughly half as many 2013 Cards as 2012 Cards, which was in turn likely attributable to charging a fee for issuance of Cards rather than issuing Cards free as had been the case since 2007. Although the return rates were very different, the number of 2013 Cards with catch data (2,257) was similar to the number of 2012 Cards with catch data (2,041).
- (3) Fourteen white sturgeon and one green sturgeon were reported caught from Location 12 (San Joaquin River, upstream of Highway 140 Bridge). Because occurrence of sturgeon in this reach of the San Joaquin River is rare, we will attempt to contact each of those anglers in an effort to verify the catches.
- (4) Recapture data (25 identified disk-tagged fish reported) will augment mark-recapture data used by the Department's sturgeon population study, and thus are important for the precision and/or accuracy of estimated abundance, harvest rate, and survival rate.
- (5) The length frequency distributions of white sturgeon particularly the strong mode in released fish, but also the left limb of the kept-fish distribution appears to show that the relatively-strong 2006 cohort has begun what should be a several-year recruitment to the slot limit. The left limb of the kept-fish distribution shows a small mode that is most obvious when contrasted with the 2007-2012 time series (see DFW 2014).
- (6) The length frequency distribution of white sturgeon smaller than 40 inches suggests that annual production of white sturgeon was very low during the period 2007-2012. Low levels of white sturgeon production during those years was also suggested from indices of young-of-the-year white sturgeon abundance (DFW 2013) and was expected from the positive relationship between white sturgeon production and Delta outflow (Fish 2010).

Literature Cited and Relevant References

DFW. 2013. https://nrm.dfg.ca.gov/FileHandler.ashx?DocumentId=69133

DFW. 2014. Length Frequencies of Harvested White Sturgeon From Card Data https://nrm.dfg.ca.gov/FileHandler.ashx?DocumentId=79483

Fish M. A. 2010. A white sturgeon year-class index for the San Francisco Estuary and its relation to delta outflow. Interagency Ecological Program for the San Francisco Estuary Newsletter 23(2): 80-84. https://nrm.dfg.ca.gov/FileHandler.ashx?DocumentId=26542

Gingras, M. and J. DuBois. 2013. Monitoring Progress Toward a CVPIA Recovery Objective: Estimating White Sturgeon Abundance by Age. Interagency Ecological Program for the San Francisco Estuary Newsletter 26(4): 6-9.

https://nrm.dfg.ca.gov/FileHandler.ashx?DocumentId=74161

For more, click on additional bibliography.

Acknowledgements

Special thanks to Gary Webb, Ken Flowers, Dave Hull, Ramiro Soto, Alma Griffen, Jeanne Loud, and Koun Hak for sorting returned Cards and/or for entering data. Very special thanks to all anglers who returned Cards and provided valuable information on Card format/function.

Appendix 1. Scan of mock ALDS California Sturgeon Fishing Report Card (color = blue-ish grey); note: 2013 Card was similar with the following exceptions: (1) Fee = \$8.13 and (2) 30 rows for 'Sturgeon Released – No Reward Disk Present'

TOWS TO Other geom recice	THE INCINATA DISK I TOSCIN
13 STATE OF CALIFORNIA	STURGEON FISHING REPORT CARD
DEPARTMENT OF FISH AND GAME. INSTRUCTIONS FOR STURGEON FISHING ANGLERS. Title 14, Section 1.74, 5.79 and 27.92, of the California Coc. Regulations require that this card be in your possession will shirt for sturgeon in California waters and that you recore your each and tag each surgeon taken in accordance with these instructions. Use a bail point pan with indelible ink to make a new entry for sech sturgeon released or released.	D-0004009582-8
If you retain a sturgeon, immediately record the following information below under the heading STURGEON RETAIN 1. Record the month, day, location code, and the fork length (inches) of the sturgeon. Nata: Fork length is the straight lie distance from the lip of the head to the center of the tail strains. If the straight lie distance from the lip of the head to the center of the tail strains. If the strains are strained to a sturgeon and the considered used and therefore invalid. 3. Record the month, day, location code, and the fork length of the sturgeon retained on the tag located at the both of the strained to a sturgeon and the sturgeon. To a fifty the tag it did not strained to the sturgeon that the strained to the stag of the start length strained the stag of the location specified on the tag and attact to the fish. 4. If the sturgeon has a DFG-affixed reward disk, writte the reward disk number in the space provided. 5. Once a sturgeon has been retained, you must stop fishin sturgeon for the day. Once three sturgeon have been retained you must stop fishin sturgeon for the day on the stag of the calendar year. If you release a sturgeon with no reward disk present, immediately record the information below under the heading information below under the heading immediately record the information below under the heading information b	JOHN DOE
STURGEON RELEASED - NO REWARD DISK PRESENT, reward disk is present record the information below, including the reward disk number, under the heading STURGEON RELEASED - REWARD DISK PRESENT. 1. Record the month, day and location code. 2. Indicate the species of sturgeon released by marking an "	# a total length may be retained.) ### CODE LENGTH Present) ### Present Presen
the WHITE or GREEN column. 3. If the sturgeon has a DFG-diffixed reward disk, write the reward disk number in the space provided. EXAMPLE You catch two white sturgeon while fishing the Sacramento River (Rio Vista to Chipps Island) on Docember 7th. The only our retained was 52° fork length. The one you released had DFG-diffixed reward disk number of HH1001. You would complete one tag and attach it to the sturgeon you retained would record information on the Card as Sillows:	a Both Day Cocanon Cobe White Green
STURGEON RETAINED (Only white sturgeon may be retained)	
MONTH DAY CODE LENGTH REWARD DISK #[1] 12 7 4 52" REWARD DISK #[1]	· · · · · · · · · · · · · · · · · · ·
STURGEON RELEASED - REWARD DISK PRESENT	
MONTH DAY LOCATION REWARD DISK NUMBER	
HARVEST REPORT SUBNISSION: Title 14, Section 1.74 of	
the California Code of Regulations, requires you to report in- data online or return this card to DFC by January 31, 2014 (whether you fished for sturgeon or not) (whether you fished for sturgeon or not) ONLINE: wow.dig ca.goy/ticensing/harvestreporting Online reporting is available Jan 1, 2014 to Jan 31, 2014 Lecaneaer reporting online must write the confirmation numb on their card, retain the card until April 30, 2014 and submit to DFG only if requested. BY MALL: dwc-California DFG Fisheries Branch Sturgeon Fishing Report Card P.O. Box 144209 Sacramento, CA 94244-2090	ar ar
Code Location 0.1A. Sacramento River: Upstream of Red Buff 0.1B. Sacramento River: Red Buff to Huy 20 bridge 0.1C. Sacramento River: Huy 20. bridge to Colusa 0.2. Sacramento River: Colusa to Nrights Landing 10. Sacramento River: Knights 10. S	CHECK HERE IF YOU DID NOT FISH FOR STURGEON REFER TO THE SPORT FISHING REQUILATIONS FOR SIZE LIMITS ONLY ONE STURGEON FISHING REPORT CARD MAY BE ISSUED PER LICENSE YEAR CARD CAN NOT BE TRANSFERRED TO ANOTHER PERSON.
Landing to Rio Vista 44. Sacramento River: Rio Vista to Chipps Island 45. Feather River 40. Sah Francisco Bay: North 40. Francisco Bay: South 41. San Francisco Bay: South 41. San Francisco Bay: South	12 STR # D-0004009582-8 - Tag003
06. American River 07. Sacramento Deepwater Ship Channel 08. Yolc Bypass 09. Montezurma Slough 22. Pacific Ocean: North of Golden Gate Bridge 23. Pacific Ocean: Golden Gate Bridge to Point Sur 24. Pacific Ocean: Point Sur	O MONTH DAY LOCATION CODE LENGTH
10. Napa River San Diego 11. Petaluma River 25. Any reservoir or lake	12 STR # D-0004009582-8 - Tag002 JOHN DOE . (1019629503)
12. San Joaquin River: 26. Klamath River Upstream of HWY 140 bridge	O MONTH DAY LOCATION CODE LENGTH
White Sturgeon - 38-48 midateral plates	12 STR # D-0004009582-8 - Tag001 JOHN DOE , (1019629503)
- barbles closer to tip of snout than to mouth	O MONTH DAY LOCATION CODE LENGTH
Green Sturgeon - 23-30 midiatoral plates - barbles closer to month than to tip of snout	End of Document D-0004009582-8

CUT ALONG LINE TO SEPARATE FROM REPORT CARD