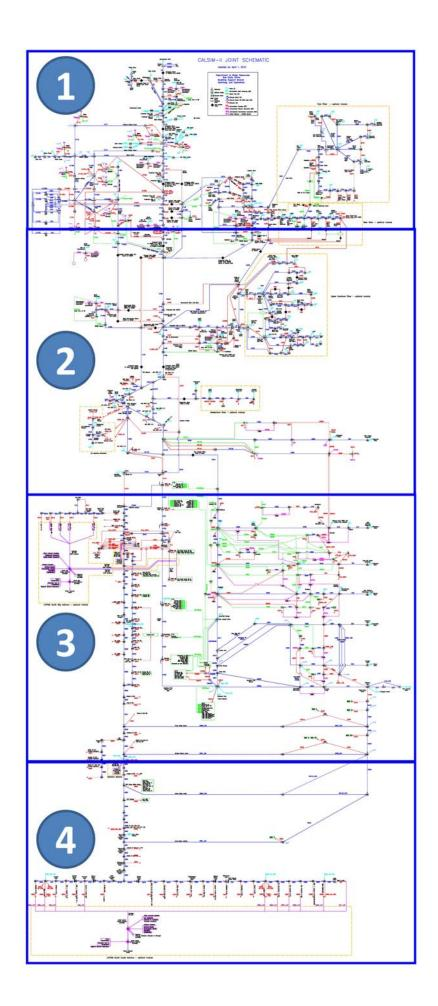
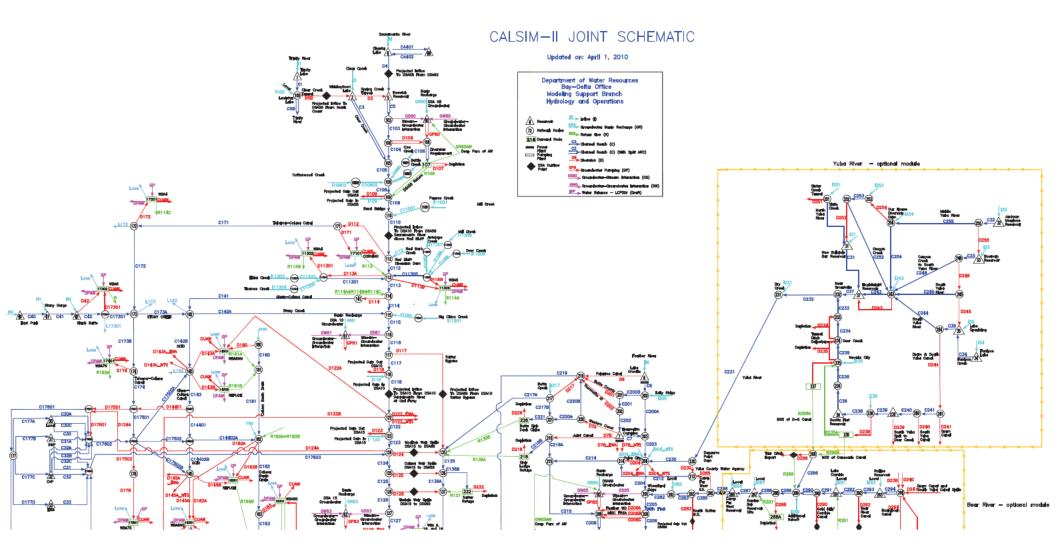
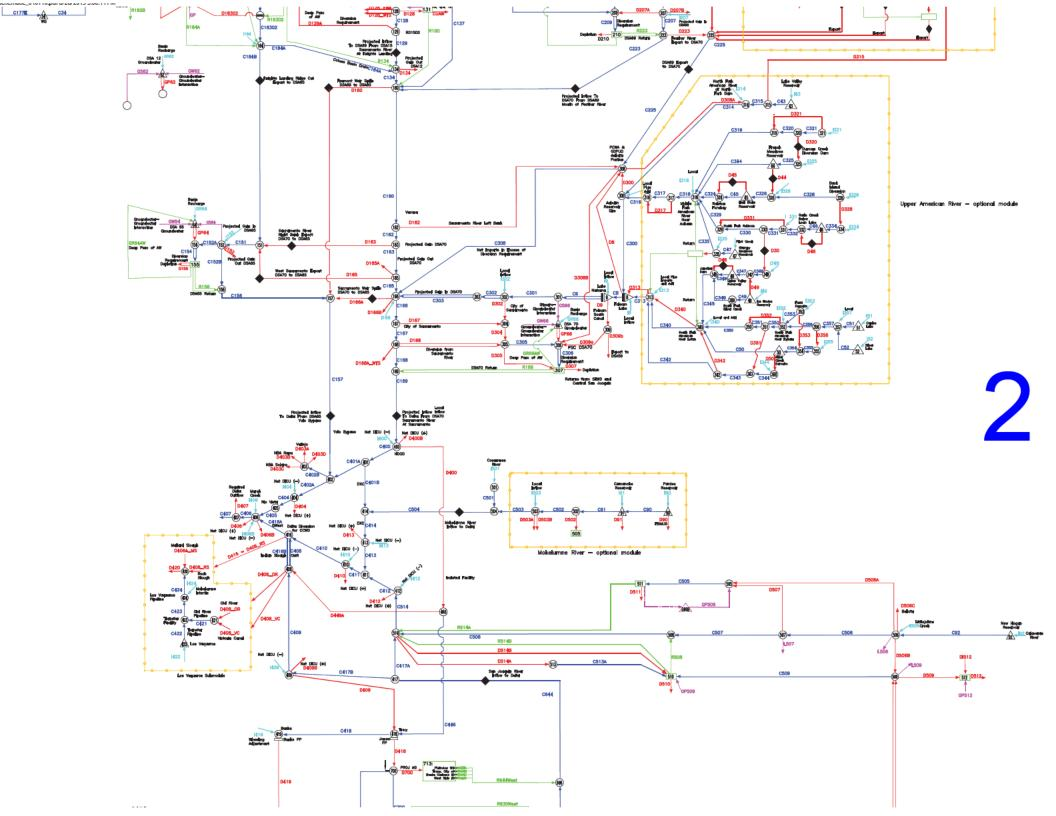
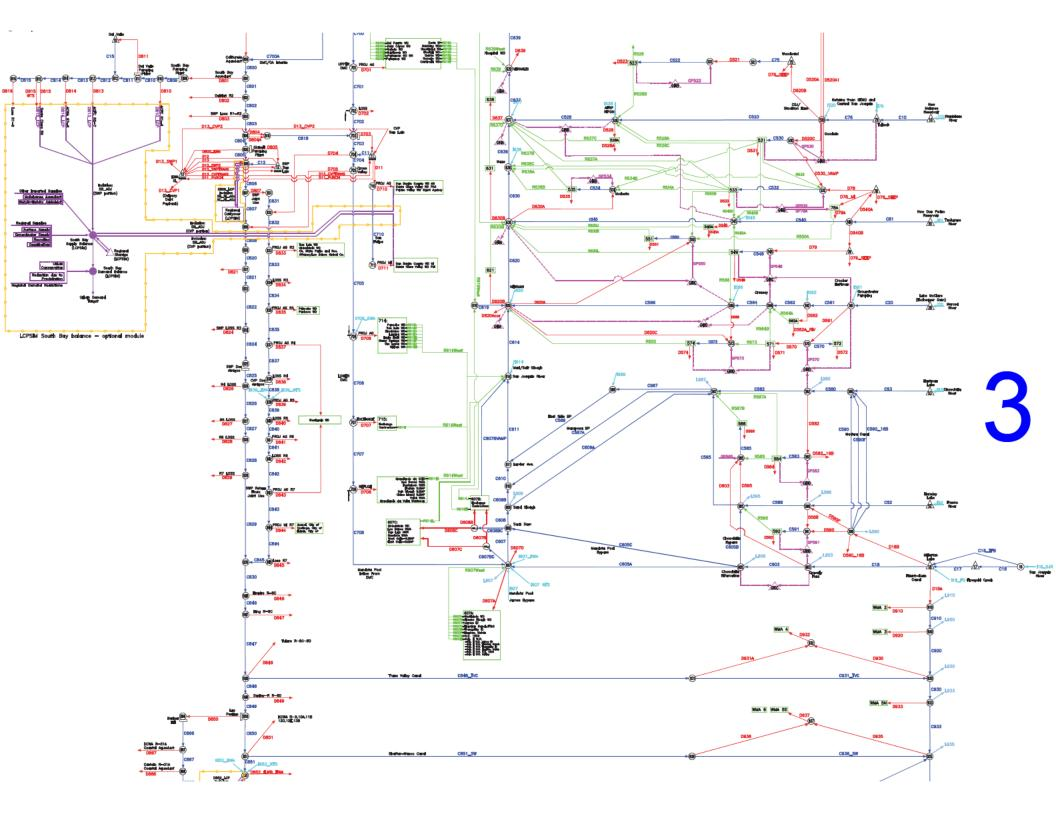
Attachment 6

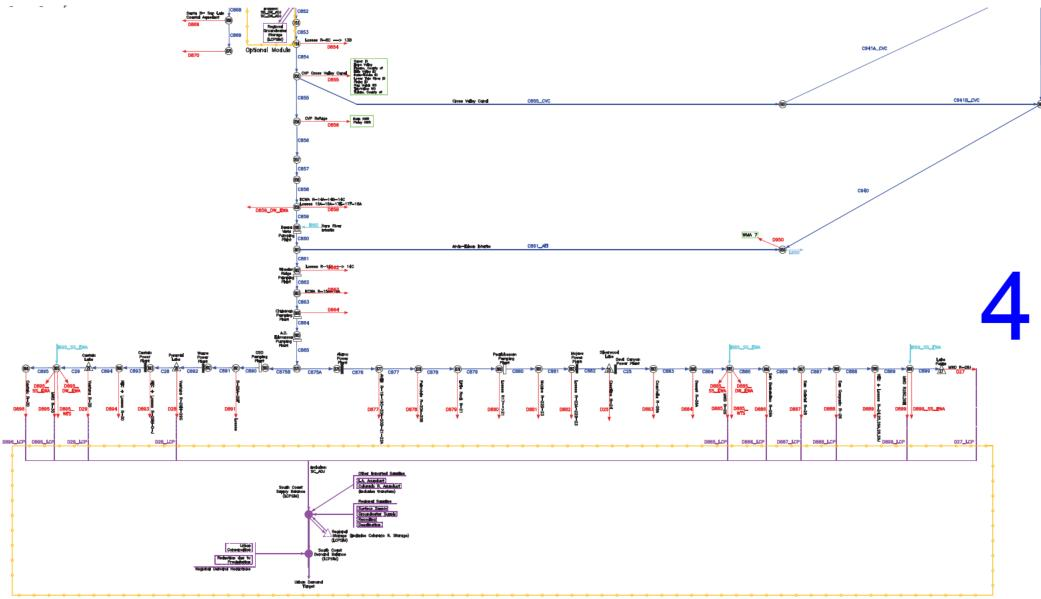
CALSIM II and DSM2 Schematics used for Bay-Delta Conservation Plan Modeling



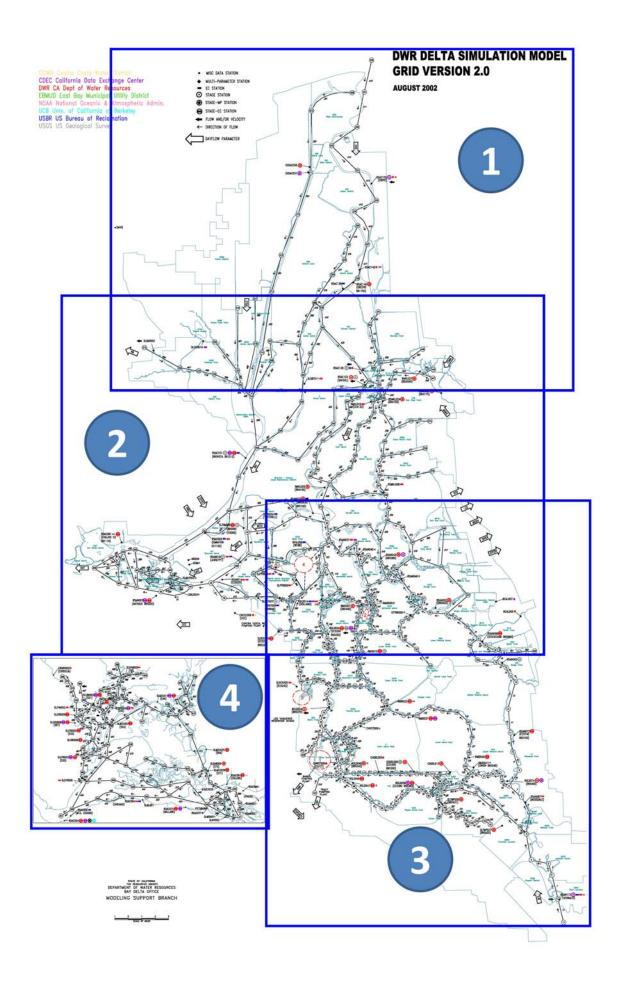


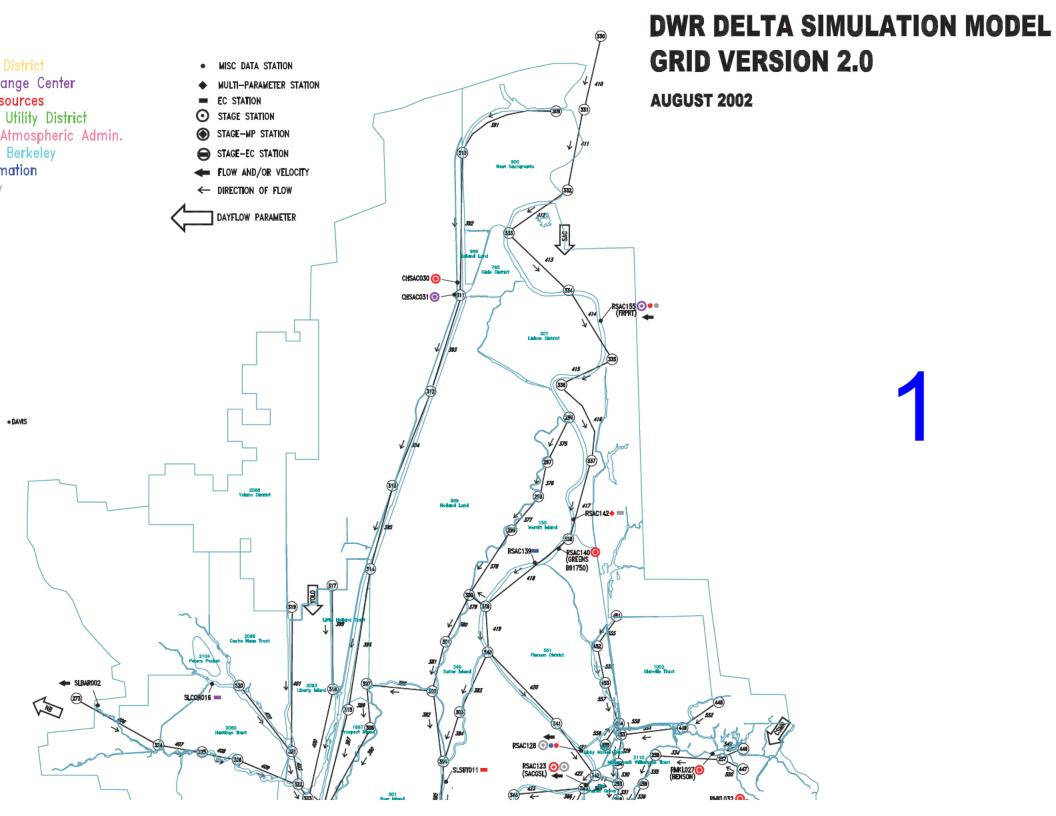


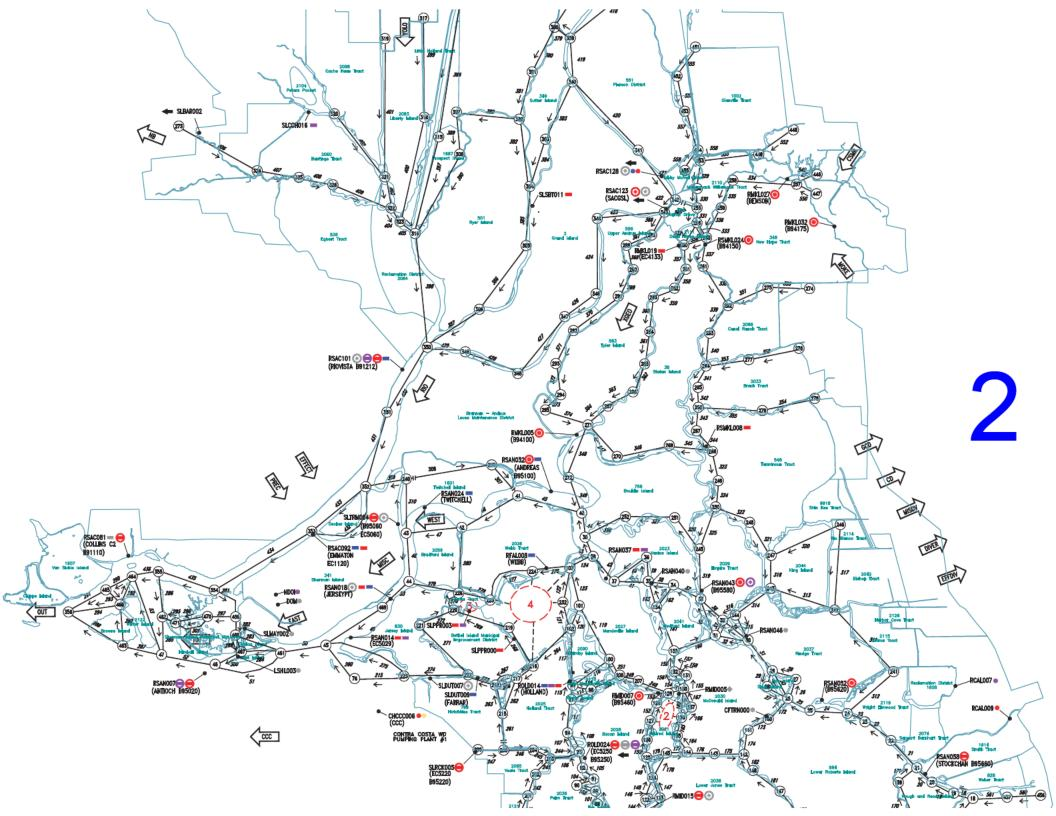


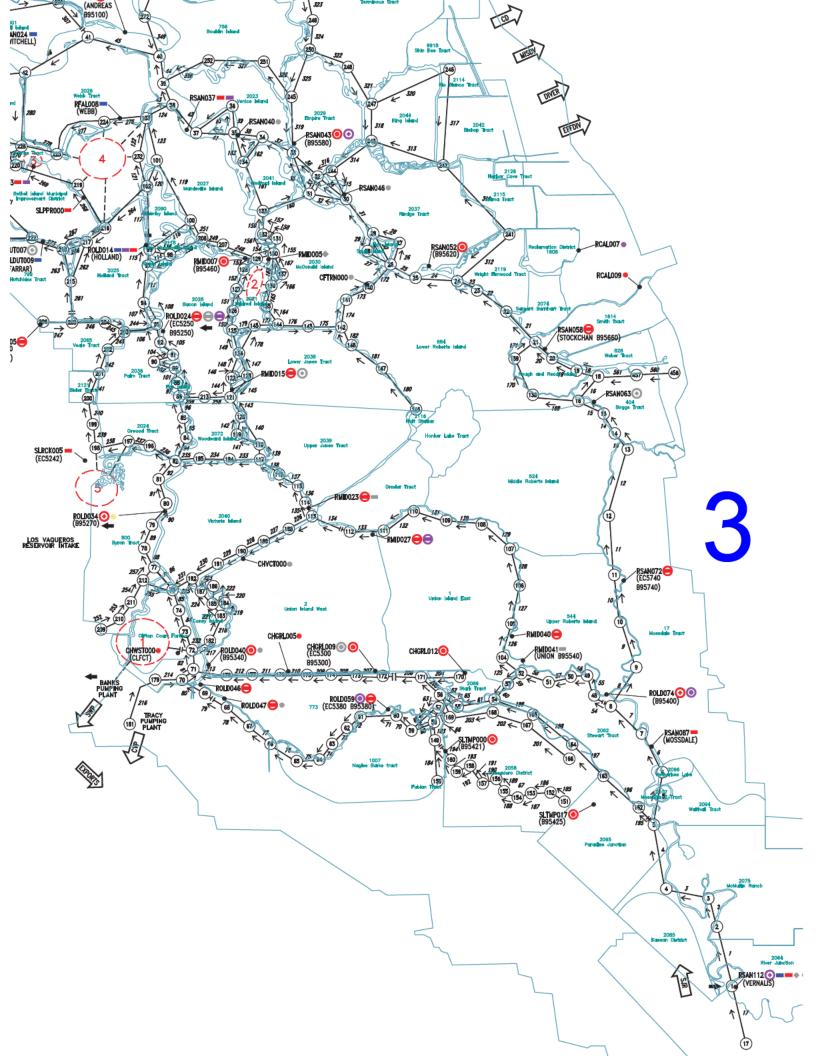


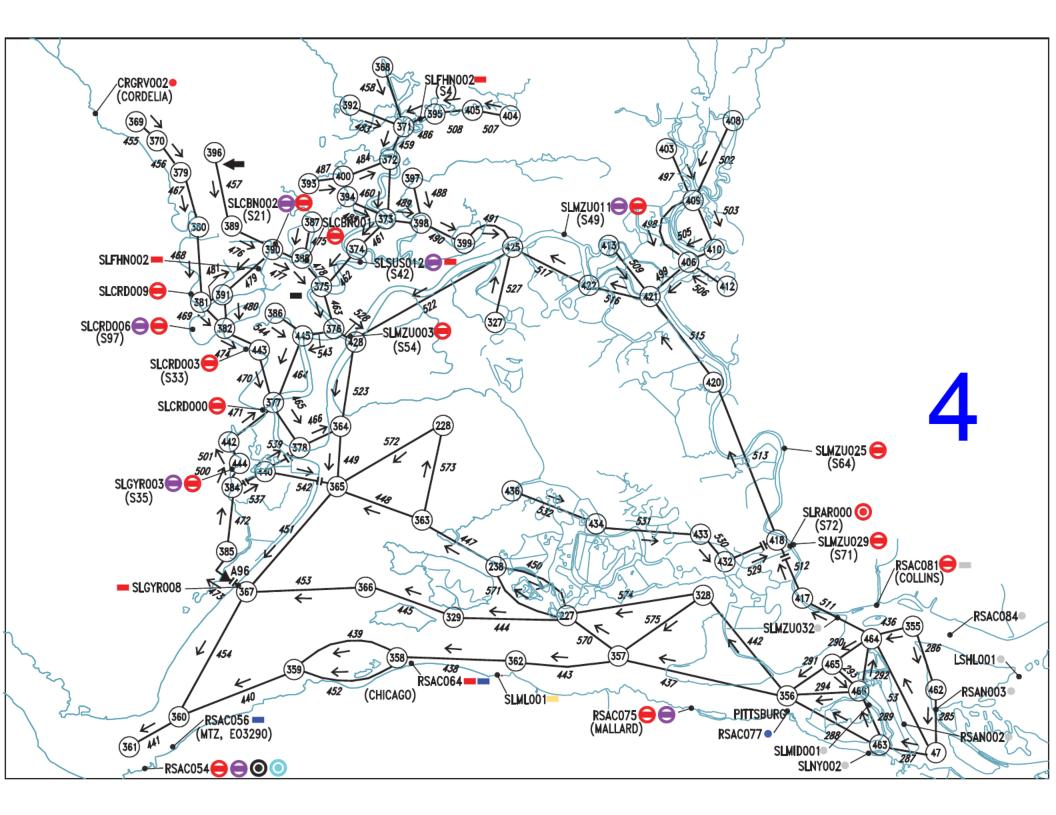
LCPSIM South Coast balance - optional module



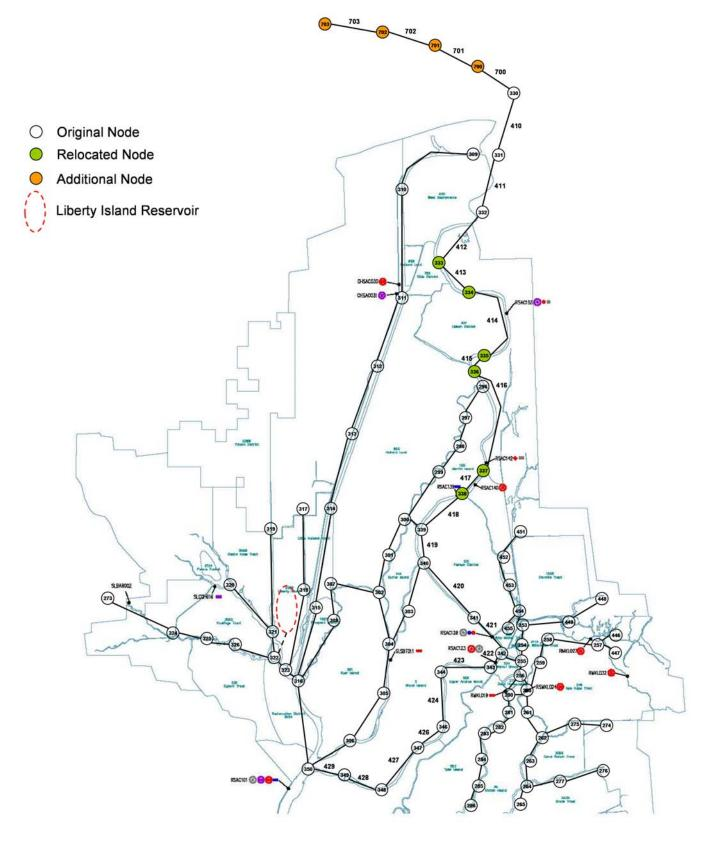


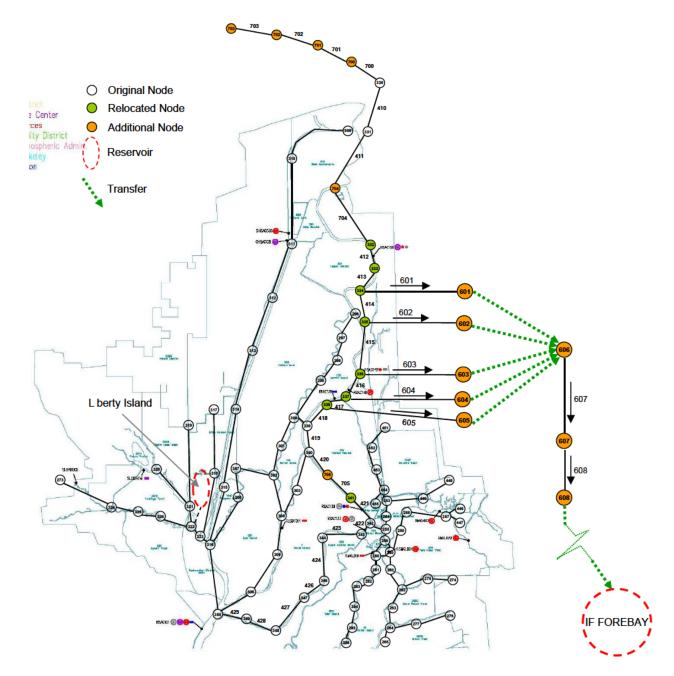




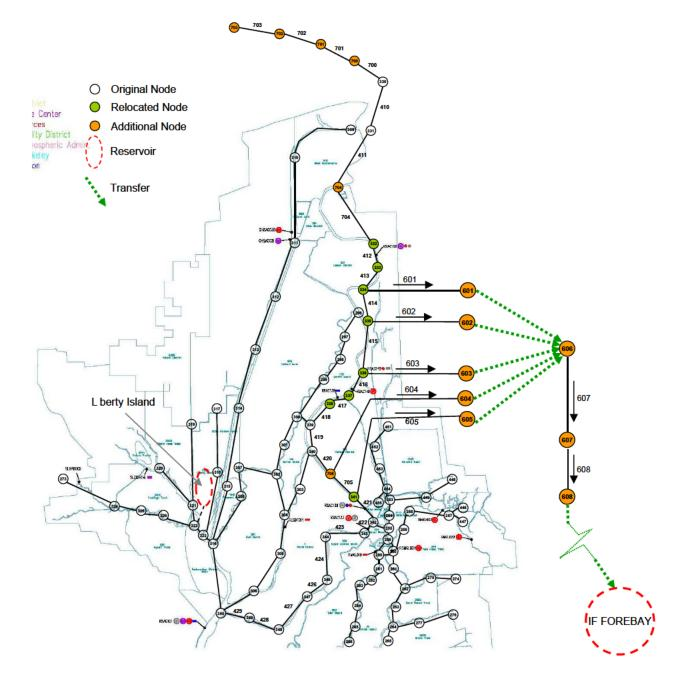


2009 BDCP Calibration Grid

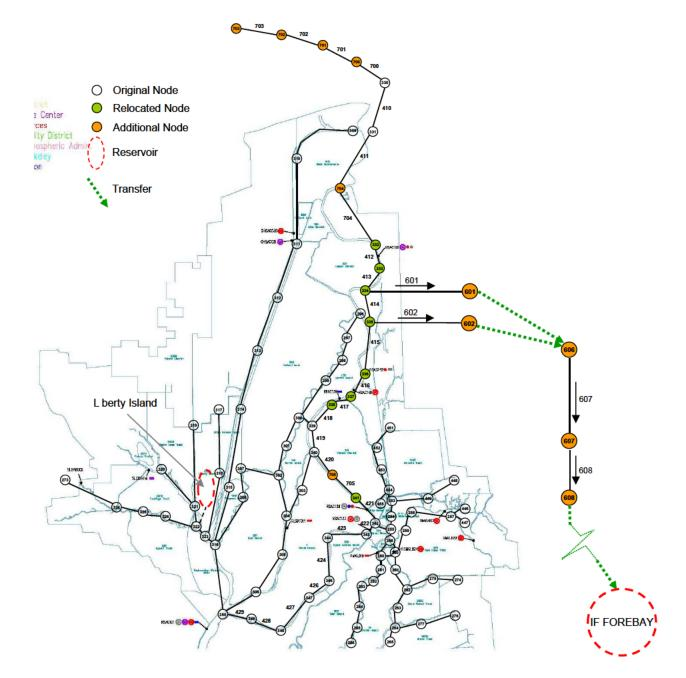


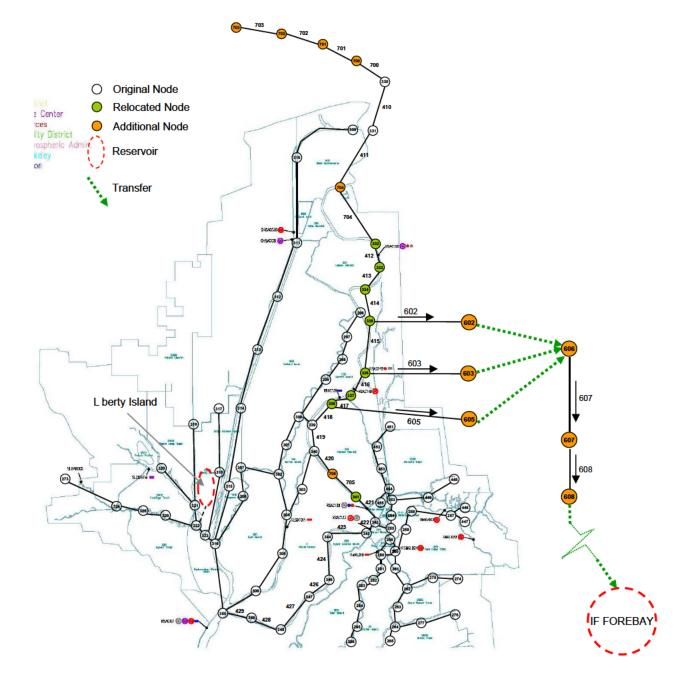


DSM2 Grid Modifications for North Delta Intakes in Alternatives 2A, 2B and 2C



DSM2 Grid Modifications for North Delta Intakes in Alternatives 3





DSM2 Grid Modifications for North Delta Intakes in Alternative 5

